Andrew Haydon Pa

Bayshore Park


nameni



Site Context & Comparison to I+C site TOWER STUDIES

417















From Pimisi Station's Lower Concourse



Booth @ the Water Plaza



View from the East end of the Esplanade



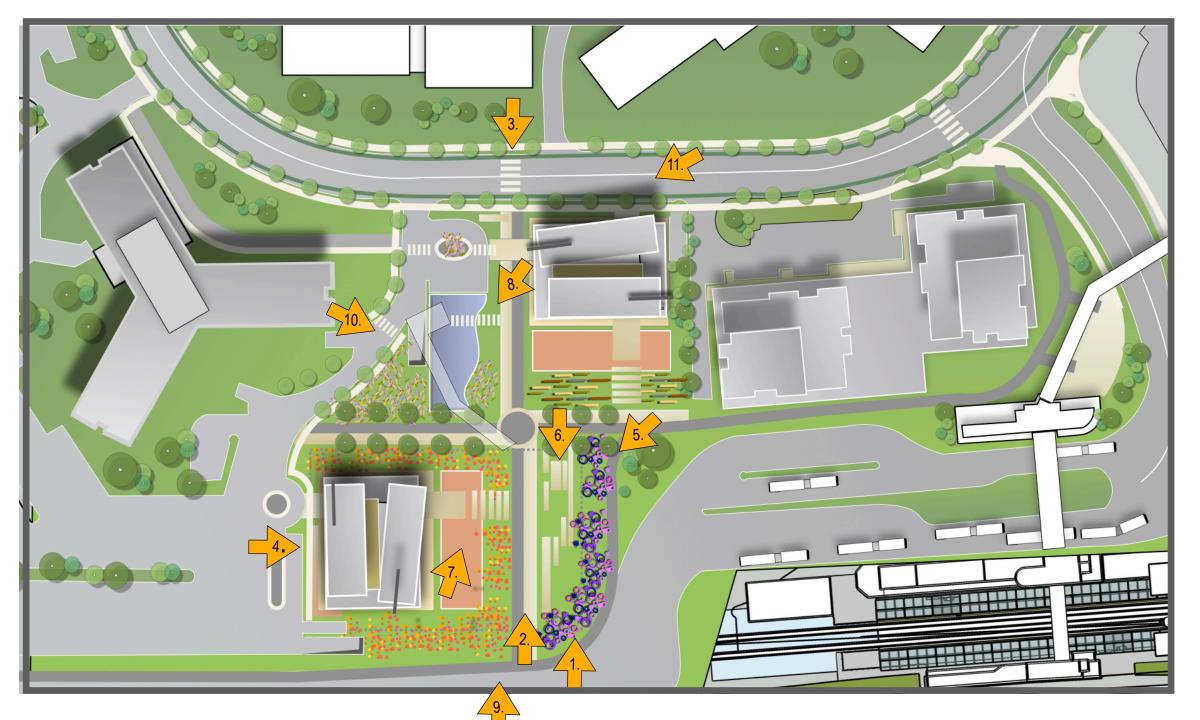
Esplanade view to the West



From the Booth Street Bridge

(1.)

9.



8.



Esplanade @ the Central Pedestrian Portal



From Across the Aqueduct







From the Corner of Booth & Albert



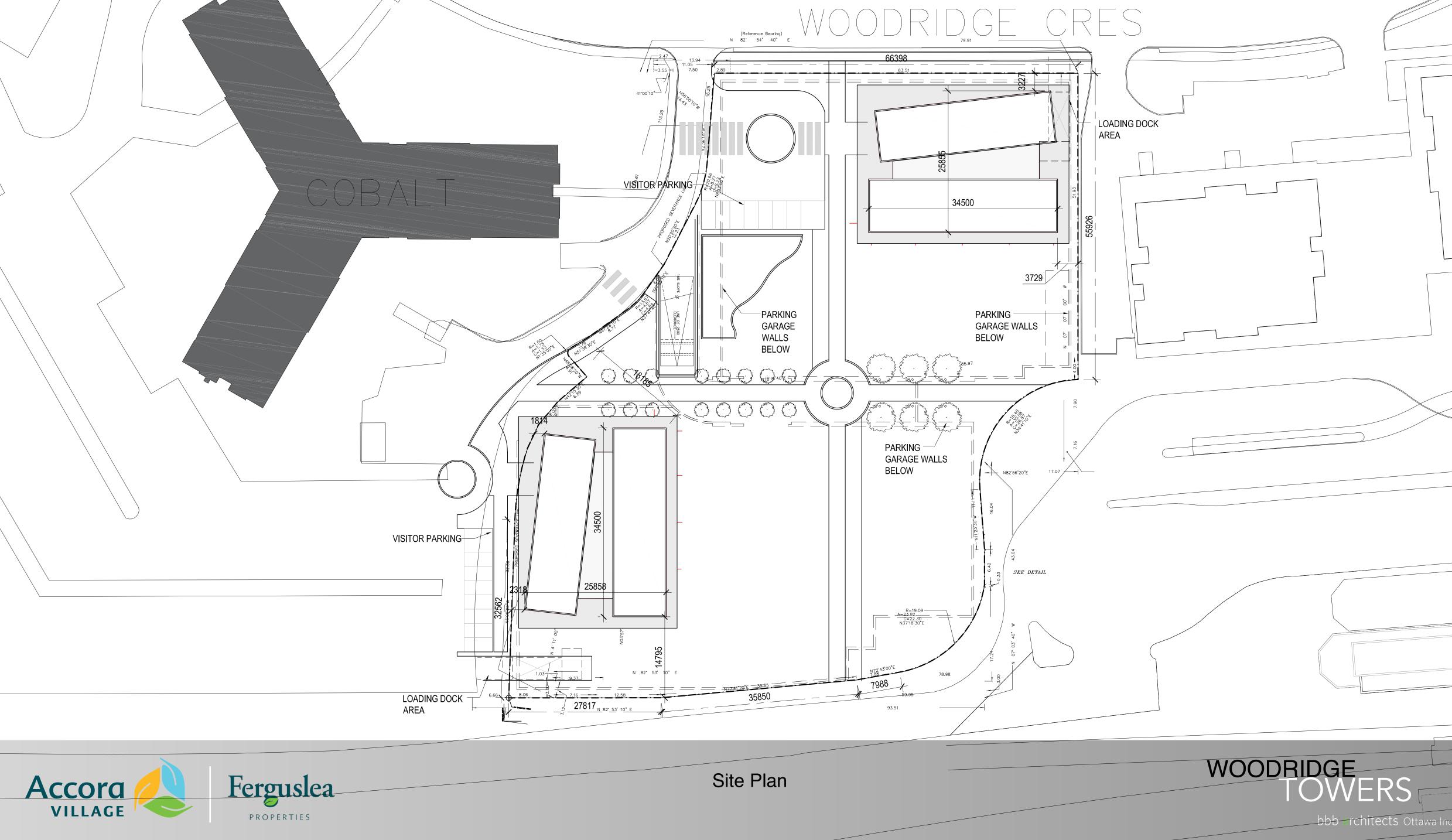
Booth to the Esplanade & Pedestrian Transit Bridge

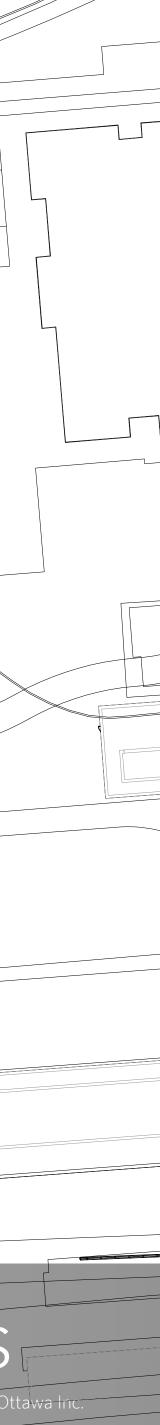
Public Realm & Massing Studies

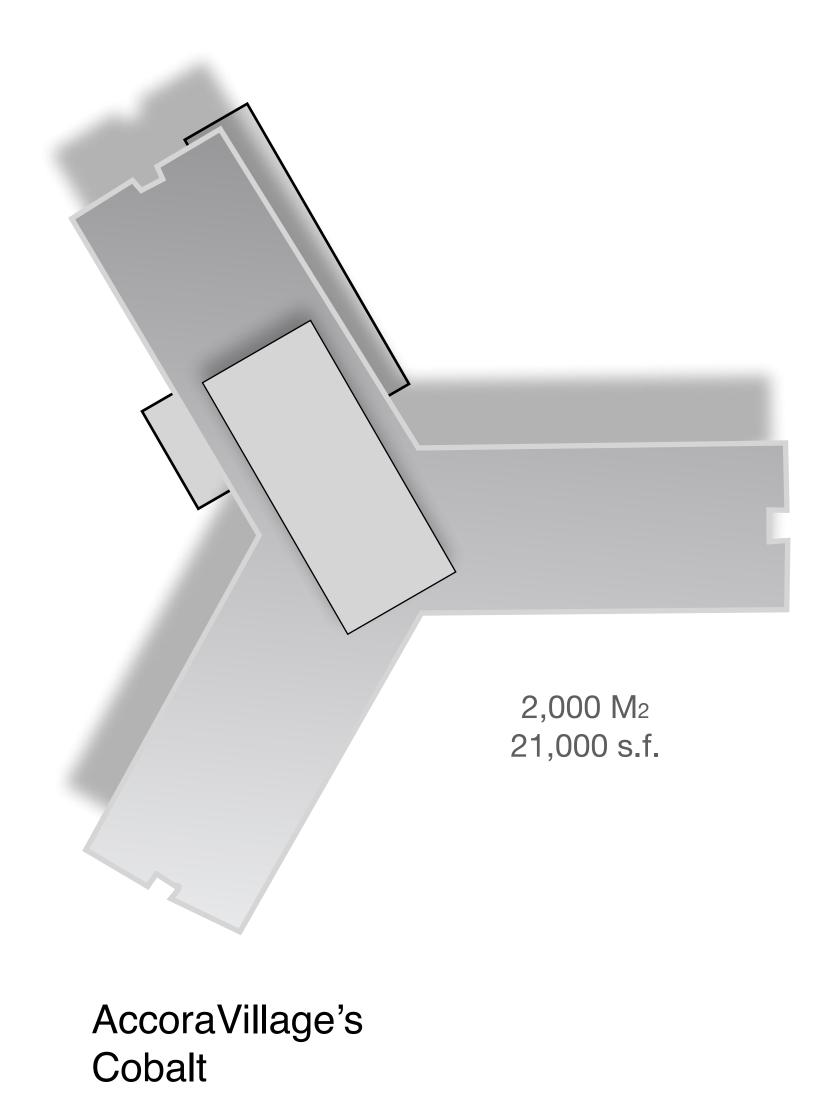
WOODRIDGE TOWERS

7.













Foot Print Comparison to I+C & Cobalt

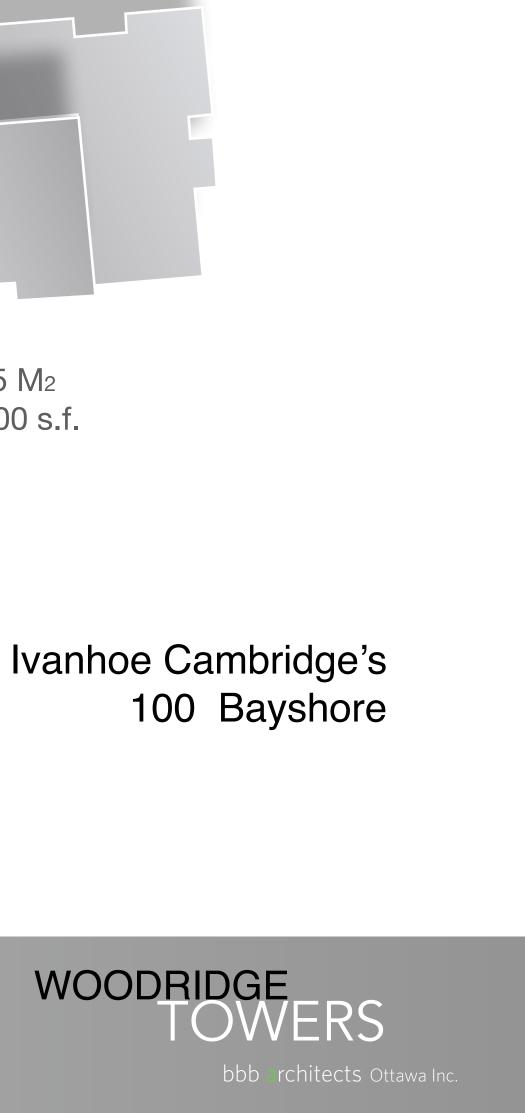




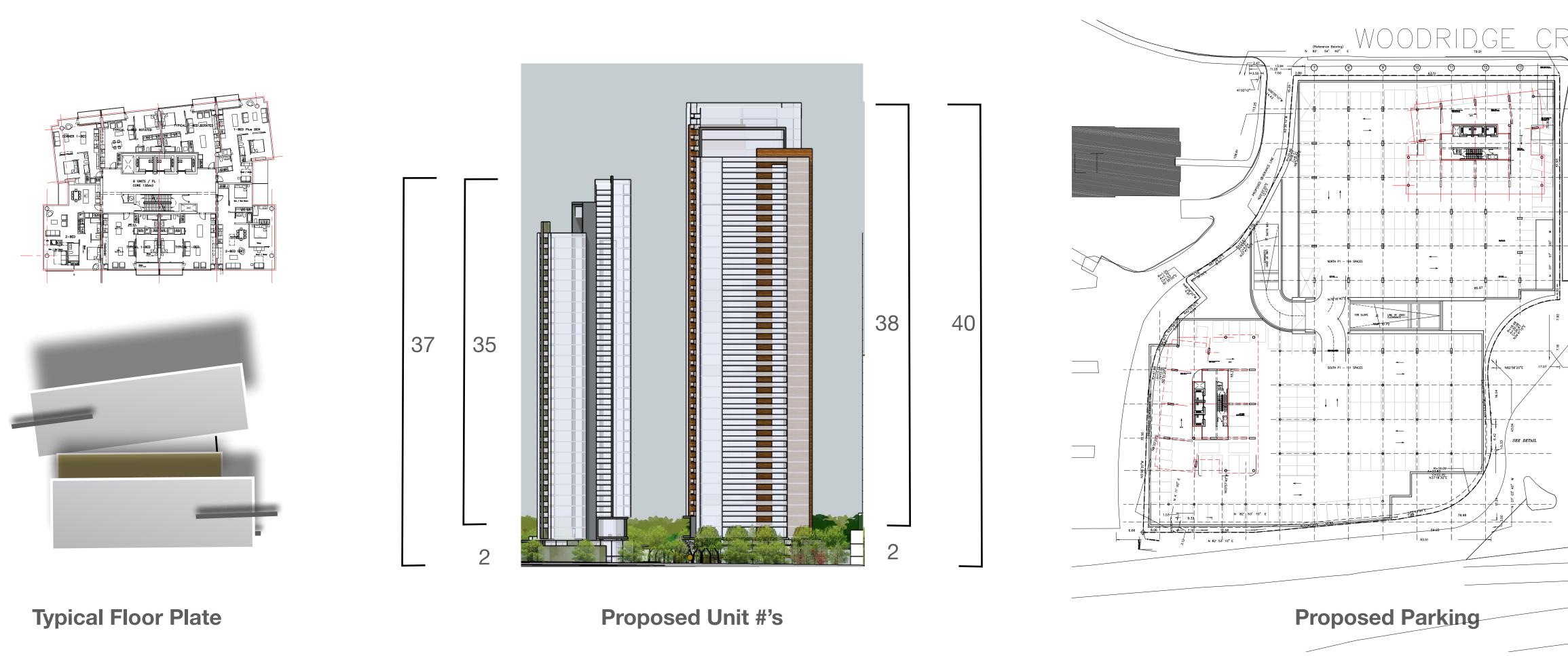
789 M₂ 8,500 s.f.

975 M₂ 10,500 s.f.

Proposed WOODRIDGE Towers



Two Tower Option



approx-789 M₂ / 8,500 s.f.

 $35 \text{ floors} \times 8 \text{ units} = 280 \text{ units}$

 $35 \text{ floors} \times 7 \text{ units} = 245 \text{ units}$

*Range 584 units / 511 units

Dependent on the mix of one, two or three bedroom units



38 floors \times 8 units = 304 units 38 floors \times 7 units = 266 units

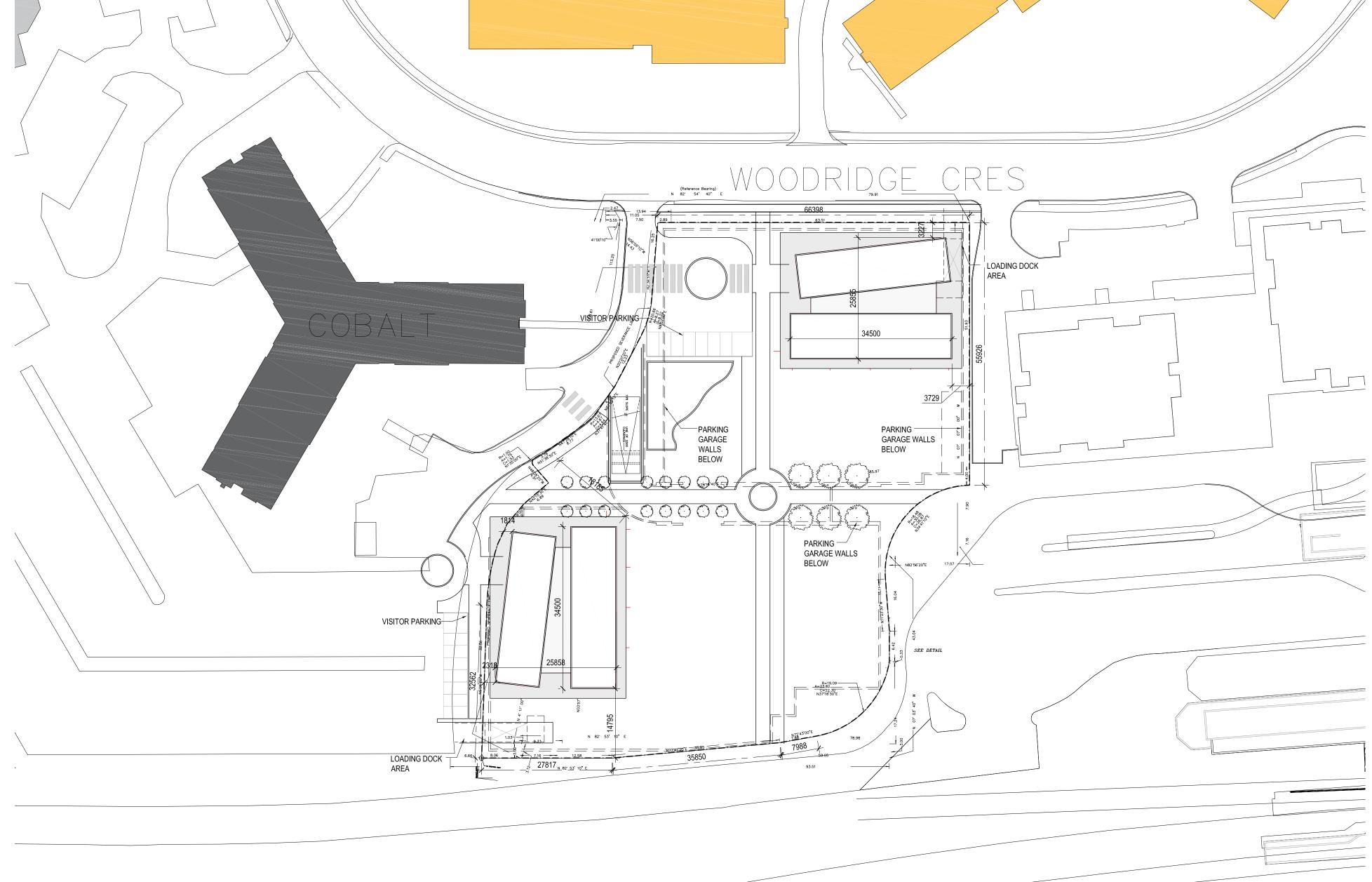
Preliminary Statistics

Building Height / Unit Count / Parking Capability

Two Linked / two level below grade garages 4 levels = 448 parking spots +/-

> Parking Ratio between: .78 per unit and .88 per unit

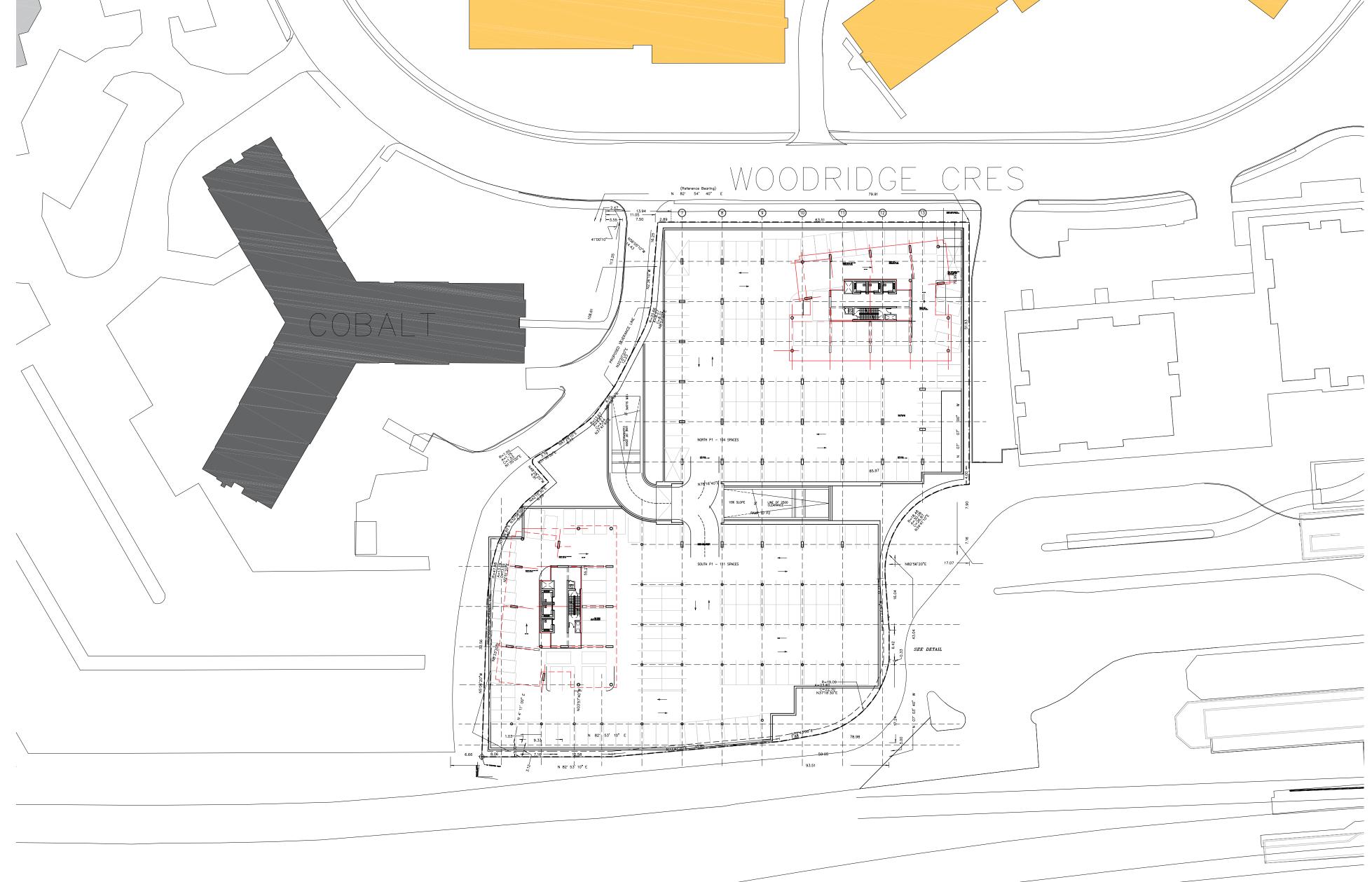








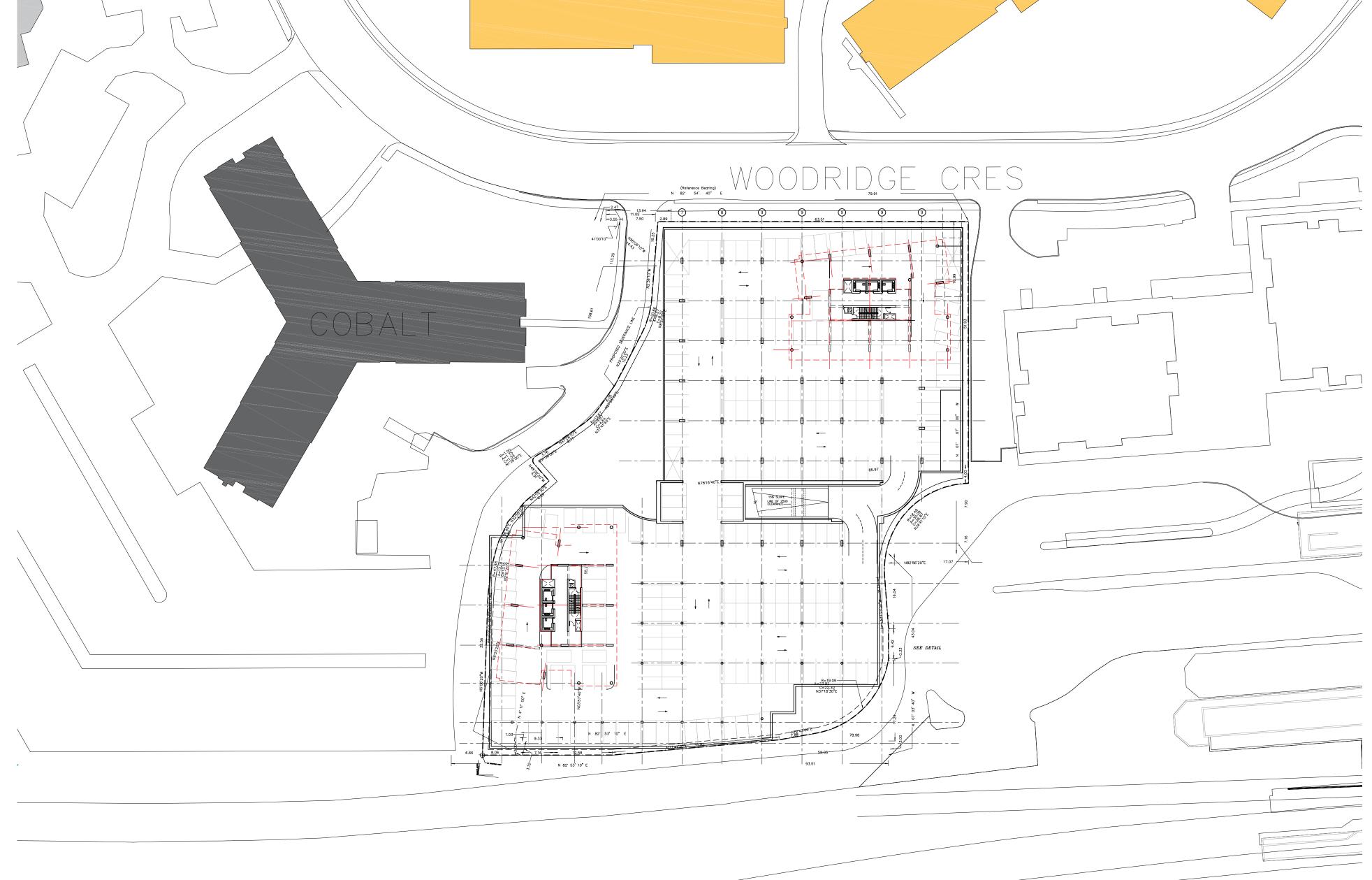
Site Plan





Level One Parking

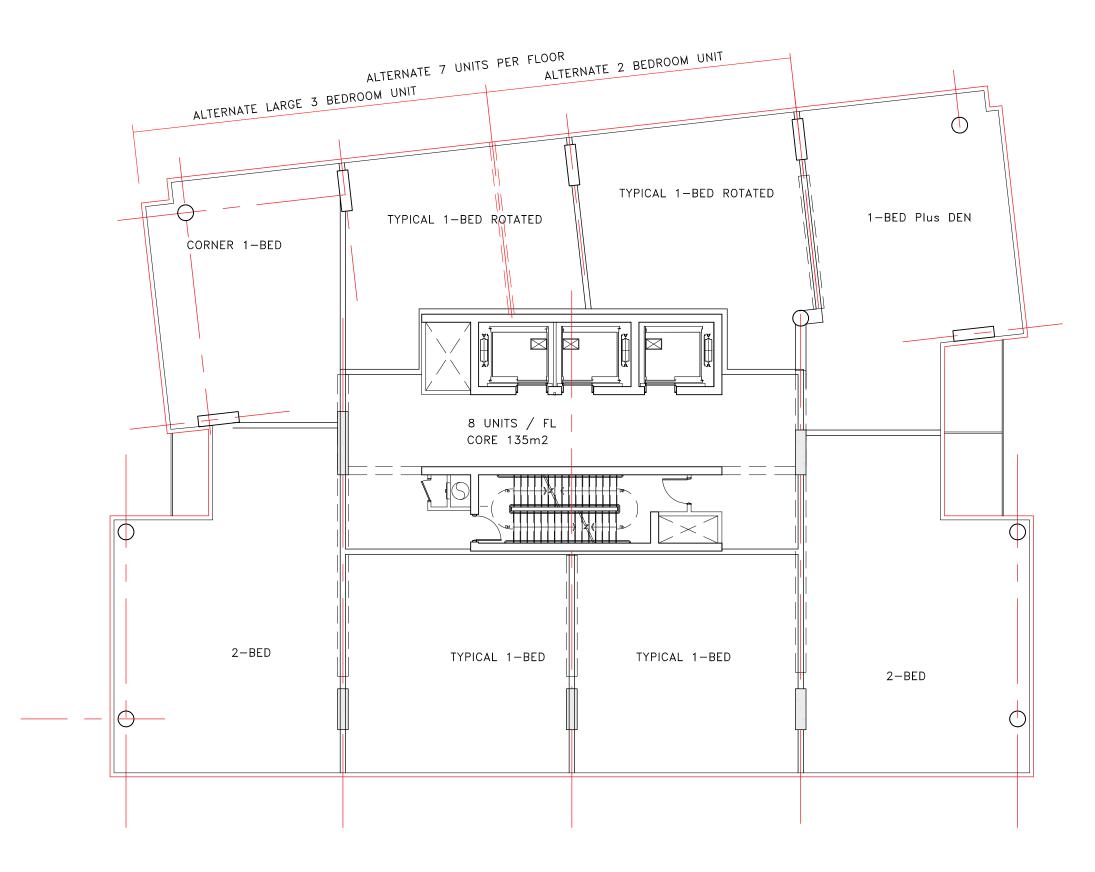






Level Two Parking

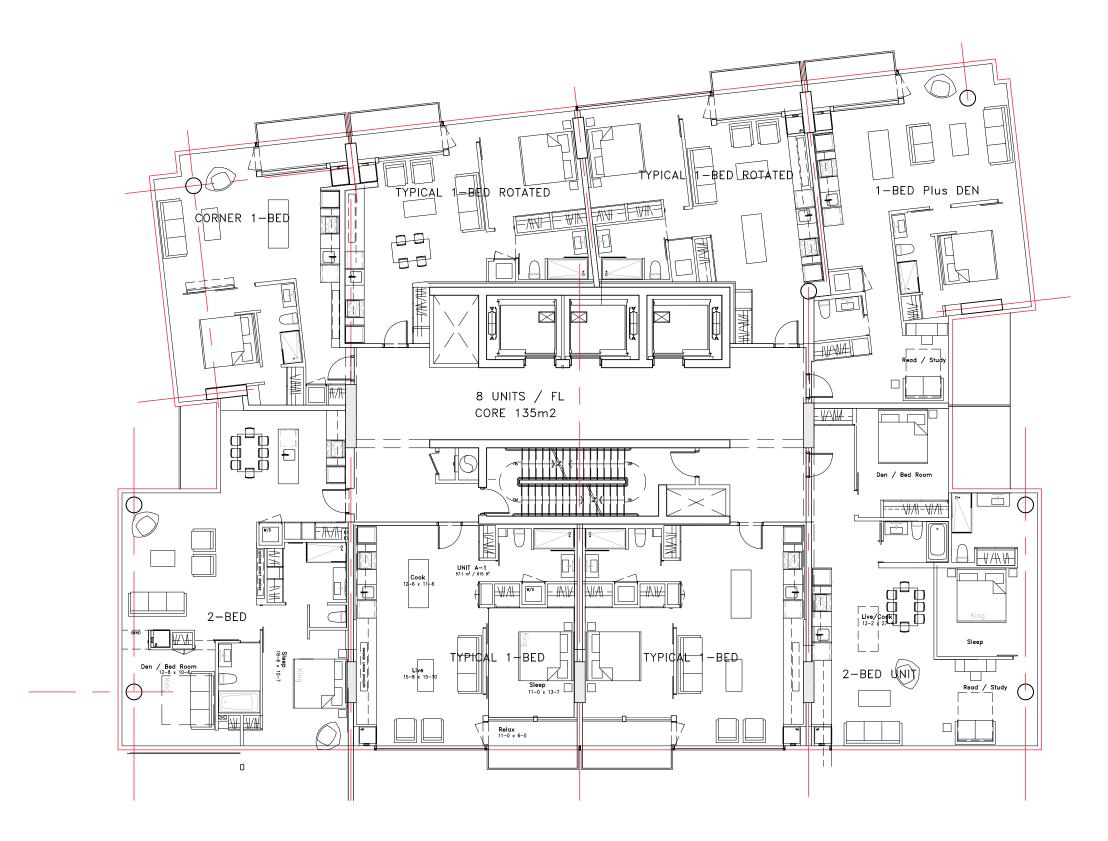






Unit Configuration







Conceptual Unit Layout

WOODRIDGE TOWERS



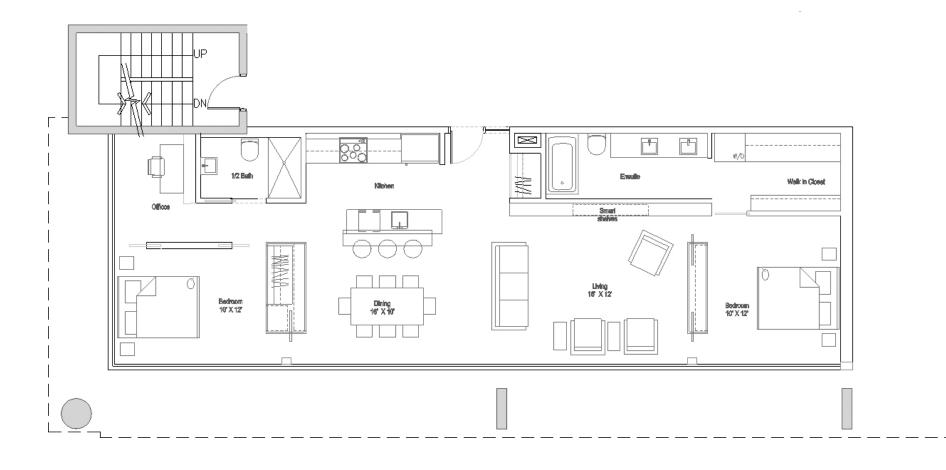


I Bedroom I& I/2 Bath 580 s.f.





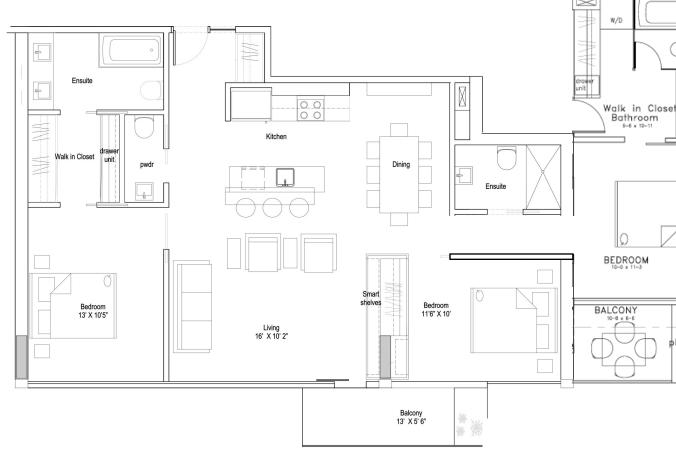
2 Bedroom 2& 1/2 Bath 970 s.f.



2 Bedroom 2 Bath 1000 s.f.







3 Bedroom 2 Bath 1200 s.f.



Proposed Unit Options / Mix

Diverse Mix of Unit Types





June 21 / 5-30am



June 21 / 7-30am

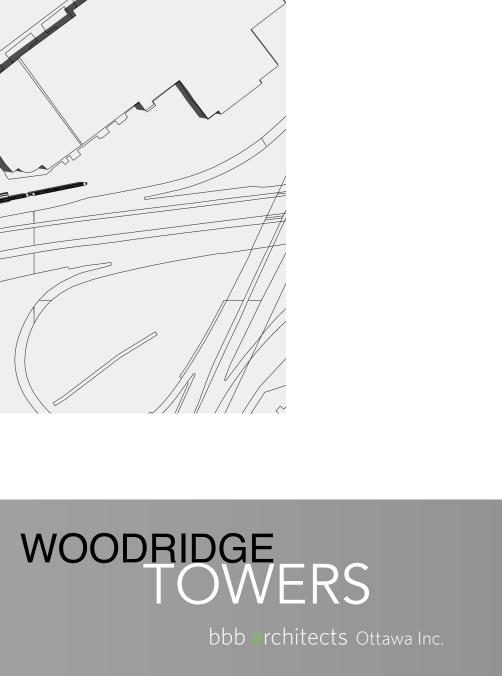




June 21 / 6-30am



June 21 / 8-30am






June 21 / 11-30am





June 21 / 12-30pm



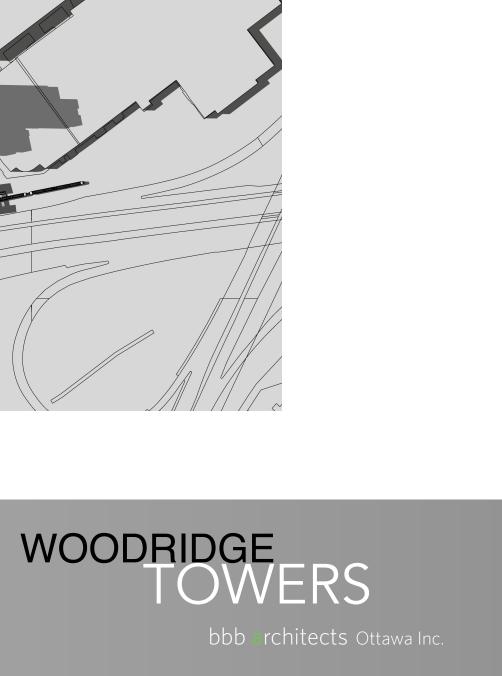


June 21 / 3-30pm





June 21 / 4-30pm





December 21 / 5-30pm



June 21 / 7-30pm



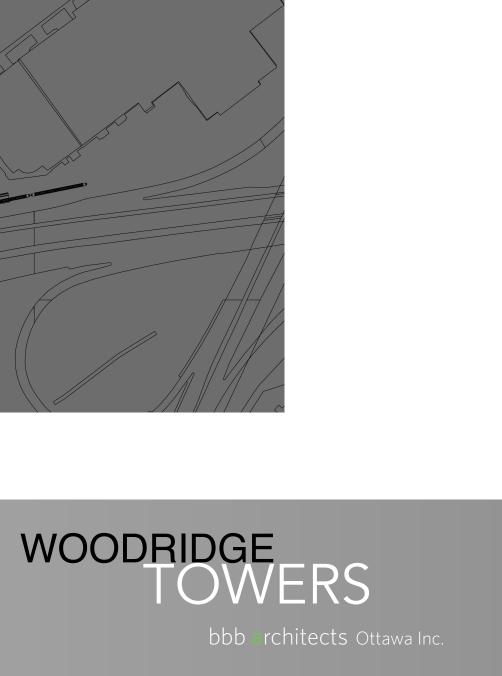
Parti Pris Diagrams Urban Design



June 21 / 6-30pm

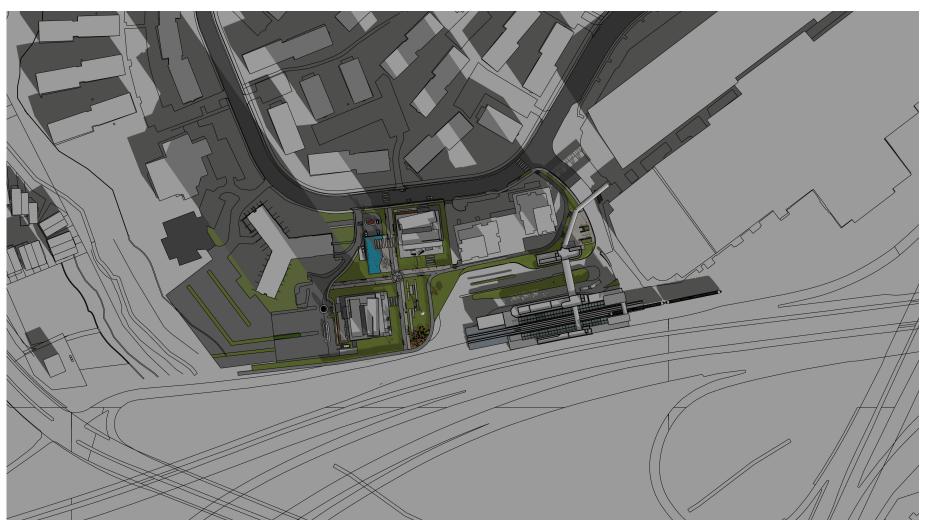


June 21 / 8-30pm



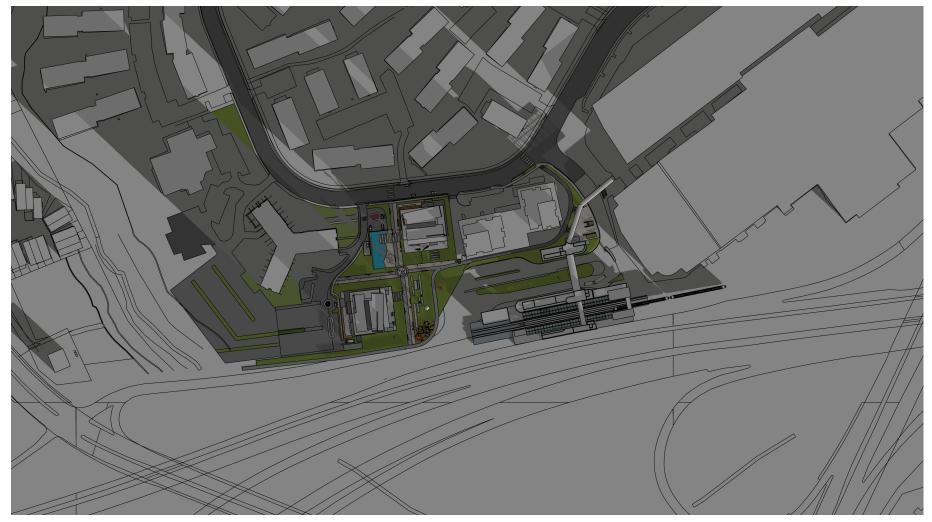


December 21 / 7-30am

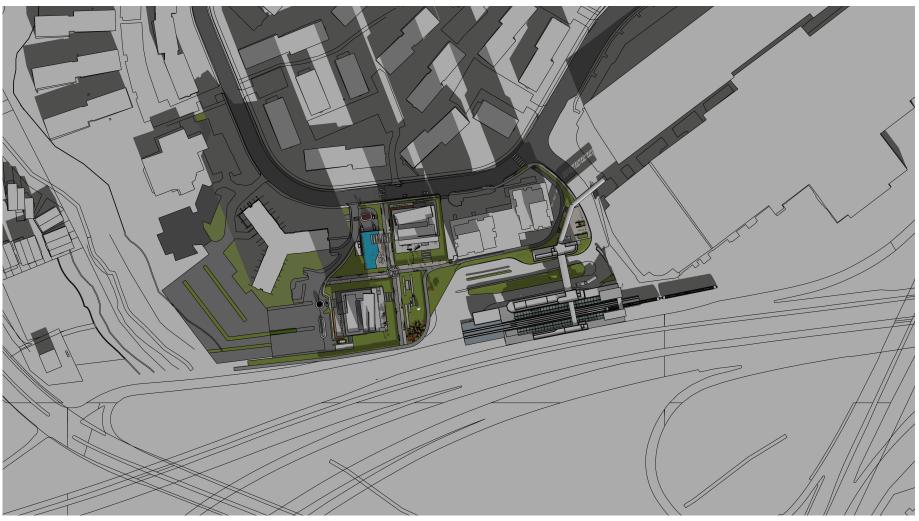


December 21 / 9-30am

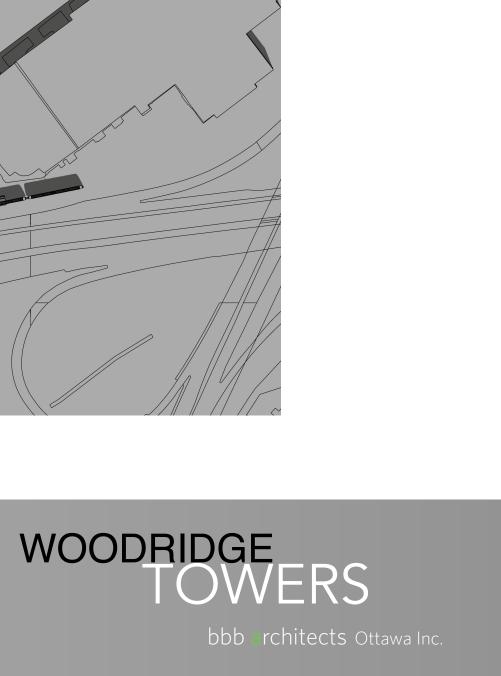


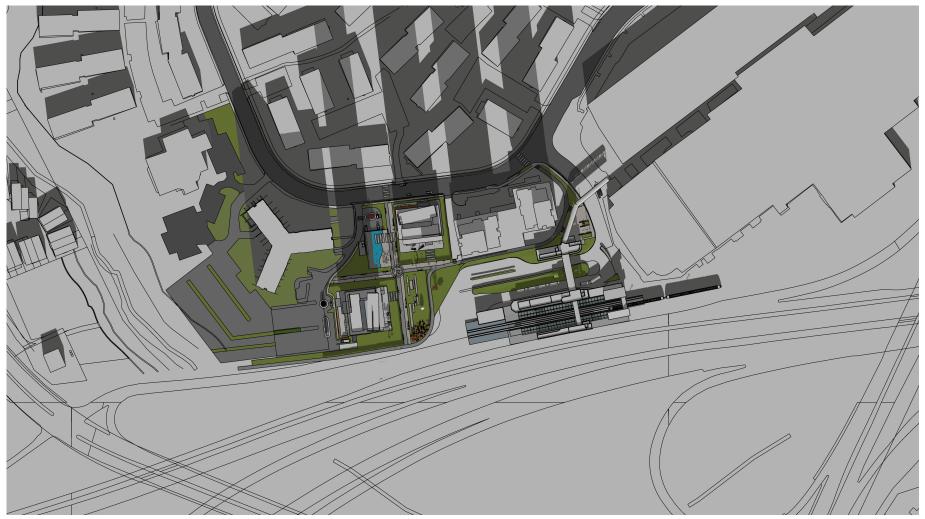


December 21 / 8-30am

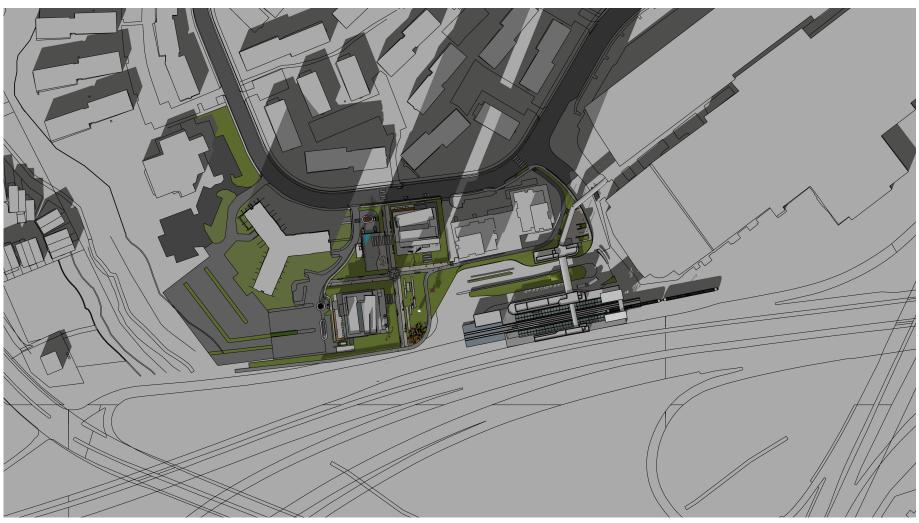


December 21 / 10-30am



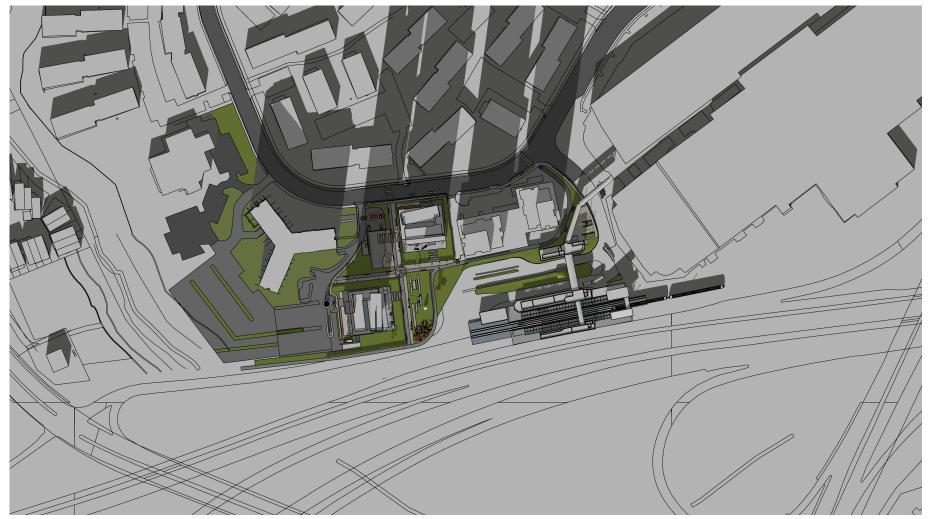


December 21 / 11-30am

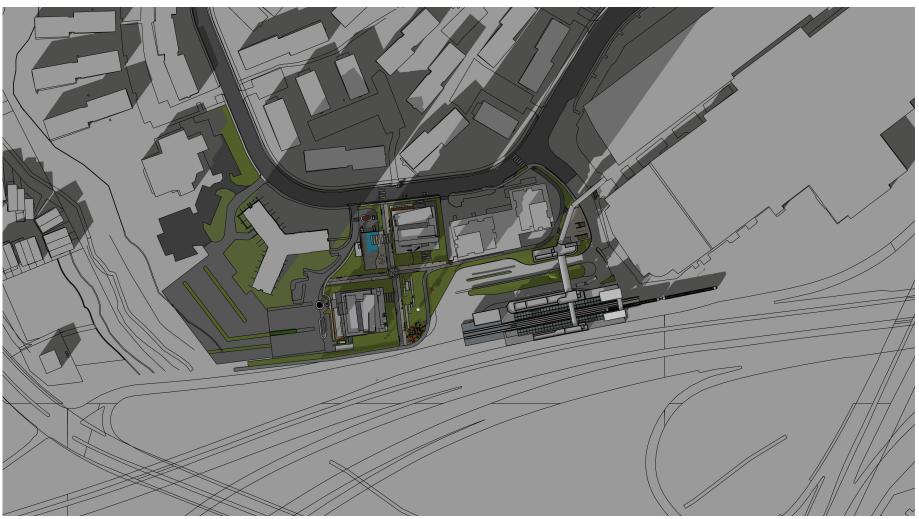


December 21 / 1-30pm






December 21 / 12-30pm



December 21 / 2-30pm





December 21 / 3-30pm





December 21 / 4-30pm





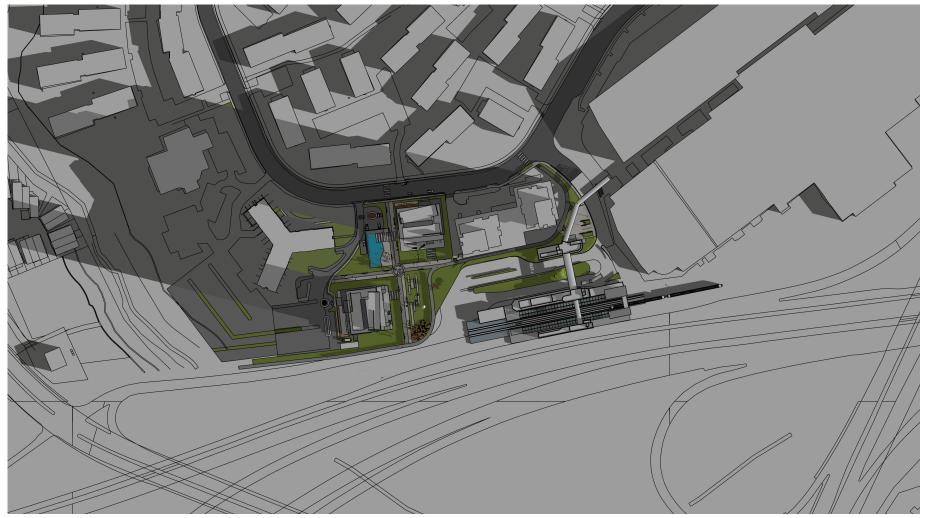


March / Sept. 21 / 7-30am

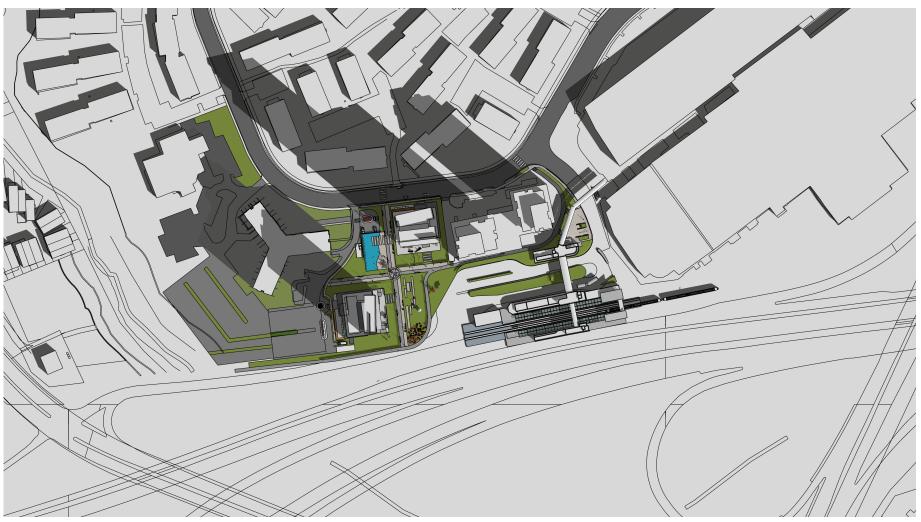


March / Sept. 21 / 9-30am

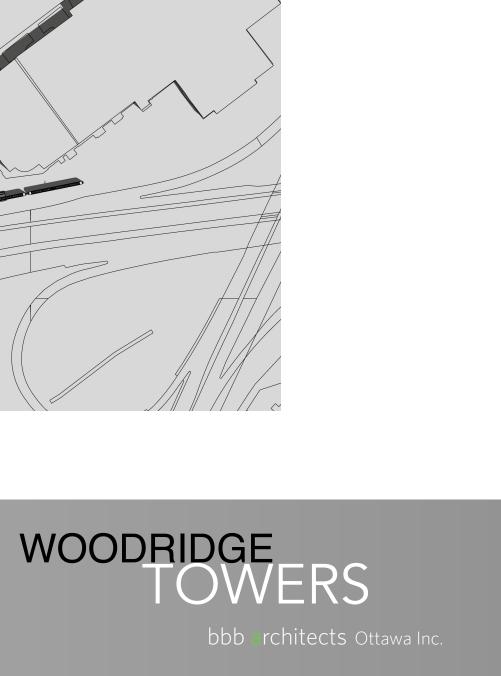




March / Sept. 21 / 8-30am

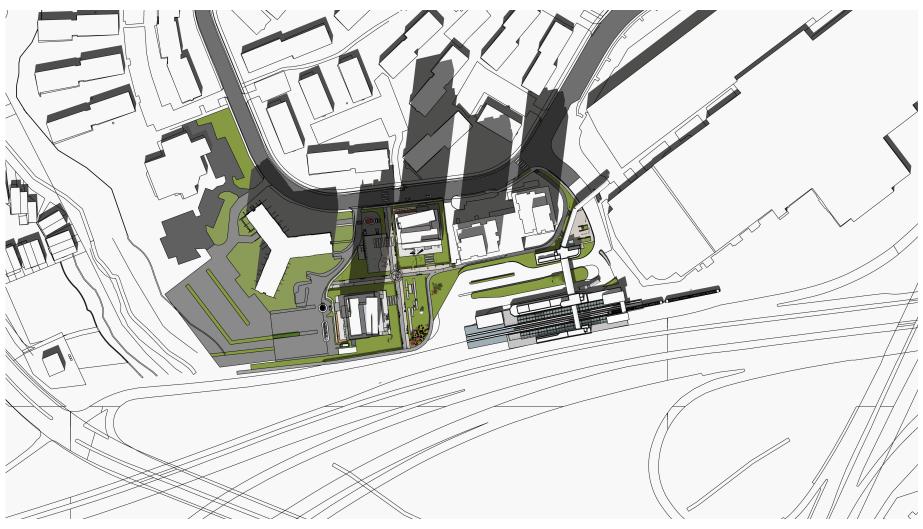


March / Sept. 21 / 10-30am





March / Sept. 21 / 11-30am

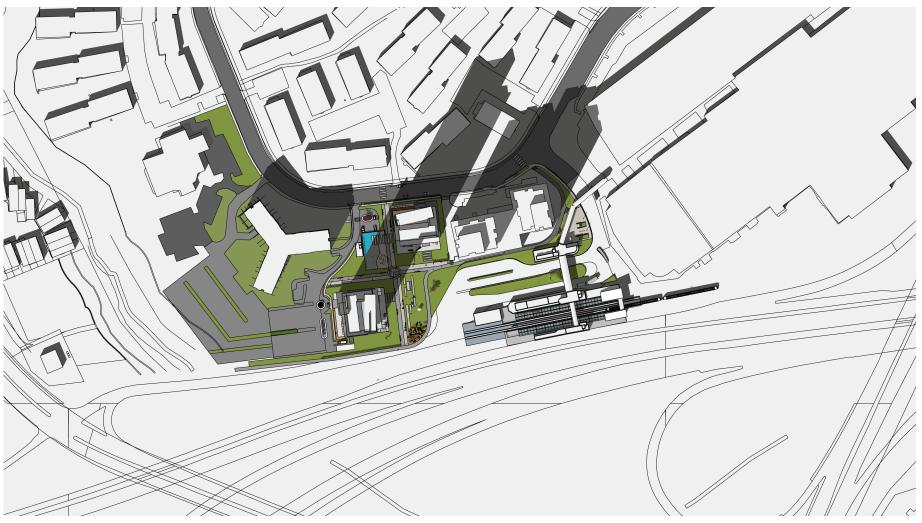


March / Sept. 21 / 1-30pm






March / Sept. 21 / 12-30pm



March / Sept. 21 / 2-30pm





March / Sept. 21 / 3-30am

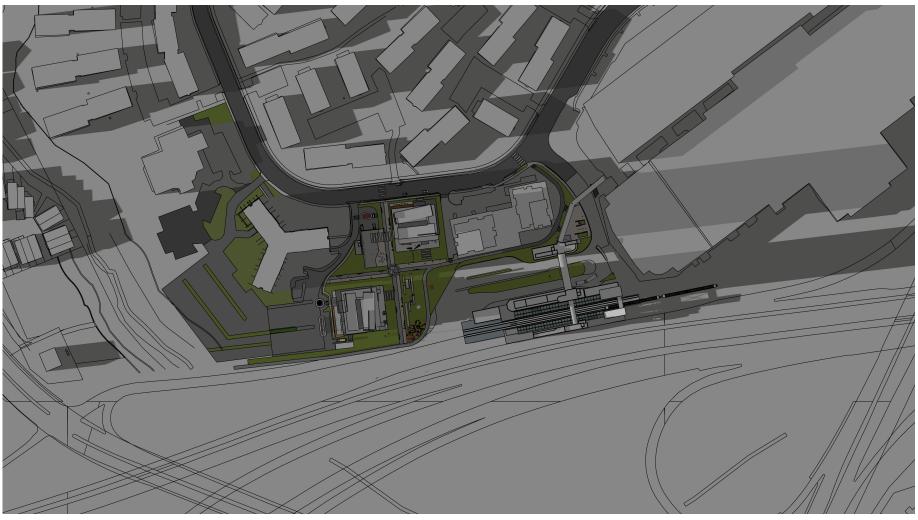


March / Sept. 21 / 5-30pm




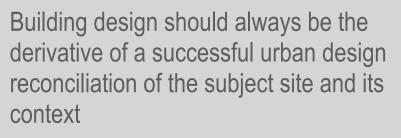


March / Sept. 21 / 4-30pm



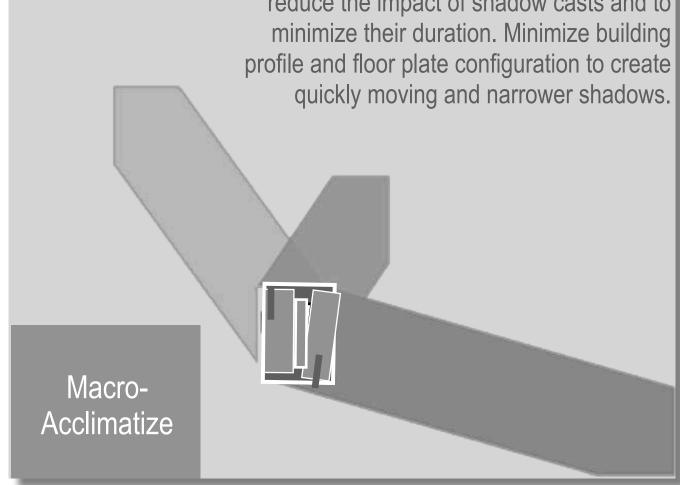
March / Sept. 21 / 6-30pm





Urban Design FIRST





Provide simple and intuitive access to parking and building loading and services. Locate In a manner that is unobtrusive and away from pedestrian walks and amenity spaces.

> Site Services





Parti Pris Diagrams Urban Design

Study Sun patterns through each season to reduce the impact of shadow casts and to minimize their duration. Minimize building quickly moving and narrower shadows.



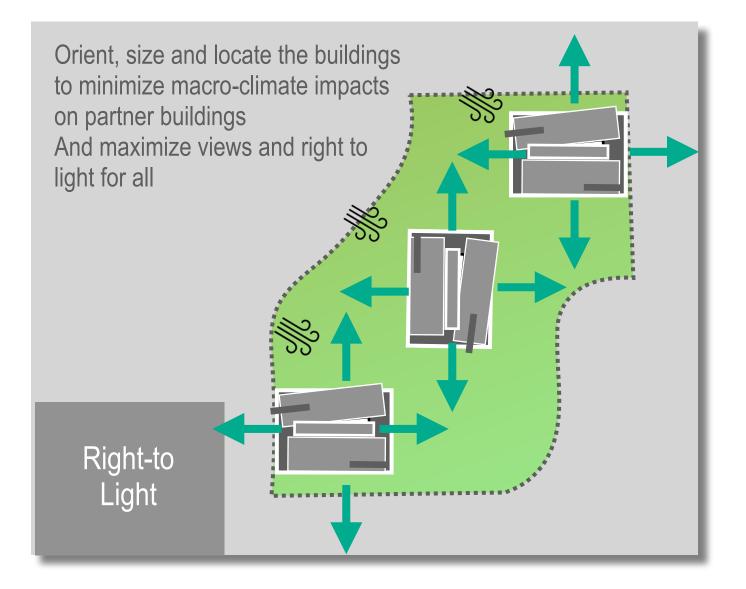
Utilize sustainable design strategies by rotating the units off a central core, in order to maximize penetration of natural light deeper into units and to allow for the option of utilizing natural ventilation. Radiate



WOODRIDGE owers

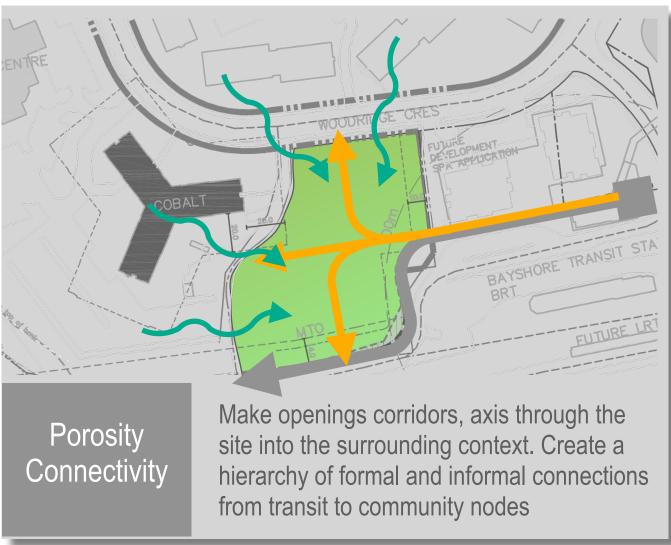












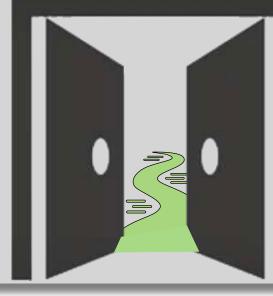
Sustainable Design is no longer an option it is an Obligation. The vacant lands development should set the standard for Accora Village's growth and evolution into a community which embraces the need for dealing with our collective need to address climate change.

Sustainability

Parti Pris Diagrams Urban Design

The Vacant Lands have the opportunity of creating the most legible entrance into ACCORA VILLAGE and as such they should be an ambassador for its Values and Brand

Gateway




Ambassador

Of all the construction divisions Landscape provides the greatest impact for the least investment. Affordability Sustainability and Liveability .One of Accora Village's primary attributes is Its Green base


Green-Space















Public Realm Garden Precedents Urban Design


















Ottawa Public Realm Garden Precedents Urban Design





From Pimisi Station's Lower Concourse



Booth @ the Water Plaza



View from the East end of the Esplanade



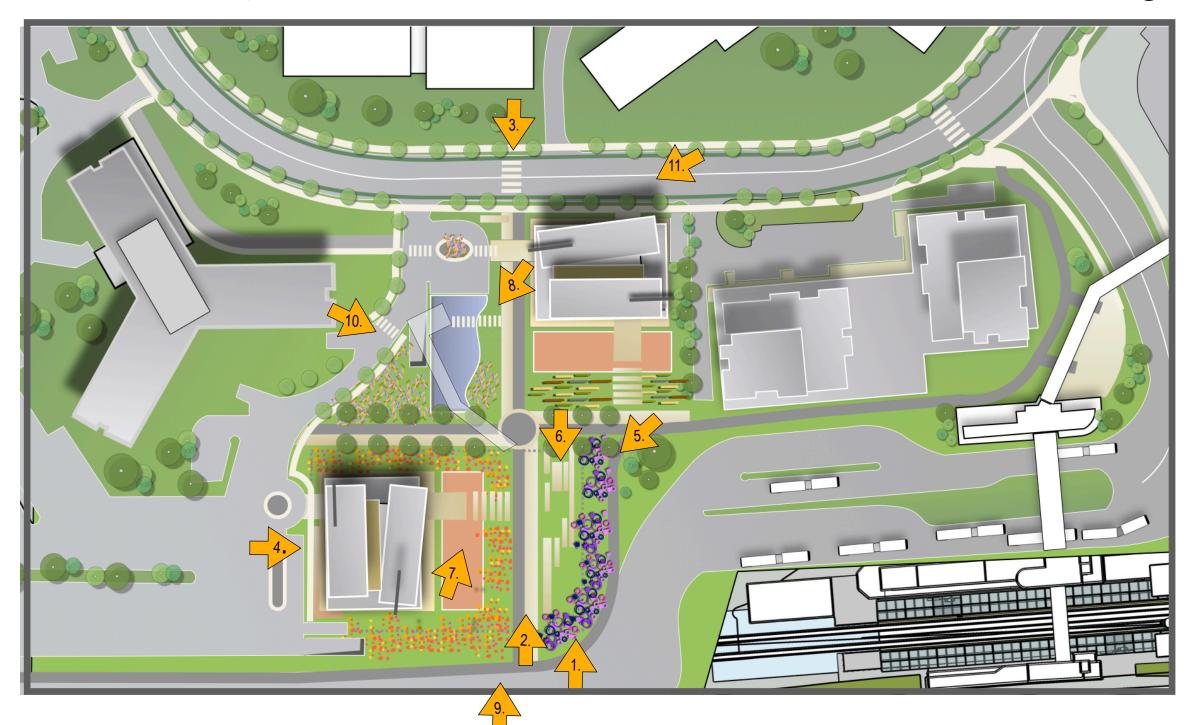
Esplanade view to the West



From the Booth Street Bridge

(1.)

9.



8.



Esplanade @ the Central Pedestrian Portal



From Across the Aqueduct







From the Corner of Booth & Albert



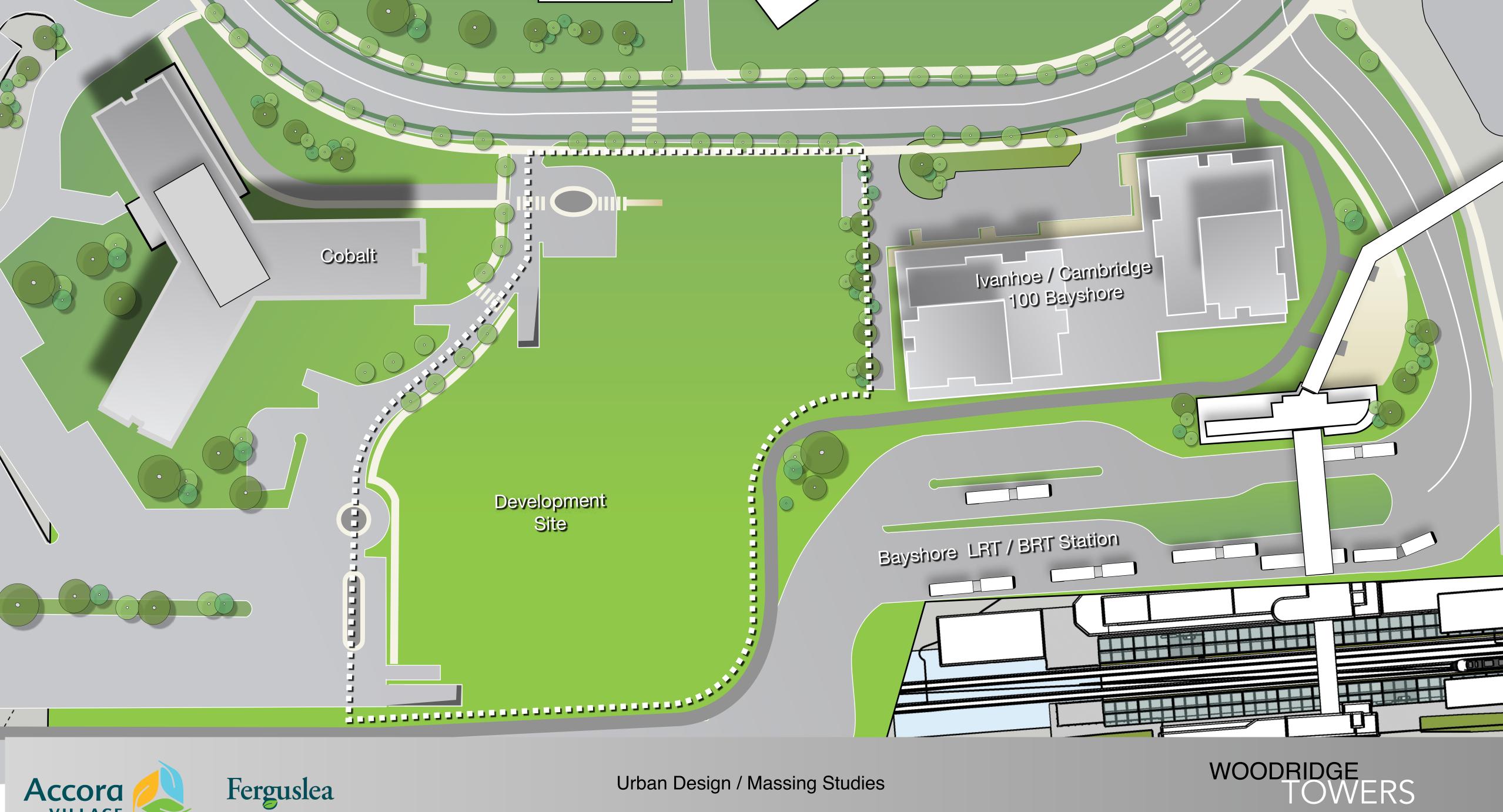
Booth to the Esplanade & Pedestrian Transit Bridge

Public Realm & Massing Studies

WOODRIDGE TOWERS

7.

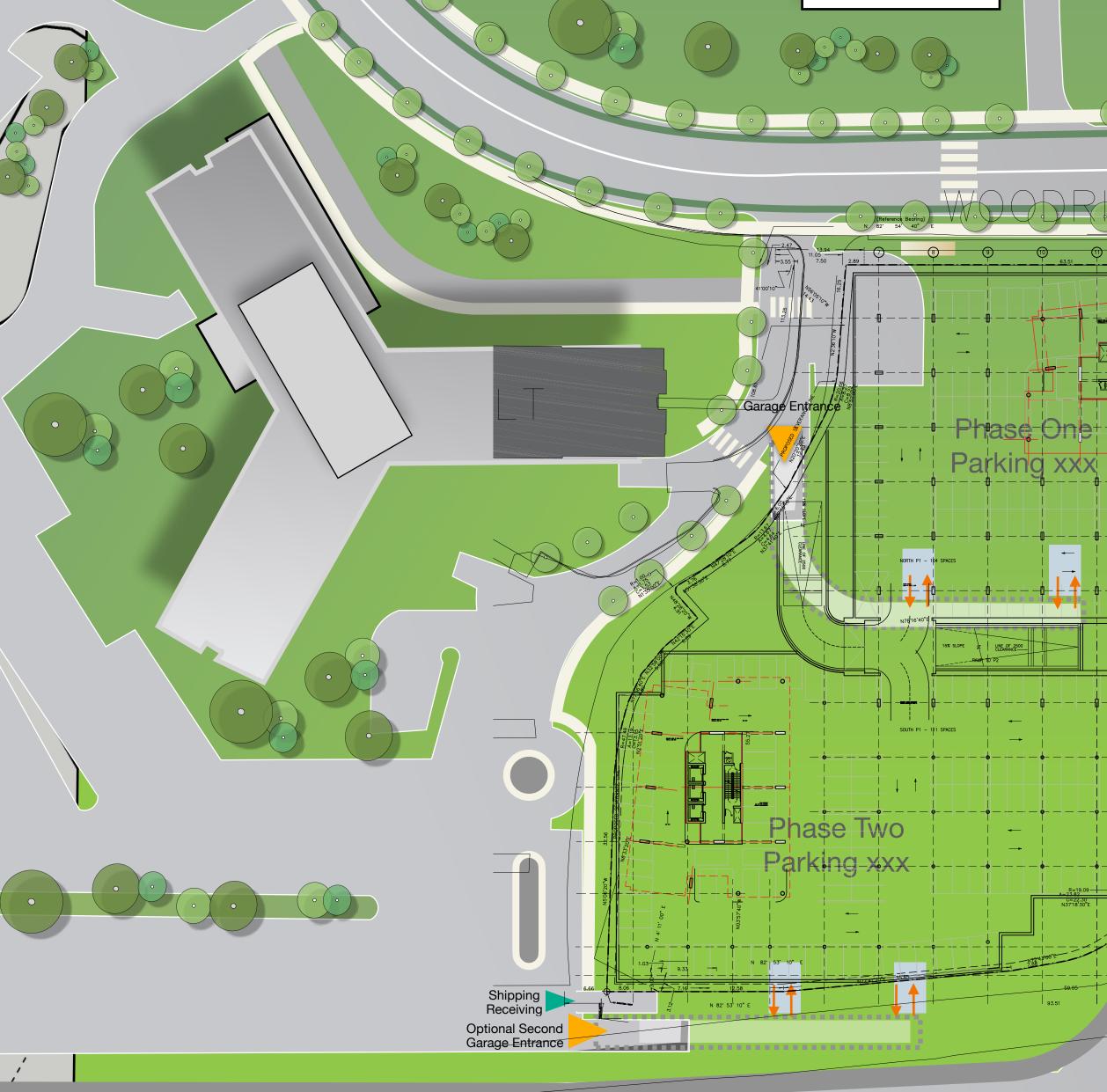














Building Er

Building Serv

SPUEDON 10-00	Provide simple an access to parking loading and servid In a manner that is and away from pe walks and amenity	and building es. Locate s unobtrusive destrian
Intrances Drop-Off vices / Parking Access	Site Services	

Shipping Beceiving









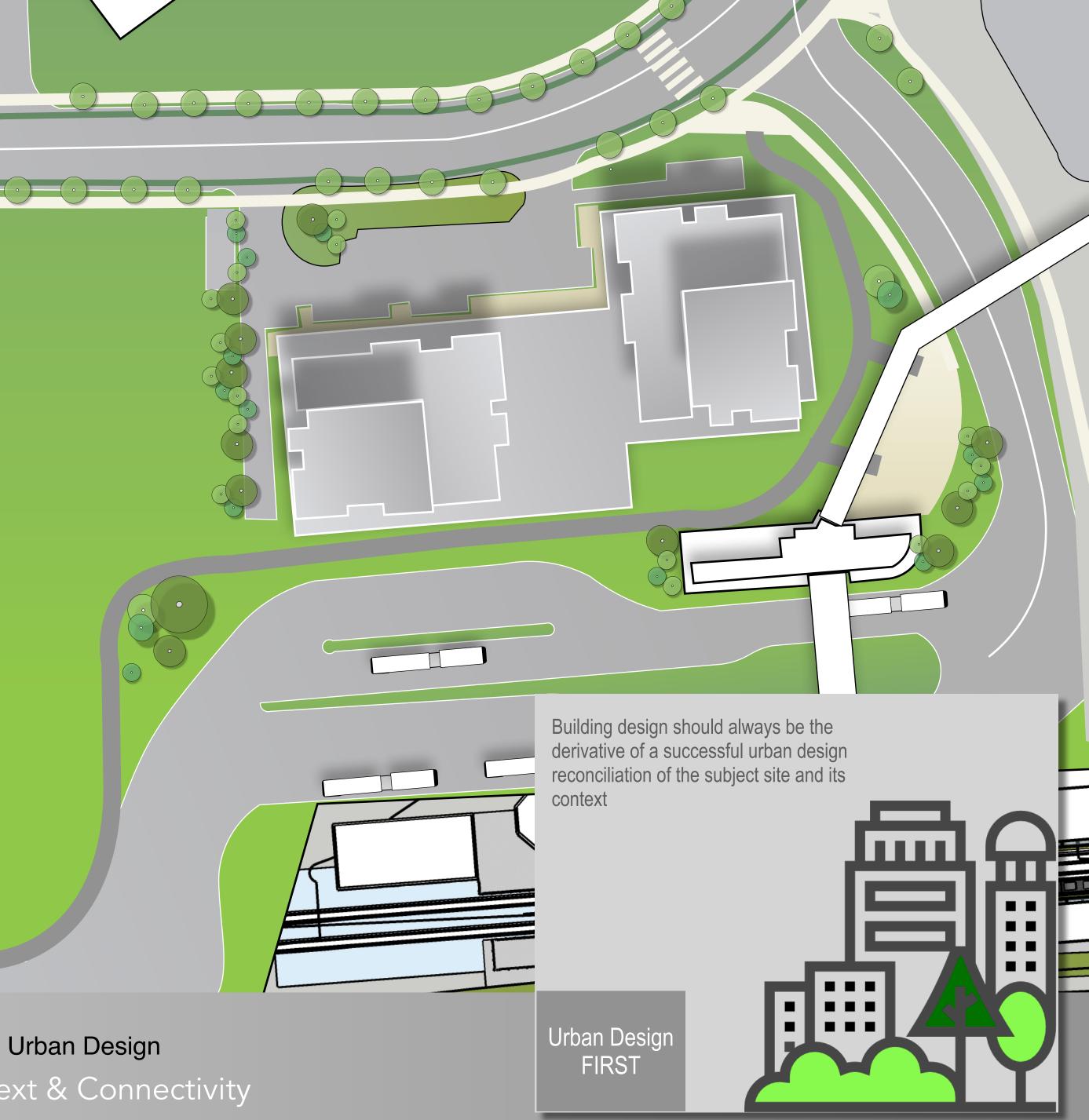




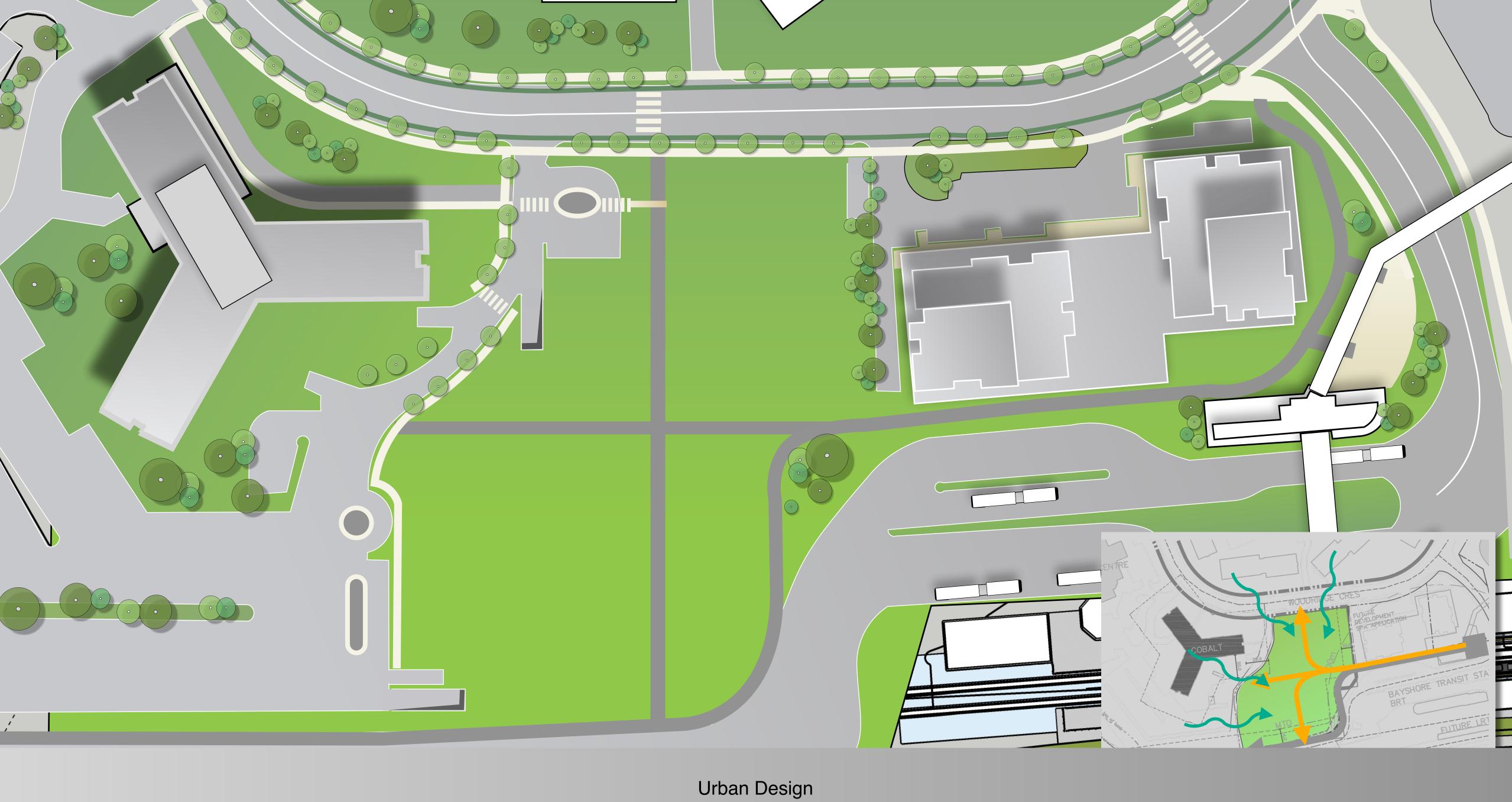






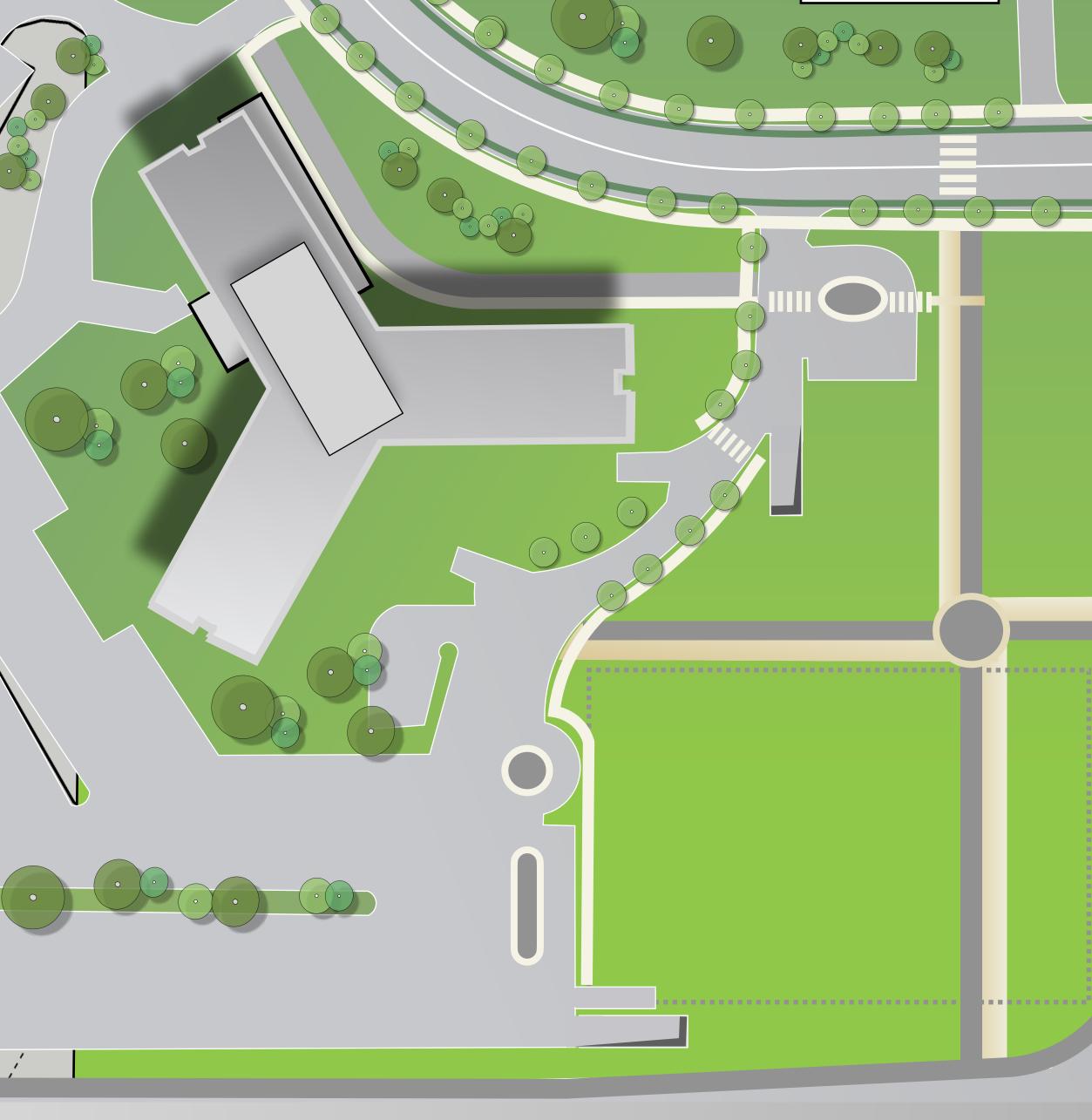


Context & Connectivity





Context & Connectivity





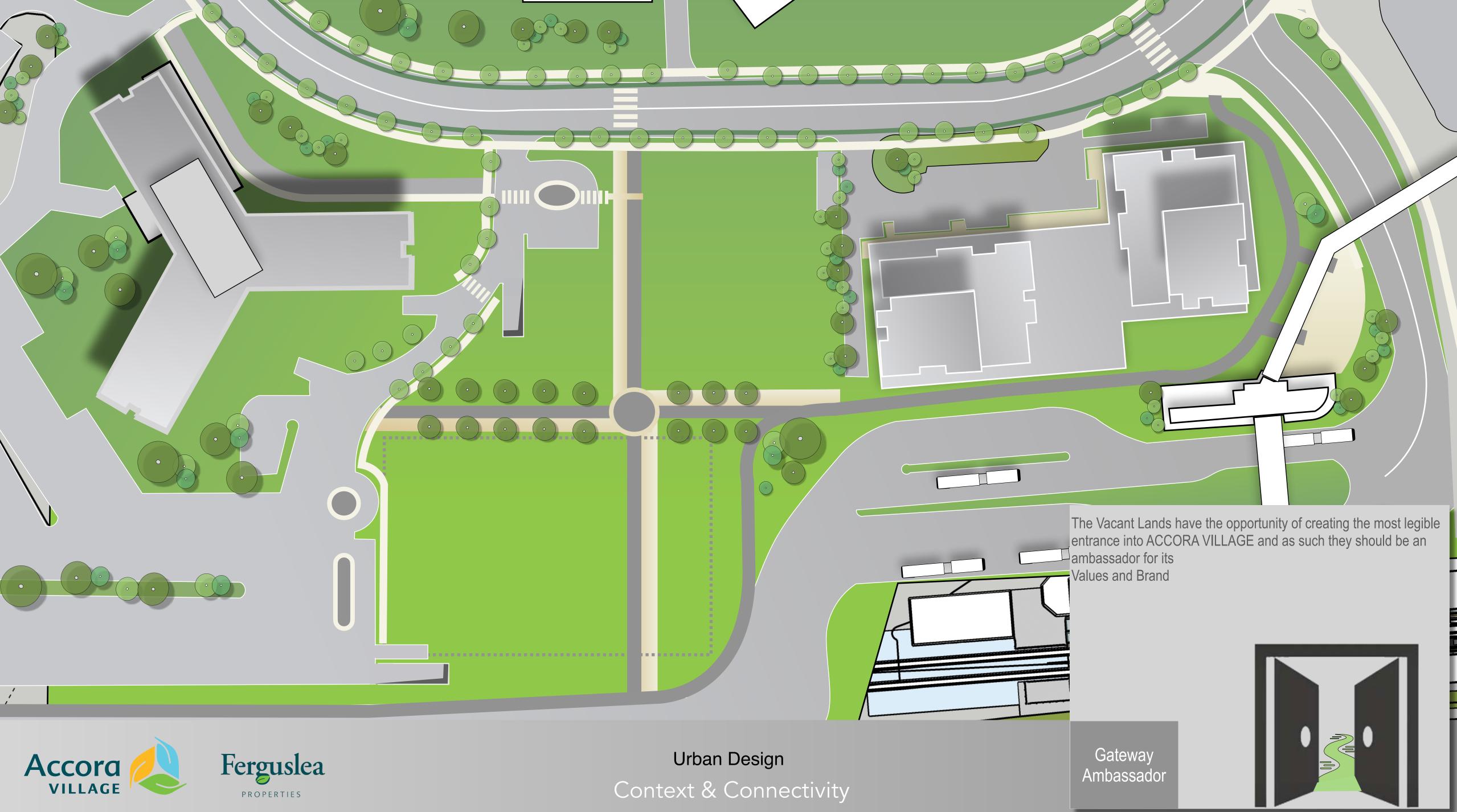


Accesible & Inclusive

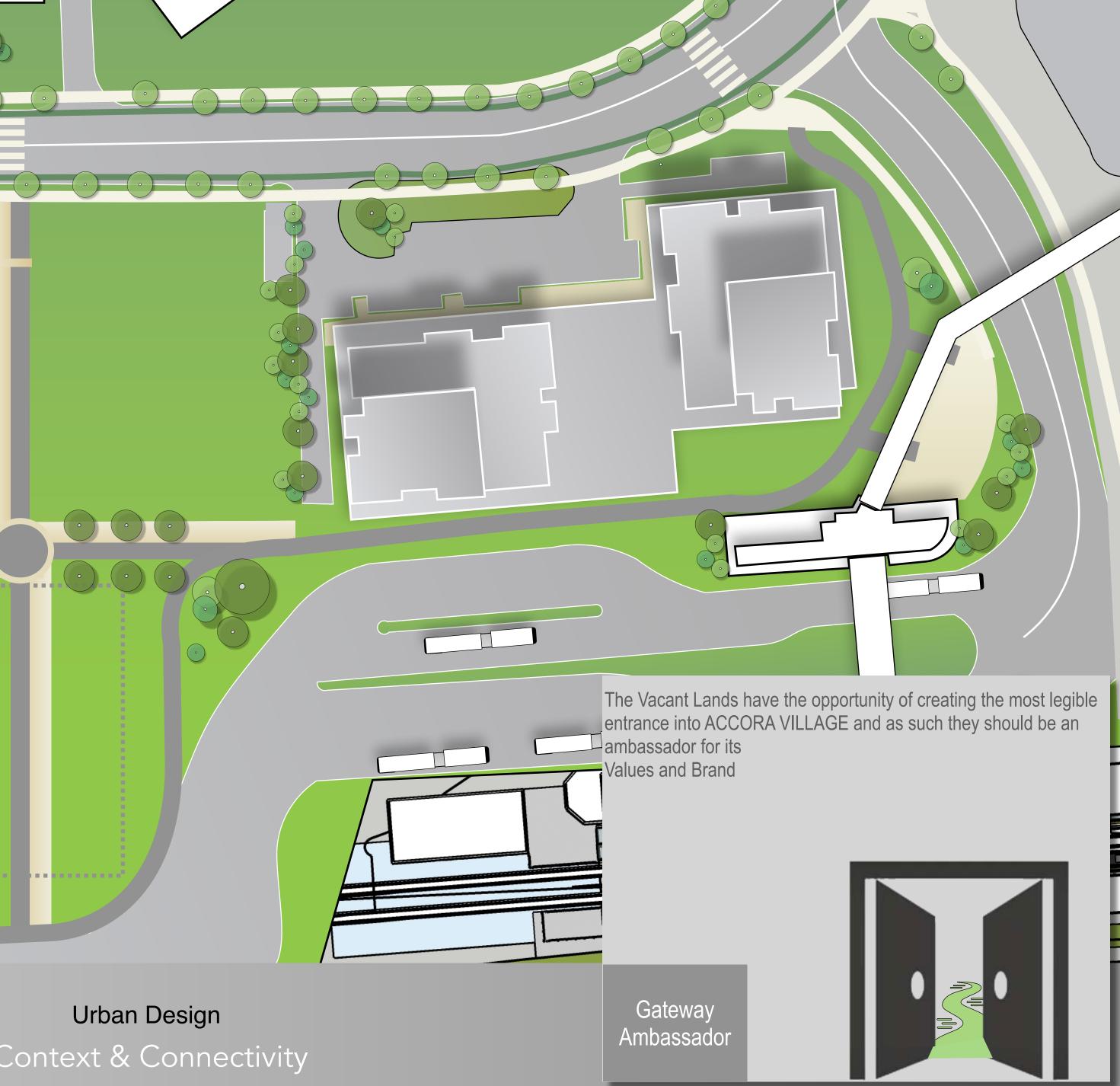
The City and Province now have outdoor accessibility guidelines (AODA & COADS) Accora should set the standard for these and it's active promotion of all outdoor activities

Λ ₩ K
















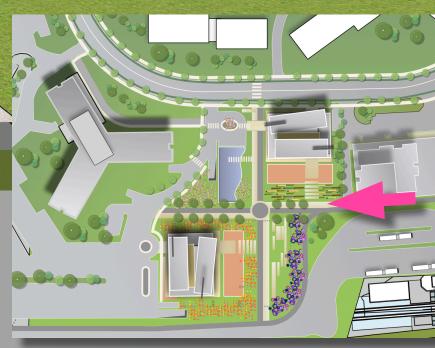









Urban Design Context & Connectivity





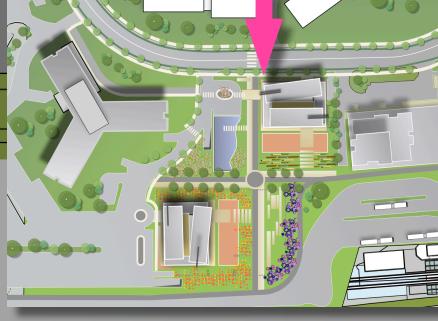














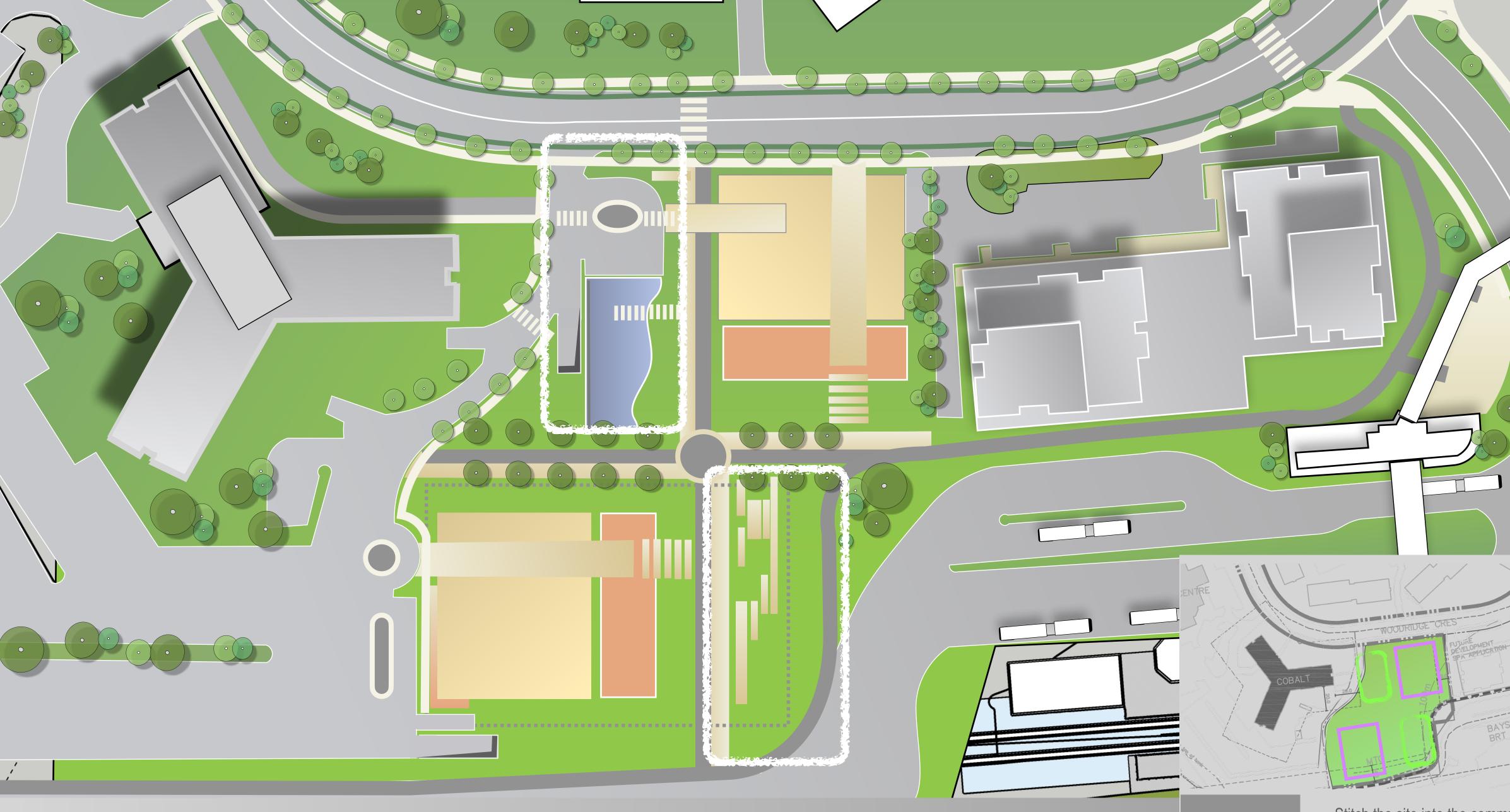


West end of Crosswalk @ 92 Woodridge


Context & Connectivity











Urban Design Public Realm

Public Realm

Stitch the site into the community by creating communal Private Public Spaces offering gardens, walkways courtyards etc to Accora residents at large





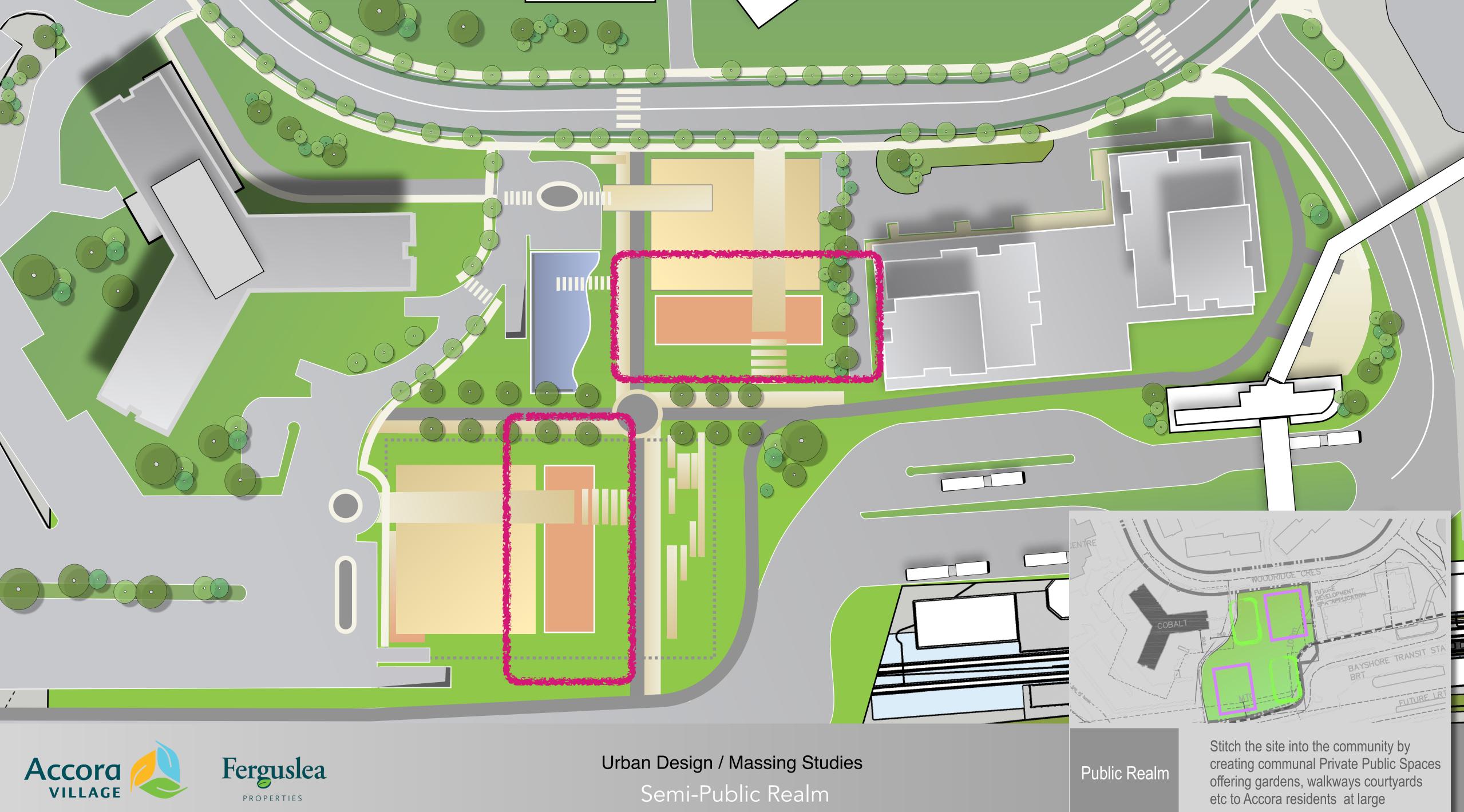


















Semi-Public Realm









Semi-Public Realm


















bbb architects Ottawa Inc.

woodridge TOWERS





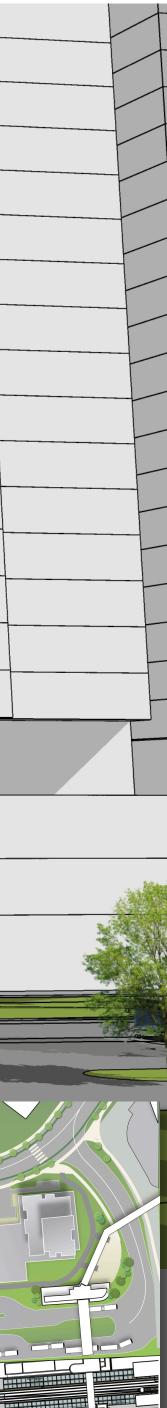






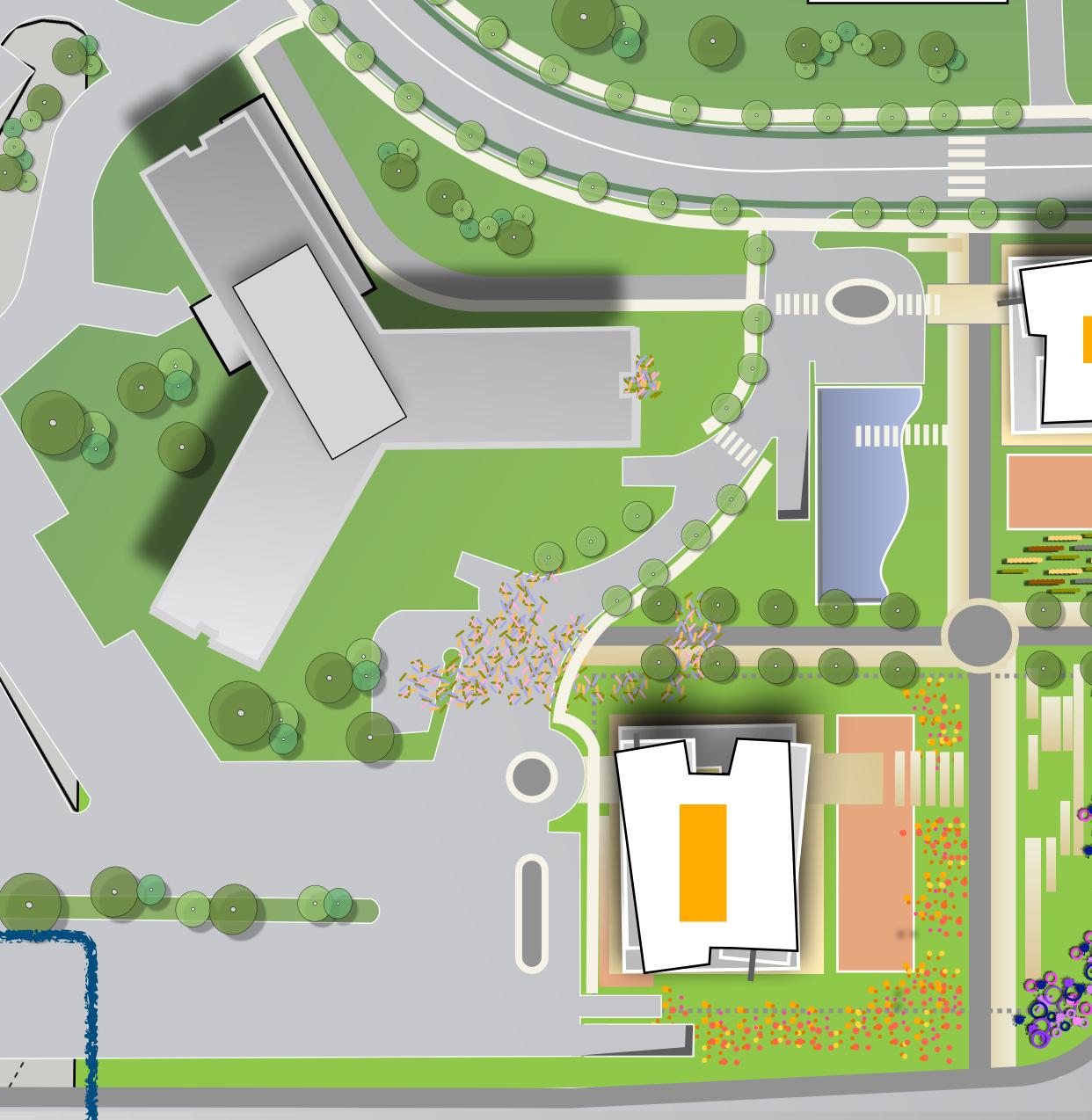




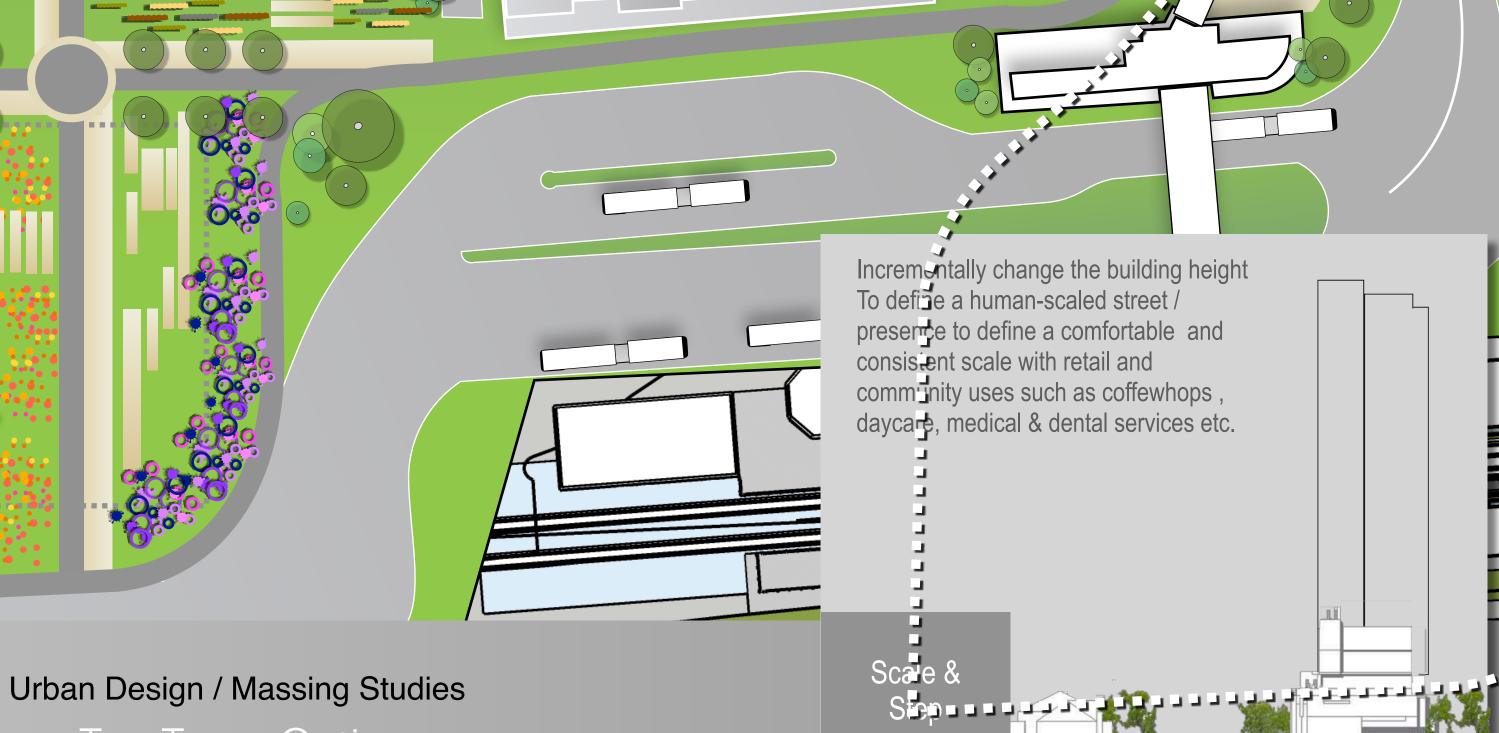






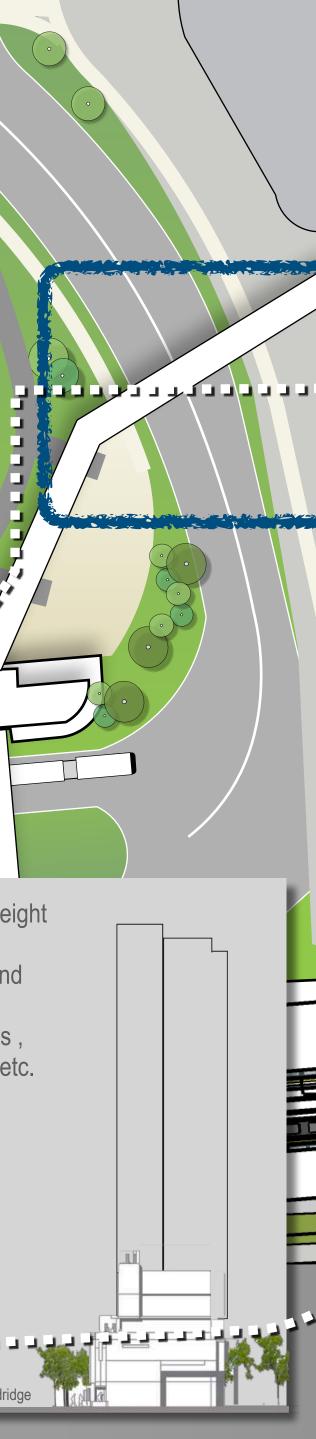






Two Tower Option

Woodridge
























Urban Design / Signature Buildings

Ottawa Gateway


















From Pimisi Station's Lower Concourse



Booth @ the Water Plaza



View from the East end of the Esplanade




Esplanade view to the West



From the Booth Street Bridge

(1.)

9.



8.



Esplanade @ the Central Pedestrian Portal



From Across the Aqueduct







From the Corner of Booth & Albert



Booth to the Esplanade & Pedestrian Transit Bridge

Public Realm & Massing Studies

WOODRIDGE TOWERS

7.

