patersongroup

Consulting Engineers

December 7, 2020 File: PE0975-LET.06 154 Colonnade Road South Ottawa, Ontario Canada, K2E 7J5 Tel: (613) 226-7381 Fax: (613) 226-6344

Richcraft Group of Companies 2280 St. Laurent Boulevard, Suite 201

Hydrogeology Geological Engineering Materials Testing

Geotechnical Engineering **Environmental Engineering**

Ottawa. Ontario K1G 4K1

Building Science Archaeological Studies

Attention: Ms. Fairouz Wahab

www.patersongroup.ca

Subject: Phase I – Environmental Site Assessment Update

Proposed Residential Subdivision Development

Trail's Edge: Phases 2 & 3

Ottawa, Ontario

Dear Madam.

Further to your request and authorization, Paterson Group (Paterson) conducted a Phase I - Environmental Site Assessment (Phase I ESA) Update for the aforementioned property. This report updates a previous Phase I ESA report, completed by Paterson in January 2017. This letter report is intended to meet the requirements for an updated Phase I ESA, as per Ontario Regulation 153/04, and is to be read in conjunction with the previous 2017 Phase I ESA report.

Site Information

The subject site is located on the north side of Renaud Road, west of Mer Bleue Road, in the City of Ottawa, Ontario. The property is currently vacant and stripped of topsoil in preparation for future development and is situated within a municipal urban setting consisting predominantly of residential properties with some commercial and institutional land uses.

Previous Engineering Reports

The following report was reviewed prior to conducting this assessment:

"Phase I Environmental Site Assessment, Trail's Edge East, Ottawa, Ontario" prepared by Paterson Group and dated January 9, 2017.

Page 2

File: PE0975-LET.06

According to the historical research conducted as part of the 2017 Phase I ESA, the subject site has never been formally been developed and has historically been utilized as agricultural land since sometime prior to 1945 up until the 1990's.

Based on the findings of the historical research conducted, in conjunction with the findings of the site inspection, no potentially contaminating activities or areas of potential environmental concern were identified with respect to the subject site, and as a result, no further work was recommended.

Historical Records Review

Phase I ESA Study Area Determination

A radius of approximately 250 m was determined to be appropriate as a Phase I study area for this assignment. Properties located outside of this radius are not considered to have had the potential to impact the subject site, based on their significant separation distances.

First Developed Use Determination

Based on a review of available historical information, the subject site has never been formally developed.

National Pollutant Release Inventory

A search of the National Pollutant Release Inventory (NPRI) database did not identify any records of pollutant releases pertaining to the subject site or the neighbouring properties.

PCB Waste Storage Site Inventory

A search of the national PCB waste storage site inventory was conducted as part of this assessment. The search did not identify any current or former PCB waste storage sites situated within the Phase I study area.

MECP Brownfields Environmental Site Registry

A search of the MECP Brownfields Environmental Site Registry was conducted as part of this assessment. No Records of Site Condition (RSCs) were filed for the subject site or for any properties situated within the Phase I study area.

MECP Instruments

A request was submitted to the MECP Freedom of Information office for information with respect to certificates of approval, permits to take water, certificates of property use or any other similar MECP issued instruments for the site. A response had not been received prior to the issuance of this report.

Page 3

File: PE0975-LET.06

MECP Incident Reports

A request was submitted to the MECP Freedom of Information office for information with respect to records concerning environmental incidents, orders, offences, spills, discharges of contaminants or inspections maintained by the MECP for the subject site or adjacent properties. A response had not been received prior to the issuance of this report.

MECP Waste Management Records

A request was submitted to the MECP Freedom of Information office for information with respect to waste management records for the subject site. A response had not been received prior to the issuance of this report.

MECP Submissions

A request was submitted to the MECP Freedom of Information office for information with respect to reports related to environmental conditions for the subject site. A response had not been received prior to the issuance of this report.

MECP Coal Gasification Plant Inventory

The Ontario Ministry of Environment, Conservation and Parks document entitled, "Municipal Coal Gasification Plant Site Inventory, 1991" was reviewed as part of this assessment. This document provides a reference to the locations of former plants with respect to the subject site. A review of this document did not identify any former coal gasification plants located on the subject site or within the Phase I study area.

MECP Waste Disposal Site Inventory

The Ontario Ministry of Environment, Conservation and Parks document entitled, "Waste Disposal Site Inventory in Ontario, 1991" was reviewed as part of this assessment. This document includes all recorded active and closed waste disposal sites, industrial manufactured gas plants, and coal tar distillation plants situated in the Province of Ontario. A review of this document did not identify any relevant records pertaining to the subject site or for properties located within the Phase I study area.

ERIS Database Report

A database report, prepared by ERIS (Environmental Risk Information Services) Ltd., dated November 20, 2020, was acquired and reviewed as part of this assessment. The complete ERIS report has been appended to this letter.

Page 4

File: PE0975-LET.06

□ On-Site Records:

The ERIS report identified one (1) permit to take water record pertaining to the subject site. No environmental concerns were noted with respect to this information contained in this record.

□ Off-Site Records:

The ERIS report identified thirty-four (34) records pertaining to properties located within a 300 m radius of the subject site. A review of these records did not identify any environmental concerns with the potential to impact the subject site.

City of Ottawa Historical Land Use Inventory (HLUI) Database

As part of this assessment, a requisition form was submitted to the City of Ottawa to request information from the City's Historical Land Use Inventory (HLUI 2005) database for any environmental records pertaining to the subject site as well as any properties situated within the Phase I study area.

A response from the City had not been received prior to the issuance of this report, but will be forwarded to the client should it contain any pertinent information.

City of Ottawa Former Landfill Sites

The document prepared by Golder Associates entitled, "Old Landfill Management Strategy, Phase I - Identification of Sites, City of Ottawa", was reviewed as part of this assessment. No active or former landfill sites were identified on the subject site or within the Phase I study area.

Technical Standards and Safety Authority (TSSA)

The TSSA Fuels Safety Branch in Toronto was contacted electronically, as part of this assessment, to inquire about current and former underground fuel storage tanks, spills, and historical incidents for the subject site and neighbouring properties.

The response from the TSSA indicated that no records were identified pertaining to the subject site or any neighbouring properties. A copy of the correspondence with the TSSA is included in Appendix 2.

Aerial Photographs

The most recent photograph reviewed in the 2017 Phase I ESA report was taken in 2016. For this update, a more recent aerial photograph, taken in 2018, was reviewed as part of our assessment. No significant changes were apparent to the subject site during the time period reviewed. A copy of the 2018 aerial photograph has been appended to this letter.

Page 5

File: PE0975-LET.06

Geological Maps

The Geological Survey of Canada website on the Urban Geology of the National Capital Area was consulted as part of this assessment. Based on the available mapping information, the bedrock within the area of the subject site consists of interbedded limestone and shale of the Lindsay Formation, whereas the surficial geology consists of offshore marine deposits (clay and silt) with an overburden thickness ranging from approximately 10 m to 25 m (northern portion) and 25 m to 50 m (southern portion).

Topographic Maps

A topographic map was reviewed from the Natural Resources Canada – The Atlas of Canada website as part of this assessment. The topographic map indicates that the general elevation of the subject site is approximately 85 m above sea level. The regional topography in the general area of the subject site slopes down towards the south, in the direction of Mer Bleue Bog. An illustration of the referenced topographic map is presented on Figure 2 – Topographic Map, appended to this letter.

Physiographic Maps

A physiographic map was reviewed from the Natural Resources Canada – The Atlas of Canada website, as a part of this assessment. According to the publication and mapping information, the subject site is situated within the St. Lawrence Lowlands. According to the description provided: "The lowlands are plain-like areas that were affected by the Pleistocene glaciations and are therefore covered by surficial deposits and other features associated with the ice sheets." The subject site is specifically located within the Central St. Lawrence Lowland area, which is rarely more than 150 m above sea level.

Water Bodies

No water bodies are present on the subject site or within the Phase I study area. The nearest named water body with respect to the subject site is Mer Bleue Bog, located approximately 2 km to the south.

OMNRF Areas of Natural and Scientific Interest

A search for areas of natural and scientific interest situated within the Phase I study area was conducted electronically via the Ontario Ministry of Natural Resources and Forestry (OMNRF) website. The search did not identify any natural features of areas of natural significance within the Phase I study area.

Page 6

File: PE0975-LET.06

MECP Water Well Records

A search of the MECPs website for all drilled well records within a 250 m radius of the subject site was conducted as part of this assessment. The search identified sixteen (16) well records within the Phase I study area. These records pertain to wells installed between 1952 and 2018 and used for either domestic household or agricultural purposes. It is likely that some of the residential properties adjacent to Renaud Road and Mer Bleue Road may still utilize private drinking water wells.

According to the well records, the overburden stratigraphy in the area of the subject site generally consists of a thick layer of blue clay, underlain by coarse gravel overtop of bedrock. The bedrock was typically encountered at depths ranging from approximately 20 m to 30 m below ground surface.

Personal Interview

Ms. Fairouz Wahab, a representative from Richcraft Homes, was contacted via email to respond to questions. According to Ms. Wahab, no significant changes have been made to the subject site since the time of the previous 2017 Phase I ESA. Ms. Wahab was unaware of any potential environmental concerns pertaining to the subject site.

Site Reconnaissance

A site inspection was conducted on November 24, 2020, between 11:00 AM and 12:00 PM, by personnel from Paterson's environmental department. In addition to the subject site, the current uses of the neighbouring properties within the Phase I study area were also assessed at the time of the site inspection.

Site Description

The subject site is currently vacant and stripped of topsoil in preparation for future development. Several large berms of reworked native soil are present along the eastern and northern property boundaries. These berms are currently being utilized as consolidation/settlement piles as part of an on-going geotechnical investigation conducted by Paterson in tandem with this assessment.

The subject site is considered to be at grade with the adjacent roads as well as the surrounding properties. The site topography is relatively flat, whereas the regional topography slopes very gently down towards the south, in the general direction of Mer Bleue Bog.

Water drainage on the subject site occurs primarily via infiltration throughout the property, as well as via surface run-off towards ditches present along the neighbouring roads. No ponded water, stressed vegetation, or any other indications of potential sub-surface contamination were observed on-site at the time of the site inspection.

Page 7

File: PE0975-LET.06

Buildings and Structures

No buildings or structures are currently present on the subject site.

Potential Environmental Concerns

☐ Fuels and Chemical Storage

No chemical storage areas, above ground storage tanks (ASTs), or signs of underground storage tanks (USTs) were observed on the exterior of the subject site at the time of the site inspection.

☐ Hazardous Materials & Unidentified Substances

No hazardous materials, unidentified chemicals, spills, stains, or abnormal odours were observed on the subject site at the time of the site inspection.

☐ Waste Management

No waste materials are currently being generated on the subject site.

☐ Polychlorinated Biphenyls (PCBs)

No sources of PCBs were observed on the exterior of the subject site at the time of the site inspection.

Neighbouring Properties

An inspection of the neighbouring properties was conducted from publicly accessible roadways at the time of the site inspection. Land use adjacent to the subject site was observed as follows:

North:	Vacant land followed by an abandoned metal workshop;
East:	Mer Bleue Road, followed by residential dwellings and an automotive service garage;
West:	Residential dwellings;
South:	Renaud Road, followed by residential dwellings.

Based on their separation distances and cross-gradient orientation, the abandoned metal workshop located 200 m to the north (2284 Mer Bleue Road) as well as the automotive service garage located 80 m to the east (2319 Mer Bleue Road) are not considered to pose an environmental concern to the subject site.

Current land use within the Phase I study area is illustrated on Drawing PE0975-8 Surrounding Land Use Plan, appended to this letter.

Page 8

File: PE0975-LET.06

Review and Evaluation of Information

Land Use History

Based on a review of available historical information, the subject site has never been formally developed.

Potentially Contaminating Activities (PCAs)

As defined by Table 2 of O.Reg. 153/04, no potentially contaminating activities were identified on the subject site.

Two (2) off-site PCAs were identified within the Phase I study area, however, based on their separation distances and/or their cross-gradient orientation, these properties are not considered to pose an environmental concern to the subject site. No new PCAs were identified since the time of the previous 2017 Phase I ESA.

Areas of Potential Environmental Concern (APECs)

No areas of potential environmental concern were identified on the subject site.

Contaminants of Potential Concern (CPCs)

No contaminants of potential concern were identified on the subject site.

Conceptual Site Model

Geological and Hydrogeological Setting

Based on the available mapping information, the bedrock within the area of the subject site consists of interbedded limestone and shale of the Lindsay Formation, whereas the surficial geology consists of offshore marine deposits (clay and silt) with an overburden thickness ranging from approximately 10 m to 25 m (northern portion) and 25 m to 50 m (southern portion). Based on the regional topography, the groundwater is interpreted to be moving in a southerly direction towards Mer Bleue Bog.

Existing Buildings and Structures

No buildings or structures are currently present on the subject site.

Water Bodies and Areas of Natural and Scientific Interest

No water bodies are present on the subject site or within the Phase I study area. The nearest named water body with respect to the subject site is Mer Bleue Bog, located approximately 2 km to the south.

Page 9

File: PE0975-LET.06

Drinking Water Wells

Based on the available MECP water well records, it is likely that some of the residential properties adjacent to Renaud Road and Mer Bleue Road may still utilize private drinking water wells.

Neighbouring Land Use

The neighbouring lands within the Phase I study area consist predominantly of residential properties.

Potentially Contaminating Activities and Areas of Potential Environmental Concerns

Based on the findings of this Phase I ESA Update, no potentially contaminating activities or areas of potential environmental concern were identified on the subject site.

Two (2) off-site PCAs were identified within the Phase I study area, however, based on their separation distances and/or their cross-gradient orientation, these properties are not considered to pose an environmental concern to the subject site. No new PCAs were identified since the time of the previous 2017 Phase I ESA.

Contaminants of Potential Concern

No contaminants of potential concern were identified on the subject site.

Assessment of Uncertainty and/or Absence of Information

The information available for review as part of the preparation of this Phase I ESA Update is considered to be sufficient to conclude that there are no PCAs or APECs associated with the subject site. The absence of any PCAs was confirmed by a variety of independent sources, and as such, the conclusions of this report are not affected by uncertainty which may be present with respect to the individual sources.

Conclusions and Recommendations

A review of more recent historical information, in combination with personal interviews and a site inspection, generally confirmed the findings presented in the previous 2017 Phase I ESA. The subject site has not changed significantly since the time of the previous 2017 Phase I ESA and no new environmental concerns were identified as part of this assessment. It is our opinion that a Phase II ESA will not be required for the subject site.

Page 10

File: PE0975-LET.06

Statement of Limitations

This Phase I - Environmental Site Assessment (Phase I ESA) Update report has been prepared in general accordance with Ontario Regulation 153/04, as amended, under the Environmental Protection Act. The conclusions presented herein are based on information gathered from a limited historical review and field inspection program. The findings of this Phase I ESA Update are based on a review of readily available geological, historical, and regulatory information and a cursory review made at the time of the field assessment.

Should any conditions be encountered at the subject site and/or historical information that differ from our findings, we request that we be notified immediately in order to allow for a reassessment.

This report was prepared for the sole use of Richcraft Homes Ltd. Permission and notification from Richcraft Homes Ltd. and Paterson Group will be required prior to the release of this report to any other party.

We trust that this submission satisfies your current requirements. Should you have any questions, please contact the undersigned.

PROFESSIONAL PROPERTY OF THE P

90377839

NO NOE OF ONTAR

Regards,

Paterson Group Inc.

N. Sullin

Nick Sullivan, B.Sc.

Mark S. D'Arcy, P.Eng., QPESA

Report Distribution:

Richcraft Homes Ltd.

Paterson Group

Figures: Figure 1 – Key Plan
Figure 2 – Topographic Map
Drawing PE0975 7 – Site Plan Drawing PE0975-8 - Surrounding Land Use Plan Appendix: 2018 Aerial Photograph ū MECP Freedom of Information Request Form City of Ottawa HLUI Search Request Form TSSA Correspondence ERIS Database Report

Ms. Fairouz Wahab

File: PE0975-LET.06

Page 2

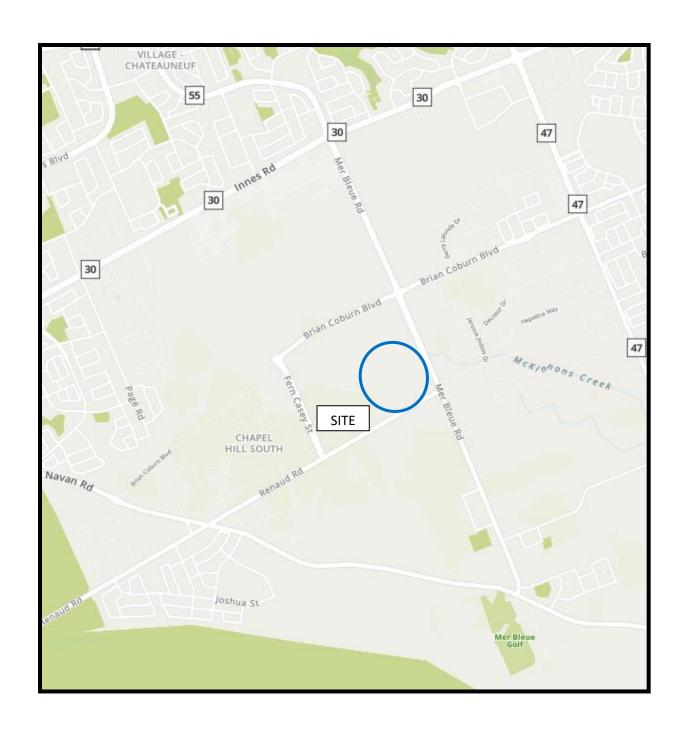


FIGURE 1 KEY PLAN

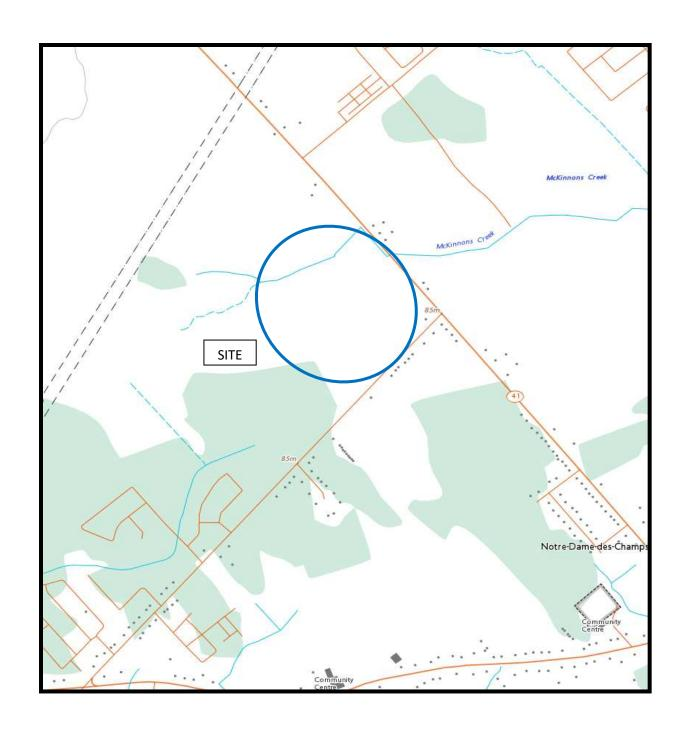
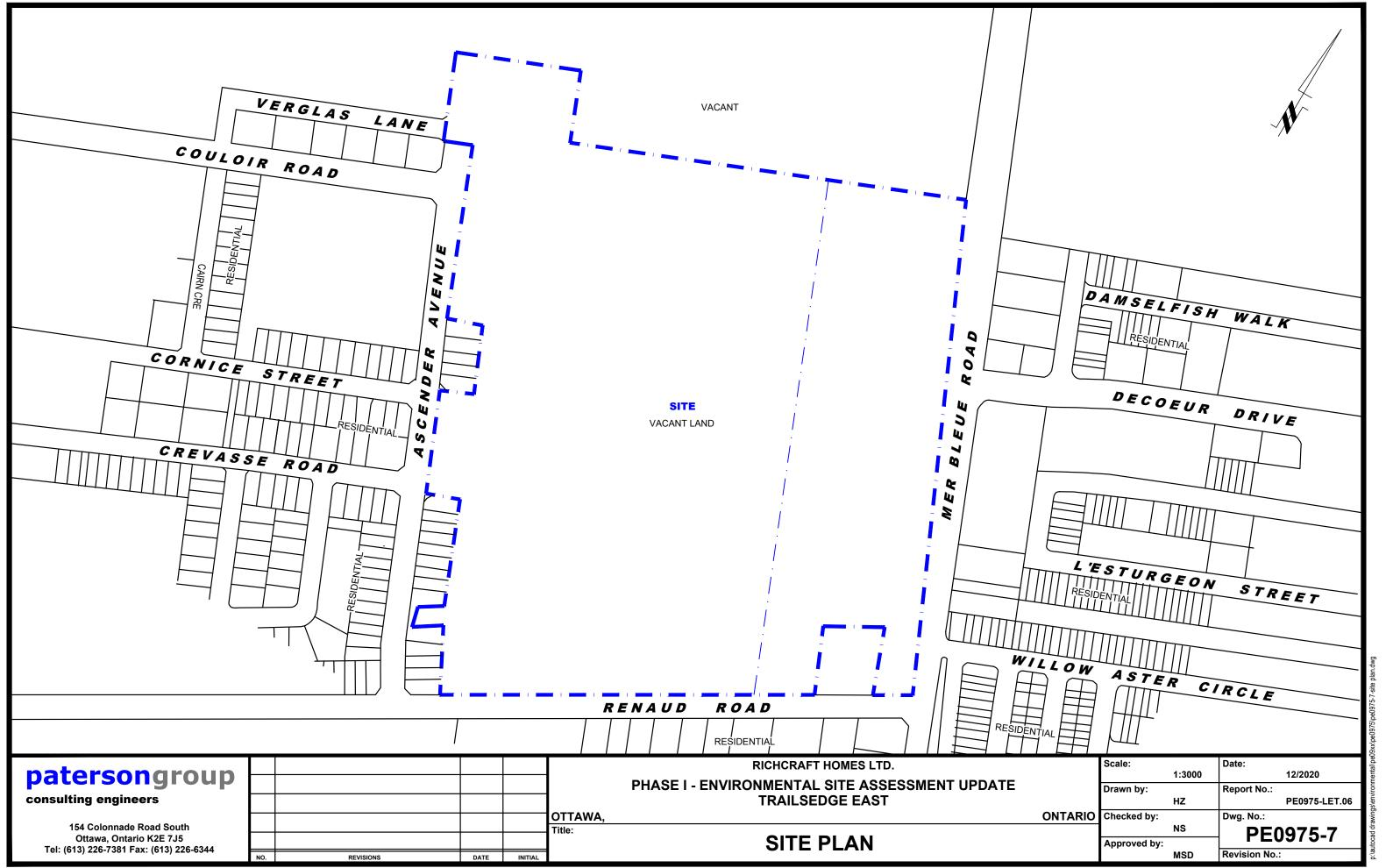
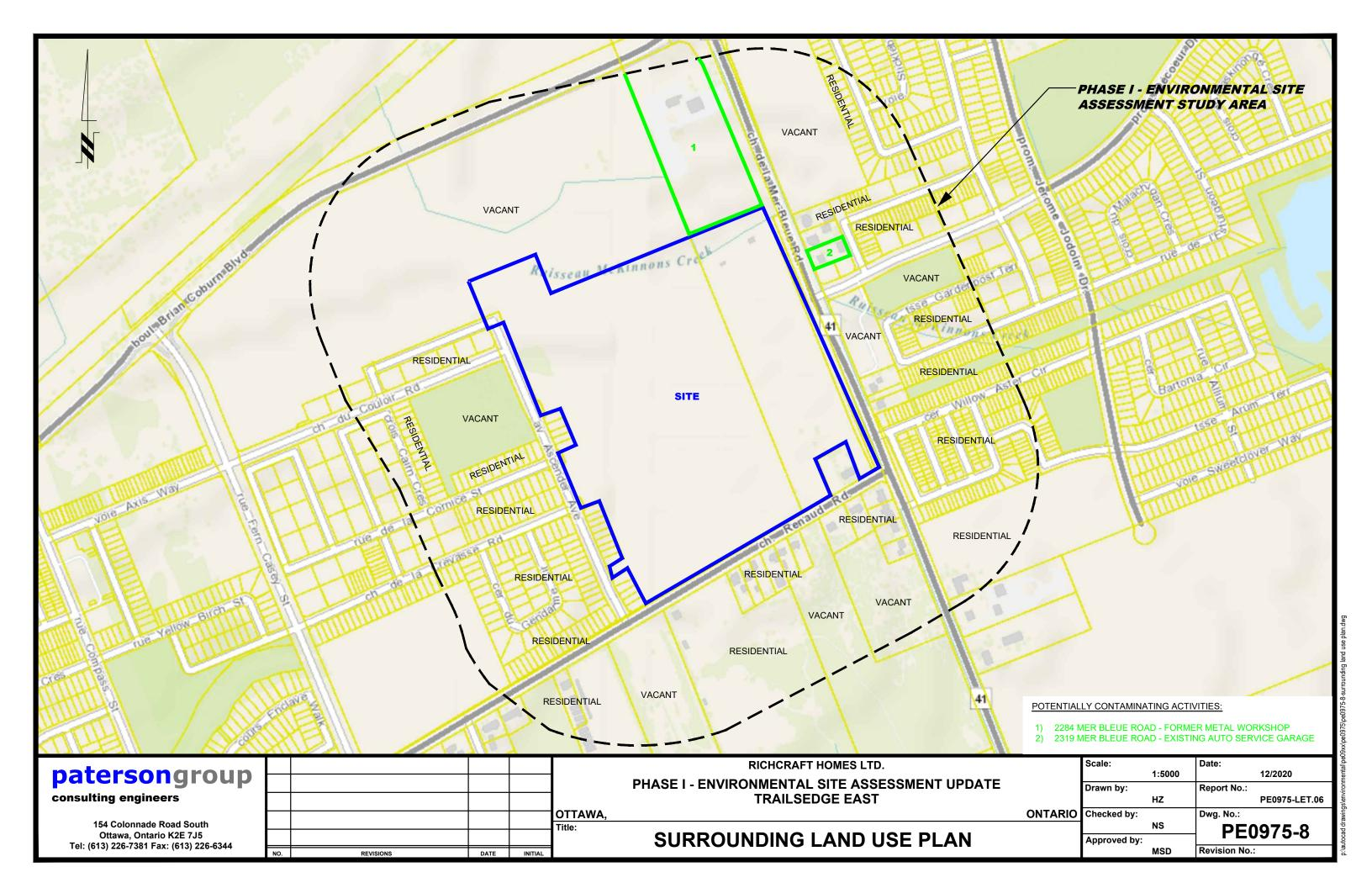


FIGURE 2 TOPOGRAPHIC MAP

patersongroup -







AERIAL PHOTOGRAPH 2018



Freedom of Information Request

This form is for requesting documents which are in the Ministry's files on environmental concerns related to properties. Please refer to the guide on completion and use of this form. Our fax no. is (416) 314-4285.

Requester Data			For Ministry Use Only		
Name, Company Name, Mailing Address and	Email Address of Requester		FOI Request No.	Date Request Received	
Nick Sullivan Paterson Group Inc. 154 Colonnade Road			Fee Paid		
Ottawa, ON K2E 7J5 Email address: nsullivan@patersong	roup.ca		□ ACCT □ CHQ □ V	ISA/MC □ CASH	
Tel. 613-226-7381 Fax 613-226-6344	Your Project/Reference No. PE0975	Signature/Print /Name of Requester Nick Sullivan	□ CNR □ ER □ NOR □ SAC □ IEB □ EAA	□ SWR □ WCR □ EMR □ SWA	
		Request Parameters	s		
		ress essential for cities, towns or regions)	'averabin of Olavesatav in the Oi	tu of Ottown	
Present Property Owner(s) and Date(s) of Own		on 3, Ottawa Front, Formerly the T	ownship of Gloucester, in the Ci	ly of Ottawa	
Richcraft Homes Ltd.					
Previous Property Owner(s) and Date(s) of Ow	vnership				
Present/Previous Tenant(s),(if applicable)					
Files older than 2 years may require		rch Parameters ere is no guarantee that records responsiv	e to your request will be located.	Specify Year(s) Requested	
Environmental concerns (General correspondence, occurrence reports, abatement				all	
Orders				all	
Spills				all	
Investigations/prosecutions	➤ Owner AND tena	nt information must be provided		all	
Waste Generator number/cla	asses			all	
	Certificate	s of Approval > Proponent infor	mation must be provided		
-		h fees in excess of \$300.00 could be orting documents are also required		-	
			SD	Specify Year(s) Requested	
air - emissions				1986-present	
water - mains, treatment, ground l	level, standpipes & elevate	ed storage, pumping stations (local & booste	er)	1986-present	
sewage - sanitary, storm, treatme	ent, stormwater, leachate &	leachate treatment & sewage pump station	ns	1986-present	
waste water - industrial discharg	ges			1986-present	
waste sites - disposal, landfill sit	es, transfer stations, proce	essing sites, incineratorsites		1986-present	
waste systems - PCB destructi	ion, mobile waste processi	ng units, haulers: sewage, non-hazardous	s & hazardous waste	1986-present	
nesticides - licenses				1986-present	

A \$5.00 non-refundable application fee, payable to the Minister of Finance, is mandatory. The cost of locating on-site and/or preparing any record is \$30.00/hour and 20 cents/page for photocopying and you will be contacted for approval for fees in excess of \$30.00.

0026 (05/02) Page 1 of 1

	Office Use O	Inly	
Application Number:	Ward Number:	Application Received: (dd/mm/yyyy):	
Client Service Centre Staff:		Fee Received: \$	



Historic Land Use Inventory

Application Form

Notice of Public Record

All information and materials required in support of your application shall be made available to the public, as indicated by Section 1.0.1 of *The Planning Act*, R.S.O. 1990, C.P.13.

Municipal Freedom of Information and Protection Act

Personal information on this form is collected under the authority the *Planning Act*, RSO 1990, c. P. 13 and will be used to process this application. Questions about this collection may be directed by mail to Manager, Business Support Services, Planning Infrastructure and Economic Development Department, 110 Laurier Avenue West, Ottawa, K1P 1J1, or by phone at (613) 580-2424, ext. 24075

		Background Ir	formation ()				
*Site Address or Location:	Southern Half of 6429 Renaud Road and Southern Half of 2284 Mer Bieue Road						
	* Mandatory Field		0897				
Applicant/Agent!	nformation:						
Name:	Paterson Group Inc.						
Mailing Address:	154 Colonnade Road South, Ottaw	a, ON, K2E 7J5					
Telephone:	613-226-7381	Email Address:	nsullivan@patersongroup.ca				
Registered Prope	Registered Property Owner Information: Same as above						
Name:	Richcraft Homes						
Mailing Address:	2280 St. Laurent Boulevard, Suite 20	01, Ottawa, ON, K1	G 4K1				
Telephone:	613-739-7111	Email Address:					

Site Details

Legal Description and PIN:	Part of Lot 2 and Lot 3, Concession 3 (Ottawa Front), Formerly the Township of Gloucester, in the City of Ottawa			
What is the land currently used for?	Site is currently vacant.			
	e:m Lot depth:m Lot area:m² area: (irregular lot) 207,000m² e have Full Municipal Services:Yes No			
	Required Fees			
	te to visit <u>the Historic Land Use Inventory</u> website Fees must be paid in full at the time of application submission.	\$125.00		
Planning Fee		\$125.00		

Submittal Requirements

The following are required to be submitted with this application:

- 1. Consent to Disclose Information: Consultants and other third parties may make requests for information on behalf of an individual or corporation. However, if the requester is not the owner of the property, the requester must provide the City of Ottawa with a 'consent to disclose information' letter, signed by the property owner. This will authorize the City of Ottawa to release any relevant information about the property or its owner(s) to the requester. Consent for disclosure is required in the event that personal information or proprietary company information is found concerning the property and its owner. All consents must clearly indicate the name of the property owner as well as the name of the requester, and must be signed and dated.
- 2. Disclaimer: Requesters must read and understand the conditions included in the attached disclaimer and submit a signed disclaimer to the City of Ottawa's Planning, Infrastructure and Economic Development Department. This disclaimer is related to the Historic Land Use Inventory and must be received by the City of Ottawa, signed and dated by the requestor, before the process can begin.
- 3. A site plan or key plan of the property, its location and particular features.
- 4. Any significant dates or time frames that you would like researched.

Disclaimer For use with HLUI Database

CITY OF OTTAWA ("the City") is the owner of the Historical Land Use Inventory ("HLUI"), a database of information on the type and location of land uses within the geographic area of Ottawa, which had or have the potential to cause contamination in soil, groundwater or surface water.

The City, in providing information from the HLUI, to Paterson Group Inc. ("the Requester") does so only under the following conditions and understanding:

- The HLUI may contain erroneous information given that such records and sources of information may be flawed. Changes in
 municipal addresses over time may have introduced error in such records and sources of information. The City is not responsible
 for any errors or omissions in the HLUI and reserves the right to change and update the HLUI without further notice. The City
 does not, however, make any commitment to update the HLUI. Accordingly, all information from the HLUI is provided on an "as
 is" basis with no representation or warranty by the City with respect to the information's accuracy or exhaustiveness in
 responding to the request.
- 2. City staff will perform a search of the HLUI based on the information given by the Requester. City staff will make every effort to be accurate, however, the City does not provide an assurance, guarantee, warranty, representation (express or implied), as to the availability, accuracy, completeness or currency of information which will be provided to the Requester. The HLUI in no way confirms the presence or absence of contamination or pollution of any kind. The information provided by the City to the Requester is provided on the assumption that it will not be relied upon by any person whatsoever. The City denies all liability to any such persons attempting to rely on any information provided from the HLUI database.
- 3. The City, its employees, servants, agents, boards, officials or contractors take no responsibility for any actions, claims, losses, liability, judgments, demands, expenses, costs, damages or harm suffered by any person whatsoever including negligence in compiling or disseminating information in the HLUI.
- 4. Copyright is reserved to the City.
- 5. Any use of the information provided from the HLUI which a third party makes, or any reliance on or decisions to be based on it, are the responsibilities of such third parties. The City, its employees, servants, agents, boards, officials or contractors accept no responsibility for any damages, if any, suffered by a third party as a result of decisions made as a result of an information search of the HLUI.
- Any use of this service by the Requestor indicates an acknowledgement, acceptance and limits of this disclaimer.
- 7. All information collected under this request and all records provided in response to this request are subject to the provisions of the Municipal Freedom of Information and Protection of Privacy Act, R.S.O. 1990, c. M.56, as amended.

Signed: N. Carran	
Dated (dd/mm/yyyy): 25/11/2020	
Per: Nick Sullivan	
(Please print name)	
Title: Environmental Scientist	
Company: Paterson Group Inc.	

patersongroup

Consulting Engineers

154 Colonnade Road South

Ottawa, Ontario

Hydrogeology

Canada, K2E 7J5

Tel: (613) 226-7381 Fax: (613) 226-6344

Geotechnical Engineering

Geological Engineering

www.patersongroup.ca

Materials Testing **Building Science** Archaeological Services

Environmental Engineering

November 25, 2020 File: PE0975-HLUI

City of Ottawa 110 Laurier Avenue West Ottawa, Ontario K1P 1J1

Subject: Authorization Letter: HLUI Search

Phase I - Environmental Site Assessment

Trails Edge: Phases 2 & 3

Ottawa, Ontario

Dear Sir or Madam,

Please consider this letter as confirmation that Paterson Group has been retained to conduct a Phase I - Environmental Site Assessment at the aforementioned property.

With this letter, the property owner authorizes the City of Ottawa and other regulatory bodies to release, to Paterson Group, information requested for the purpose of completing an environmental assessment of the property.

Name of Company/Property Owner: Richcraft Homes Ltd. Name of Representative Fairouz Wahab **Authorization of Representative** Date November 25, 2020

Nick Sullivan

From: Public Information Services <publicinformationservices@tssa.org>

Sent: November 26, 2020 8:41 AM

To: Nick Sullivan

Subject: RE: Records Search Request (PE0975)

Hello. Thank you for your request for confirmation of public information.

We confirm that there are no records in our database of any fuel storage tanks at the subject addresses.

For a further search in our archives please complete our release of public information form found at https://www.tssa.org/en/about-tssa/release-of-public-information.aspx?mid=392 and email the completed form to publicinformationservices@tssa.org along with a fee of \$56.50 (including HST) per location. The fee is payable with credit card (Visa or MasterCard).

Although TSSA believes the information provided pursuant to your request is accurate, please note that TSSA does not warrant this information in any way whatsoever.

Please refrain from sending documents to head office and only submit your requests electronically via email along with credit card payment. We are all working remotely and mailing in applications with cheques will lengthen the overall processing time.

Kind regards,

Roxana



Roxana Mashtaler | Public Information Agent

Facilities 345 Carlingview Drive Toronto, Ontario M9W 6N9

Tel: +1-416-734-3472 | Fax: +1-416-231-6183 | E-Mail: rmashtaler@tssa.org

www.tssa.org







From: Nick Sullivan <nsullivan@Patersongroup.ca>

Sent: November 25, 2020 2:43 PM

To: Public Information Services <publicinformationservices@tssa.org>

Subject: Records Search Request (PE0975)

[CAUTION]: This email originated outside the organisation.

Please do not click links or open attachments unless you recognise the source of this email and know the content is safe.

Good day,

Could you please complete a search of your records for **underground/aboveground storage tanks**, **historical spills**, **or other incidents/infractions** for the following addresses in Ottawa, Ontario:

Renaud Road: 6429, 6542, 6588, 6592, 6615;

Mer Bleue Road: 2284, 2303, 2311, 2319, 2345.

Thank you very much!

Nick Sullivan, B.Sc.

patersongroup

solution oriented engineering over 60 years serving our clients

154 Colonnade Road South Ottawa, Ontario, K2E 7J5 Tel: (613) 226-7381 Ext. 208

Cell: (613) 913-3608

This electronic message and any attached documents are intended only for the named recipients. This communication from the Technical Standards and Safety Authority may contain information that is privileged, confidential or otherwise protected from disclosure and it must not be disclosed, copied, forwarded or distributed without authorization. If you have received this message in error, please notify the sender immediately and delete the original message.



Project Property: Phase I ESA

Trail's Edge: Phase 2 & 3

Ottawa ON

Project No: PE0975

Report Type: RSC Report - Quote

Order No: 20311700170

Requested by: Paterson Group Inc.

Date Completed: November 20, 2020

Table of Contents

Table of Contents	2
Executive Summary	3
Executive Summary: Report Summary	
Executive Summary: Site Report Summary - Project Property	
Executive Summary: Site Report Summary - Surrounding Properties	7
Executive Summary: Summary By Data Source	10
Map	15
Aerial	
Topographic Map	17
Detail Report	
Unplottable Summary	73
Unplottable Report	76
Appendix: Database Descriptions	109
Definitions	118

Notice: IMPORTANT LIMITATIONS and YOUR LIABILITY

Reliance on information in Report: This report DOES NOT replace a full Phase I Environmental Site Assessment but is solely intended to be used as a database review of environmental records.

License for use of information in Report: No page of this report can be used without this cover page, this notice and the project property identifier. The information in Report(s) may not be modified or re-sold.

Your Liability for misuse: Using this Service and/or its reports in a manner contrary to this Notice or your agreement will be in breach of copyright and contract and ERIS may obtain damages for such mis-use, including damages caused to third parties, and gives ERIS the right to terminate your account, rescind your license to any previous reports and to bar you from future use of the Service.

No warranty of Accuracy or Liability for ERIS: The information contained in this report has been produced by ERIS Information Limited Partnership ("ERIS") using various sources of information, including information provided by Federal and Provincial government departments. The report applies only to the address and up to the date specified on the cover of this report, and any alterations or deviation from this description will require a new report. This report and the data contained herein does not purport to be and does not constitute a guarantee of the accuracy of the information contained herein and does not constitute a legal opinion nor medical advice. Although ERIS has endeavored to present you with information that is accurate, ERIS disclaims, any and all liability for any errors, omissions, or inaccuracies in such information and data, whether attributable to inadvertence, negligence or otherwise, and for any consequences arising therefrom. Liability on the part of ERIS is limited to the monetary value paid for this report.

Trademark and Copyright: You may not use the ERIS trademarks or attribute any work to ERIS other than as outlined above. This Service and Report (s) are protected by copyright owned by ERIS Information Limited Partnership. Copyright in data used in the Service or Report(s) (the "Data") is owned by ERIS or its licensors. The Service, Report(s) and Data may not be copied or reproduced in whole or in any substantial part without prior written consent of ERIS.

Executive Summary

_			
$\nu r \cap$	nortv	Intorn	nation:
	DELLA	1111011	nauvn.

Project Property: Phase I ESA

Trail's Edge: Phase 2 & 3 Ottawa ON

Project No: PE0975

Order Information:

Order No: 20311700170

Date Requested: November 17, 2020

Requested by: Paterson Group Inc.

Report Type: RSC Report - Quote

Historical/Products:

Topographic Map RSC Maps

Executive Summary: Report Summary

Database	Name	Searched	Project Property	Boundary to 0.30km	Total
AAGR	Abandoned Aggregate Inventory	Υ	0	0	0
AGR	Aggregate Inventory	Υ	0	0	0
AMIS	Abandoned Mine Information System	Υ	0	0	0
ANDR	Anderson's Waste Disposal Sites	Υ	0	0	0
AST	Aboveground Storage Tanks	Y	0	0	0
AUWR	Automobile Wrecking & Supplies	Υ	0	0	0
BORE	Borehole	Υ	0	7	7
CA	Certificates of Approval	Υ	0	1	1
CDRY	Dry Cleaning Facilities	Y	0	0	0
CFOT	Commercial Fuel Oil Tanks	Υ	0	0	0
CHEM	Chemical Manufacturers and Distributors	Υ	0	0	0
CHM	Chemical Register	Y	0	0	0
CNG	Compressed Natural Gas Stations	Υ	0	0	0
COAL	Inventory of Coal Gasification Plants and Coal Tar Sites	Υ	0	0	0
CONV	Compliance and Convictions	Υ	0	0	0
CPU	Certificates of Property Use	Y	0	0	0
DRL	Drill Hole Database	Υ	0	0	0
DTNK	Delisted Fuel Tanks	Υ	0	0	0
EASR	Environmental Activity and Sector Registry	Υ	0	0	0
EBR	Environmental Registry	Υ	0	0	0
ECA	Environmental Compliance Approval	Υ	0	3	3
EEM	Environmental Effects Monitoring	Y	0	0	0
EHS	ERIS Historical Searches	Y	0	5	5
EIIS	Environmental Issues Inventory System	Υ	0	0	0
EMHE	Emergency Management Historical Event	Υ	0	0	0
EPAR	Environmental Penalty Annual Report	Υ	0	0	0
EXP	List of Expired Fuels Safety Facilities	Υ	0	0	0
FCON	Federal Convictions	Υ	0	0	0
FCS	Contaminated Sites on Federal Land	Υ	0	0	0
FOFT	Fisheries & Oceans Fuel Tanks	Υ	0	0	0
FRST	Federal Identification Registry for Storage Tank Systems (FIRSTS)	Y	0	0	0
FST	Fuel Storage Tank	Y	0	0	0
FSTH	Fuel Storage Tank - Historic	Y	0	0	0
GEN	Ontario Regulation 347 Waste Generators Summary	Y	0	1	1
GHG	Greenhouse Gas Emissions from Large Facilities	Y	0	0	0
HINC	TSSA Historic Incidents	Y	0	0	0

Database	Name	Searched	Project Property	Boundary to 0.30km	Total
IAFT	Indian & Northern Affairs Fuel Tanks	Y	0	0	0
INC	Fuel Oil Spills and Leaks	Y	0	0	0
LIMO	Landfill Inventory Management Ontario	Y	0	0	0
MINE	Canadian Mine Locations	Y	0	0	0
MNR	Mineral Occurrences	Y	0	0	0
NATE	National Analysis of Trends in Emergencies System	Y	0	0	0
NCPL	(NATES) Non-Compliance Reports	Y	0	0	0
NDFT	National Defense & Canadian Forces Fuel Tanks	Y	0	0	0
NDSP	National Defense & Canadian Forces Spills	Υ	0	0	0
NDWD	National Defence & Canadian Forces Waste Disposal	Y	0	0	0
NEBI	Sites National Energy Board Pipeline Incidents	Y	0	0	0
NEBP	National Energy Board Wells	Y	0	0	0
NEES	National Environmental Emergencies System (NEES)	Y	0	0	0
NPCB	National PCB Inventory	Υ	0	0	0
NPRI	National Pollutant Release Inventory	Υ	0	0	0
OGWE	Oil and Gas Wells	Υ	0	0	0
OOGW	Ontario Oil and Gas Wells	Υ	0	0	0
OPCB	Inventory of PCB Storage Sites	Y	0	0	0
ORD	Orders	Y	0	0	0
PAP	Canadian Pulp and Paper	Y	0	0	0
PCFT	Parks Canada Fuel Storage Tanks	Y	0	0	0
PES	Pesticide Register	Υ	0	0	0
PINC	Pipeline Incidents	Υ	0	0	0
PRT	Private and Retail Fuel Storage Tanks	Y	0	0	0
PTTW	Permit to Take Water	Y	1	2	3
REC	Ontario Regulation 347 Waste Receivers Summary	Y	0	0	0
RSC	Record of Site Condition	Y	0	0	0
RST	Retail Fuel Storage Tanks	Y	0	0	0
SCT	Scott's Manufacturing Directory	Y	0	0	0
SPL	Ontario Spills	Y	0	0	0
SRDS	Wastewater Discharger Registration Database	Υ	0	0	0
TANK	Anderson's Storage Tanks	Υ	0	0	0
TCFT	Transport Canada Fuel Storage Tanks	Υ	0	0	0
VAR	Variances for Abandonment of Underground Storage Tanks	Y	0	0	0
WDS	Waste Disposal Sites - MOE CA Inventory	Y	0	0	0
WDSH	Waste Disposal Sites - MOE 1991 Historical Approval Inventory	Y	0	0	0
WWIS	Water Well Information System	Y	0	15	15
	- -	Total:	1	34	35

Executive Summary: Site Report Summary - Project Property

Map Key	DB	Company/Site Name	Address	Dir/Dist (m)	Elev diff (m)	Page Number
1	PTTW	Richcraft Homes Limited	ON	S/0.0	0.12	<u>18</u>

Executive Summary: Site Report Summary - Surrounding Properties

Map Key	DB	Company/Site Name	Address	Dir/Dist (m)	Elev Diff (m)	Page Number
<u>2</u>	EHS		6615 Renaud Road Navan ON K4B 1H9	ESE/6.9	1.04	<u>18</u>
<u>3</u>	CA	KIDDY KARS ORLEANS	2356 MER BLEU,ORLEANS,PT.LOT 1 GLOUCESTER CITY ON K4A 3T8	E/7.9	0.56	<u>18</u>
<u>4</u>	WWIS		lot 1 con 4 ON <i>Well ID:</i> 1501500	SSE/29.6	1.20	<u>19</u>
<u>5</u>	BORE		ON	SSE/30.4	1.91	<u>21</u>
<u>6</u>	WWIS		lot 1 con 4 ON <i>Well ID:</i> 1501514	SSE/30.5	1.91	<u>23</u>
<u>7</u>	EHS		Navan, Renaud, and Mer Bleue Roads Ottawa ON	WSW/32.0	-0.78	<u>25</u>
<u>8</u>	BORE		ON	E/34.5	-0.58	<u>25</u>
9	WWIS		2319 MERBLEUE ROAD lot 3 con 1 CUMBERLAND ON Well ID: 1536382	NE/34.6	-0.95	<u>27</u>
<u>10</u>	WWIS		lot 4 con 11 ON <i>Well ID</i> : 1512858	E/37.2	0.72	33
<u>11</u>	wwis		lot 1 con 4 ON <i>Well ID:</i> 1501510	ESE/38.8	2.00	<u>36</u>
<u>12</u>	WWIS		lot 3 con 11 ON <i>Well ID</i> : 1512855	NNE/39.3	-0.01	38
<u>13</u>	BORE		ON	NNE/39.4	-0.01	<u>40</u>

Map Key	DB	Company/Site Name	Address	Dir/Dist (m)	Elev Diff (m)	Page Number
14	wwis		lot 3 con 11 ON <i>Well ID</i> : 1519531	NNE/45.2	-0.35	41
<u>15</u>	BORE		ON	NE/57.8	-1.03	<u>44</u>
<u>16</u>	wwis		lot 1 con 4 ON <i>Well ID</i> : 1501509	ESE/90.6	1.60	<u>45</u>
<u>17</u>	PTTW	Minto Communities Inc.	6211-6429 Renaud Road and 3828 Innes Road, Ottawa CITY OF OTTAWA ON	W/99.0	-1.95	<u>47</u>
<u>17</u>	ECA	Richcraft Homes Ltd.	6429 Renaud Rd Part of Lots 2 and 3, Concession 3 (Ottawa Front) Ottawa ON K1G 4K1	W/99.0	-1.95	<u>48</u>
18	PTTW	Mattamy (Mer Bleue) Limited	2405 Mer Bleue Rd, Ottawa, City 2496 Tenth Line Rd, Ottawa, City CITY OF OTTAWA ON	ESE/101.0	1.86	<u>48</u>
<u>18</u>	ECA	Mattamy (Mer Bleue) Limited	2405 Mer Bleue Rd Lots 3/4, Concession 11 Ottawa ON K2K 2M5	ESE/101.0	1.86	<u>49</u>
<u>19</u>	EHS		2388 Mer Bleue Road Ottawa ON	ESE/104.2	1.73	<u>49</u>
<u>20</u>	BORE		ON	SSW/111.1	-0.88	<u>49</u>
<u>21</u>	wwis		lot 2 con 4 ON <i>Well ID:</i> 1501515	SSW/111.2	-0.88	<u>50</u>
<u>22</u>	WWIS		lot 1 con 4 ON <i>Well ID</i> : 1501511	ESE/131.5	1.73	<u>53</u>
<u>23</u>	wwis		lot 1 con 4 ON <i>Well ID</i> : 1501502	ESE/151.0	1.86	<u>55</u>

Map Key	DB	Company/Site Name	Address	Dir/Dist (m)	Elev Diff (m)	Page Number
<u>24</u>	BORE		ON	ESE/168.7	1.73	<u>58</u>
<u>25</u>	wwis		lot 1 con 4 ON <i>Well ID</i> : 1501513	ESE/168.8	1.73	<u>59</u>
<u>26</u>	WWIS		lot 1 con 4 ON <i>Well ID:</i> 1501503	ESE/182.1	1.87	<u>62</u>
<u>27</u>	EHS		2401-2419 Mer Bleue Ottawa ON	ESE/255.0	1.19	<u>64</u>
<u>28</u>	EHS		Renaud Road Ottawa ON	SW/267.3	-2.51	<u>64</u>
<u>29</u>	BORE		ON	SE/279.4	1.87	<u>64</u>
<u>30</u>	wwis		lot 1 con 4 ON <i>Well ID:</i> 1501501	SE/279.5	1.87	<u>66</u>
<u>31</u>	GEN	Franick Road Services Inc	2419 Mer Bleu Road Ottawa ON K4A 3V9	ESE/286.0	1.88	<u>69</u>
<u>32</u>	ECA	City of Ottawa	Mer Bleue Rd and Brian Coburn Blvd. Ottawa ON K2G 6J8	N/290.4	1.35	<u>69</u>
<u>33</u>	wwis		lot 4 con 11 ON <i>Well ID</i> : 1512413	ESE/293.2	1.88	<u>69</u>

Executive Summary: Summary By Data Source

BORE - Borehole

A search of the BORE database, dated 1875-Jul 2018 has found that there are 7 BORE site(s) within approximately 0.30 kilometers of the project property.

Site	Address	Distance (m)	Map Key
	ON	30.4	<u>5</u>
	ON	34.5	<u>8</u>
	ON	39.4	<u>13</u>
	ON	57.8	<u>15</u>
	ON	111.1	<u>20</u>
	ON	168.7	<u>24</u>
	ON	279.4	<u>29</u>

CA - Certificates of Approval

A search of the CA database, dated 1985-Oct 30, 2011* has found that there are 1 CA site(s) within approximately 0.30 kilometers of the project property.

<u>Site</u>	<u>Address</u>	Distance (m)	Map Key
KIDDY KARS ORLEANS	2356 MER BLEU,ORLEANS,PT.LOT 1 GLOUCESTER CITY ON K4A 3T8	7.9	<u>3</u>

Site Address Distance (m) Map Key

ECA - Environmental Compliance Approval

A search of the ECA database, dated Oct 2011-Oct 31, 2020 has found that there are 3 ECA site(s) within approximately 0.30 kilometers of the project property.

<u>Site</u>	<u>Address</u>	Distance (m)	Map Key
Richcraft Homes Ltd.	6429 Renaud Rd Part of Lots 2 and 3, Concession 3 (Ottawa Front) Ottawa ON K1G 4K1	99.0	<u>17</u>
Mattamy (Mer Bleue) Limited	2405 Mer Bleue Rd Lots 3/4, Concession 11 Ottawa ON K2K 2M5	101.0	<u>18</u>
City of Ottawa	Mer Bleue Rd and Brian Coburn Blvd. Ottawa ON K2G 6J8	290.4	<u>32</u>

EHS - ERIS Historical Searches

A search of the EHS database, dated 1999-Jul 31, 2020 has found that there are 5 EHS site(s) within approximately 0.30 kilometers of the project property.

<u>Site</u>	Address 6615 Renaud Road Navan ON K4B 1H9	Distance (m) 6.9	Map Key 2
	Navan, Renaud, and Mer Bleue Roads Ottawa ON	32.0	<u>7</u>
	2388 Mer Bleue Road Ottawa ON	104.2	<u>19</u>
	2401-2419 Mer Bleue Ottawa ON	255.0	<u>27</u>
	Renaud Road Ottawa ON	267.3	<u>28</u>

Site Address Distance (m) Map Key

GEN - Ontario Regulation 347 Waste Generators Summary

A search of the GEN database, dated 1986-Jul 31, 2020 has found that there are 1 GEN site(s) within approximately 0.30 kilometers of the project property.

<u>Site</u>	<u>Address</u>	Distance (m)	Map Key
Franick Road Services Inc	2419 Mer Bleu Road Ottawa ON K4A 3V9	286.0	<u>31</u>

PTTW - Permit to Take Water

A search of the PTTW database, dated 1994-Sep 30, 2020 has found that there are 3 PTTW site(s) within approximately 0.30 kilometers of the project property.

Site Richcraft Homes Limited	<u>Address</u> ON	Distance (m) 0.0	Map Key 1
Minto Communities Inc.	6211-6429 Renaud Road and 3828 Innes Road, Ottawa CITY OF OTTAWA ON	99.0	<u>17</u>
Mattamy (Mer Bleue) Limited	2405 Mer Bleue Rd, Ottawa, City 2496 Tenth Line Rd, Ottawa, City CITY OF OTTAWA ON	101.0	<u>18</u>

WWIS - Water Well Information System

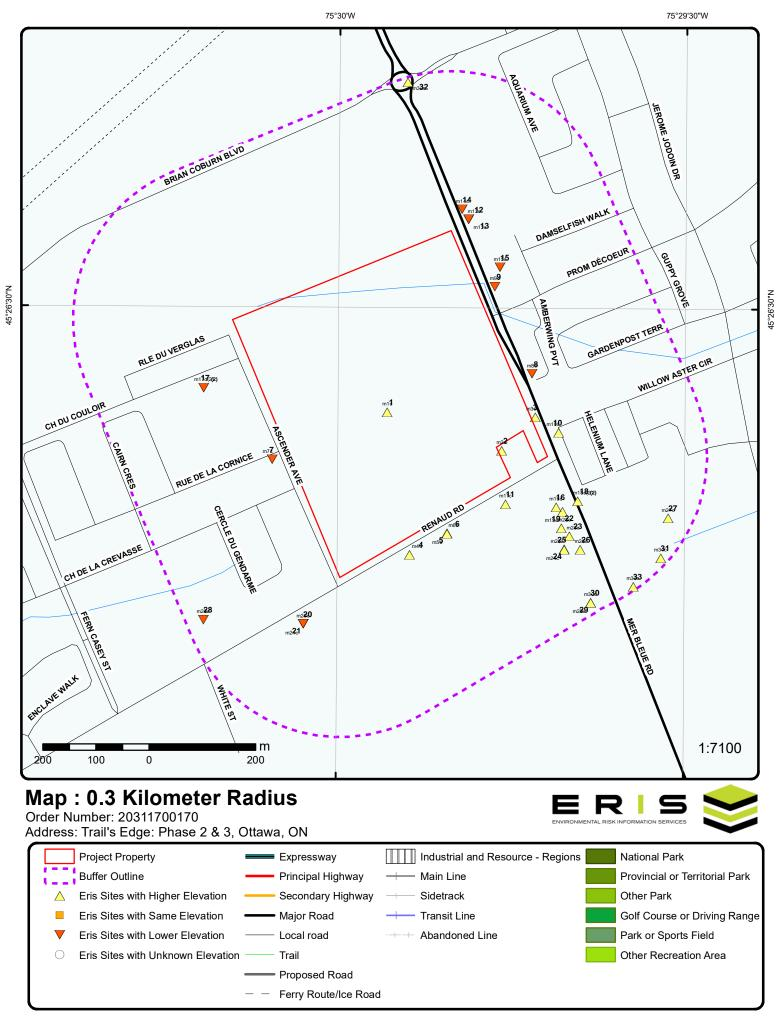
A search of the WWIS database, dated Apr 30, 2020 has found that there are 15 WWIS site(s) within approximately 0.30 kilometers of the project property.

<u>Site</u>	<u>Address</u>	Distance (m)	Map Key
	lot 1 con 4 ON	29.6	<u>4</u>
	Well ID: 1501500		
	lot 1 con 4 ON	30.5	<u>6</u>

<u>Site</u>

<u>Address</u>	Distance (m)	Map Key
Well ID: 1501514		
2319 MERBLEUE ROAD lot 3 con 1 CUMBERLAND ON	34.6	<u>9</u>
Well ID: 1536382		
lot 4 con 11 ON	37.2	<u>10</u>
Well ID: 1512858		
lot 1 con 4 ON	38.8	<u>11</u>
Well ID: 1501510		
lot 3 con 11 ON	39.3	<u>12</u>
Well ID: 1512855		
lot 3 con 11 ON	45.2	<u>14</u>
Well ID: 1519531		
lot 1 con 4 ON	90.6	<u>16</u>
Well ID: 1501509		
lot 2 con 4 ON	111.2	<u>21</u>
Well ID: 1501515		
lot 1 con 4 ON	131.5	<u>22</u>
Well ID: 1501511		
lot 1 con 4 ON	151.0	<u>23</u>
Well ID: 1501502		
lot 1 con 4 ON	168.8	<u>25</u>
Well ID: 1501513		
lot 1 con 4 ON	182.1	<u>26</u>
Well ID: 1501503		

<u>Site</u>	<u>Address</u>	Distance (m)	<u>Map Key</u>	
	lot 1 con 4 ON	279.5	<u>30</u>	
	Well ID : 1501501			
	lot 4 con 11 ON	293.2	<u>33</u>	
	Well ID: 1512413			



Source: © 2015 DMTI Spatial Inc.

Aerial Year: 2015

Address: Trail's Edge: Phase 2 & 3, Ottawa, ON

Source: ESRI World Imagery

Order Number: 20311700170

Topographic Map

Address: Trail's Edge: Phase 2 & 3, ON

Source: ESRI World Topographic Map

Order Number: 20311700170



© ERIS Information Limited Partnership

Detail Report

Map Key	Number Records		Elev/Diff n) (m)	Site	DE
1	1 of 1	S/0.0	88.1 / 0.12	Richcraft Homes Lim	ited PTTV
				ON	
EBR Regist	f No:	013-1804 7878-ASRLU7		Decision Posted: Exception Posted: Section:	August 24, 2020 Section 34
Notice Type Notice Stag		Instrument Decision		Act 1:	Ontario Water Resources Act, R.S.O. 1990
Notice Date Proposal Da		November 08, 2017		Act 2: Site Location Map:	Ontario Water Resources Act 45.439898,-75.498803
Year: Instrument 1	Гуре:	2017 Permit to take wa	ater		
Off Instrume Posted By:	ent Name:		Vater (OWRA s. 34) nvironment, Conserv	ration and Parks	
Company Na Site Address Location Otl	s:				
Proponent N	lame:	Richcraft Homes			
Proponent A	Address:	Richcraft Homes 2280 St. Laurent Suite 201 Ottawa, ON K1G 4K1			
Comment Pe URL:	eriod:		17 - December 8, 20 o.ca/notice/013-1804	17 (30 days) Closed	
Site Location	n Details:				
6429 Renaud Ottawa	I Road				
and 2284 Mer Ble Ottawa	eue Road				
2	1 of 1	ESE/6.9	89.0 / 1.04	6615 Renaud Road	
=				Navan ON K4B 1H9	EHS
Order No: Status: Report Type Report Date. Date Receive Previous Sit	: ed:	20190709134 C Standard Report 11-JUL-19 09-JUL-19		Nearest Intersection: Municipality: Client Prov/State: Search Radius (km): X: Y:	NY .25 -75.496047 45.439256
Lot/Building					

88.6 / 0.56

KIDDY KARS ORLEANS

2356 MER BLEU,ORLEANS,PT.LOT 1 GLOUCESTER CITY ON K4A 3T8 CA

Order No: 20311700170

E/7.9

3

1 of 1

Certificate #:8-4129-96-Application Year:96Issue Date:7/9/1996Approval Type:Industrial airStatus:Cancelled

Application Type: Client Name: Client Address: Client City: Client Postal Code: Project Description:

COMMERCIAL KITCHEN EXHAUST HOOD

Contaminants: Emission Control:

4 1 of 1 SSE/29.6 89.2 / 1.20 lot 1 con 4 WWIS

Well ID: 1501500 Data Entry Status:

Construction Date: Data Src:

Primary Water Use:DomesticDate Received:3/7/1961Sec. Water Use:0Selected Flag:Yes

Final Well Status: Water Supply

Water Type: Contractor: 1802

Casing Material: Form Version: 1

Audit No: Owner:
Tag: Street Name:

Construction Method: County: OTTAWA

Elevation (m):Municipality:GLOUCESTER TOWNSHIPElevation Reliability:Site Info:

 Depth to Bedrock:
 Lot:
 001

 Well Depth:
 Concession:
 04

 Overburden/Bedrock:
 Concession Name:
 OF

Pump Rate: Easting NAD83:
Static Water Level: Northing NAD83:

Flowing (Y/N): Zone:

Flow Rate: UTM Reliability: Clear/Cloudy:

PDF URL (Map): https://d2khazk8e83rdv.cloudfront.net/moe_mapping/downloads/2Water/Wells_pdfs/150\1501500.pdf

Bore Hole Information

Bore Hole ID: 10023543 **Elevation:** 88.253936

DP2BR: Elevrc: Spatial Status: Zone:

 Spatial Status:
 Zone:
 18

 Code OB:
 0
 East83:
 461030.8

 Code OB Desc:
 Overburden
 North83:
 5031672

 Open Hole:
 Org CS:

 Cluster Kind:
 UTMRC:
 5

Cluster Kind: UTMRC: 5

Date Completed: 3/2/1961 UTMRC Desc: margin of error: 100 m - 300 m

Order No: 20311700170

Remarks: Location Method: p5

Elevrc Desc:
Location Source Date:

Improvement Location Source:
Improvement Location Method:

Improvement Location Method:
Source Revision Comment:
Supplier Comment:

Overburden and Bedrock Materials Interval

Formation ID: 930992000

Layer: 2

Color:

General Color:

Mat1: 11
Most Common Material: GRAVEL

Mat2: 09

Mat2 Desc: MEDIUM SAND

Mat3:

Mat3 Desc:

Formation Top Depth: 80
Formation End Depth: 110
Formation End Depth UOM: ft

Overburden and Bedrock

Materials Interval

Formation ID: 930992001

Layer: 3

Color:

General Color:

Mat1: 11
Most Common Material: GF

GRAVEL

Mat2: Mat2 Desc: Mat3: Mat3 Desc:

Formation Top Depth: 110
Formation End Depth: 126
Formation End Depth UOM: ft

Overburden and Bedrock

Materials Interval

Formation ID: 930991999

 Layer:
 1

 Color:
 3

 General Color:
 BLUE

 Mat1:
 05

 Most Common Material:
 CLAY

Mat2: Mat2 Desc: Mat3: Mat3 Desc:

Formation Top Depth: 0
Formation End Depth: 80
Formation End Depth UOM: ft

Method of Construction & Well

<u>Use</u>

Method Construction ID: 961501500

Method Construction Code:

Method Construction: Diamond

Other Method Construction:

Pipe Information

Pipe ID: 10572113

Casing No:

Comment: Alt Name:

Construction Record - Casing

930039954 Casing ID:

Layer: Material: STEEL Open Hole or Material:

Depth From:

125 Depth To: Casing Diameter: 3 Casing Diameter UOM: inch Casing Depth UOM: ft

Construction Record - Casing

930039955 Casing ID:

Layer:

Material:

Open Hole or Material:

Depth From:

Depth To: 126 Casing Diameter: 3 Casing Diameter UOM: inch Casing Depth UOM: ft

Results of Well Yield Testing

Pump Test ID: 991501500

Pump Set At: Static Level: 2 Final Level After Pumping: 20 20 Recommended Pump Depth: Pumping Rate: 6

Flowing Rate:

Recommended Pump Rate: 6 Levels UOM: **GPM** Rate UOM:

Water State After Test Code: 1

Water State After Test: **CLEAR** Pumping Test Method: Pumping Duration HR: Pumping Duration MIN: 0 No Flowing:

Water Details

Water ID: 933454210

Layer: 1 Kind Code:

FRESH Kind: Water Found Depth: 125 Water Found Depth UOM: ft

1 of 1 SSE/30.4 89.9 / 1.91 5

BORE ON

Order No: 20311700170

Inclin FLG: Borehole ID: 616274 No

OGF ID: 215517063 SP Status: Initial Entry Status: Surv Elev: No Borehole Piezometer: Type: No

Lot:

Use: Primary Name: SEP-1966 Completion Date: Municipality:

Static Water Level:

Elev/Diff Site DΒ Map Key Number of Direction/ Records Distance (m) (m)

Primary Water Use: Sec. Water Use:

Total Depth m: 35.1

Ground Surface Depth Ref:

Depth Elev: Drill Method:

Orig Ground Elev m: 87.8

Elev Reliabil Note:

DEM Ground Elev m: 88.2

Concession: Location D: Survey D: Comments:

Township:

Latitude DD: 45.43785 Longitude DD: -75.497351

UTM Zone: 18 Easting: 461101 5031712 Northing:

Location Accuracy:

Accuracy: Not Applicable

Borehole Geology Stratum

Geology Stratum ID: 218403528 Top Depth: 0 Bottom Depth: 27.4 Material Color: Blue Material 1: Clay

Material 2: Material 3: Material 4:

Gsc Material Description:

CLAY. BLUE. Stratum Description:

Geology Stratum ID: 218403529 Top Depth: 27.4 **Bottom Depth:** 29 Material Color: Grey Material 1: Sand

Material 2: Material 3: Material 4:

Gsc Material Description:

SAND, GREY, Stratum Description:

218403530 Geology Stratum ID: Top Depth: 29 **Bottom Depth:** 35.1 Material Color: Dark Material 1: Limestone Material 2.

Material 3: Material 4: Gsc Material Description: Mat Consistency:

Material Moisture: Material Texture: Non Geo Mat Type: Geologic Formation: Geologic Group: Geologic Period: Depositional Gen:

Mat Consistency: Material Moisture: Material Texture: Non Geo Mat Type: Geologic Formation: Geologic Group: Geologic Period: Depositional Gen:

Mat Consistency: Material Moisture: Material Texture: Non Geo Mat Type: Geologic Formation: Geologic Group: Geologic Period: Depositional Gen:

Order No: 20311700170

Stratum Description: LIMESTONE. GREY. 00115 00089OCITY = 5000. BEDROCK. SEISMIC VELOCITY = 13000. K. DARK **Note:

Many records provided by the department have a truncated [Stratum Description] field.

<u>Source</u>

Source Type: **Data Survey** Source Appl: Spatial/Tabular

Source Orig: Geological Survey of Canada Source Iden: Source Date: 1956-1972 Scale or Res: Varies Confidence: Horizontal: NAD27

Observatio: Verticalda: Mean Average Sea Level

Source Name: Urban Geology Automated Information System (UGAIS) File: OTTAWA2.txt RecordID: 08782 NTS_Sheet: Source Details:

Confiden 1:

Source List

Number of Direction/ Elev/Diff Site DΒ Map Key

Records Distance (m) (m)

Source Identifier: NAD27 Horizontal Datum:

Source Type: Data Survey Vertical Datum: Mean Average Sea Level Source Date: 1956-1972 Universal Transverse Mercator Projection Name:

Scale or Resolution: Varies

Source Name: Urban Geology Automated Information System (UGAIS) Geological Survey of Canada Source Originators:

6 1 of 1 SSE/30.5 89.9 / 1.91 lot 1 con 4 **WWIS** ON

Well ID: 1501514 Data Entry Status:

Construction Date: Data Src: 7

Primary Water Use: **Domestic** 12/14/1966 Date Received:

Sec. Water Use: Selected Flag: Yes

Final Well Status: Water Supply Abandonment Rec: Water Type: 1504 Contractor: Casing Material: Form Version:

Audit No: Owner: Tag: Street Name:

Construction Method: County: **OTTAWA**

GLOUCESTER TOWNSHIP Municipality: Elevation (m): Elevation Reliability: Site Info:

Depth to Bedrock: 001 Lot:

Well Depth: Concession: 04 OF Overburden/Bedrock: Concession Name:

Pump Rate: Easting NAD83: Static Water Level: Northing NAD83: Zone:

Flowing (Y/N): UTM Reliability: Flow Rate:

Clear/Cloudy:

PDF URL (Map): https://d2khazk8e83rdv.cloudfront.net/moe_mapping/downloads/2Water/Wells_pdfs/150\1501514.pdf

Bore Hole Information

Bore Hole ID: 10023557 88.215263 Elevation:

DP2BR: 95 Elevrc:

Spatial Status: Zone: 18 Code OB: East83: 461100.8 Code OB Desc: **Bedrock** North83: 5031712

Open Hole: Org CS: Cluster Kind: **UTMRC**:

Date Completed: 9/13/1966 **UTMRC Desc:** margin of error: 100 m - 300 m

Order No: 20311700170

Remarks: Location Method: Elevrc Desc:

Location Source Date: Improvement Location Source:

Improvement Location Method: Source Revision Comment: Supplier Comment:

Overburden and Bedrock

Materials Interval

Formation ID: 930992039

Layer: Color: 3 **BLUE** General Color: 05 Mat1: Most Common Material: CLAY

Mat2: Mat2 Desc: Mat3:

Mat3 Desc:

Formation Top Depth: 0
Formation End Depth: 90
Formation End Depth UOM: ft

Overburden and Bedrock

Materials Interval

 Formation ID:
 930992040

 Layer:
 2

 Color:
 2

 General Color:
 GREY

 Mat1:
 07

Most Common Material: QUICKSAND

Mat2: Mat2 Desc: Mat3: Mat3 Desc:

Formation Top Depth: 90
Formation End Depth: 95
Formation End Depth UOM: ft

Overburden and Bedrock

Materials Interval

 Formation ID:
 930992041

 Layer:
 3

 Color:
 2

 General Color:
 GREY

 Mat1:
 15

 Most Common Material:
 LIMESTONE

Mat2: Mat2 Desc: Mat3: Mat3 Desc:

Mat3 Desc:
Formation Top Depth: 95
Formation End Double: 115

Formation End Depth: 115
Formation End Depth UOM: ft

Method of Construction & Well

Use

Method Construction ID:961501514Method Construction Code:1

Method Construction: Cable Tool

Other Method Construction:

Pipe Information

 Pipe ID:
 10572127

 Casing No:
 1

Comment: Alt Name:

Construction Record - Casing

Casing ID: 930039974

Layer: 1
Material: 1
Open Hole or Material: STEEL

Depth From:

Depth To: 100

Casing Diameter:2Casing Diameter UOM:inchCasing Depth UOM:ft

Construction Record - Casing

 Casing ID:
 930039975

 Layer:
 2

Material: 4

Open Hole or Material: OPEN HOLE

Depth From:

Depth To:115Casing Diameter:2Casing Diameter UOM:inchCasing Depth UOM:ft

Results of Well Yield Testing

Pump Test ID: 991501514

Pump Set At:

Static Level:6Final Level After Pumping:20Recommended Pump Depth:25Pumping Rate:8

Flowing Rate:

Recommended Pump Rate: 6
Levels UOM: ft
Rate UOM: GPM
Water State After Test Code: 1
Water State After Test: CLEAR
Pumping Test Method: 1
Pumping Duration HR: 2

Pumping Duration HR: 2
Pumping Duration MIN: 0
Flowing: No

Water Details

7

Water ID: 933454224

 Layer:
 1

 Kind Code:
 1

 Kind:
 FRESH

 Water Found Depth:
 115

 Water Found Depth UOM:
 ft

Order No: 20070419014

Status: C

Report Type: CAN - Custom Report

Report Date: 4/27/2007 **Date Received:** 4/19/2007

1 of 1

Previous Site Name: Lot/Building Size: Additional Info Ordered: Navan, Renaud, and Mer Bleue Roads

EHS

Order No: 20311700170

Ottawa ON

Nearest Intersection: Municipality: Client Prov/State:

Search Radius (km): 0.25 **X:** -75.5015

X: -75.50156 **Y:** 45.439086

8 1 of 1 E/34.5 87.4/-0.58
ON
BORE

Borehole ID: 616280 Inclin FLG: No

OGF ID: 215517069 SP Status: Initial Entry

87.2 / -0.78

WSW/32.0

Status:Surv Elev:NoType:BoreholePiezometer:No

Use: Primary Name: Completion Date: JUL-1964 Municipality:

Completion Date: JUL-1964 Municipality:
Static Water Level: 3.0 Lot:
Primary Water Use: Township:
Sec. Water Use: Latitude DD:

 Sec. Water Use:
 Latitude DD:
 45.440559

 Total Depth m:
 -999
 Longitude DD:
 -75.495329

 Depth Ref:
 Ground Surface
 UTM Zone:
 18

 Depth Elev:
 Easting:
 461261

 Drill Method:
 Northing:
 5032012

Drill Method:Northing:Orig Ground Elev m:86.9Location Accuracy:

Elev Reliabil Note: Accuracy: Not Applicable

DEM Ground Elev m: 87.8

Concession: Location D: Survey D: Comments:

Borehole Geology Stratum

Geology Stratum ID:218403546Mat Consistency:Top Depth:22.9Material Moisture:Bottom Depth:Material Texture:Material Color:Non Geo Mat Type:Material 1:GravelGeologic Formation:

Material 1:GravelGeologic FormationMaterial 2:Geologic Group:Material 3:Geologic Period:Material 4:Depositional Gen:

Gsc Material Description:

Stratum Description: GRAVEL. WATER STABLE AT 275.0 FEET.57SMIC VELOCITY = 4900. BEDROCK. SEISMIC VELOCITY = 18000 **Note: Many records provided by the department have a truncated [Stratum Description] field.

Geology Stratum ID: 218403545 Mat Consistency: Top Depth: 0 Material Moisture: Material Texture: **Bottom Depth:** 22.9 Material Color: Non Geo Mat Type: Blue Material 1: Clay Geologic Formation: Material 2: Geologic Group: Material 3: Geologic Period: Material 4: Depositional Gen:

Gsc Material Description:

Stratum Description: CLAY. BLUE.

Source

Source Type: Data Survey Source Appl: Spatial/Tabular

Source Orig:Geological Survey of CanadaSource Iden:1Source Date:1956-1972Scale or Res:VariesConfidence:MHorizontal:NAD27

Observatio: Verticalda: Mean Average Sea Level

Source Name: Urban Geology Automated Information System (UGAIS)
Source Details: File: OTTAWA2.txt RecordID: 087880 NTS_Sheet: 31G06E

Confiden 1: Reliable information but incomplete.

Source List

Source Identifier: 1 Horizontal Datum: NAD27

Source Type:Data SurveyVertical Datum:Mean Average Sea LevelSource Date:1956-1972Projection Name:Universal Transverse Mercator

Order No: 20311700170

Scale or Resolution: Varies

Source Name: Urban Geology Automated Information System (UGAIS)

Source Originators: Geological Survey of Canada

87.1 / -0.95 2319 MERBLEUE ROAD lot 3 con 1 1 of 1 NE/34.6 9 **WWIS CUMBERLAND ON**

1536382 Well ID: Data Entry Status: Construction Date: Data Src:

Primary Water Use: Domestic Date Received: 6/12/2006 Sec. Water Use: Selected Flag: Yes

Final Well Status: Water Supply Abandonment Rec:

Water Type: Contractor:

1119 Casing Material: Form Version: Audit No: Z39926 Owner:

A023034 2319 MERBLEUE ROAD Street Name: Tag: **Construction Method:** County: **OTTAWA**

CUMBERLAND TOWNSHIP Elevation (m): Municipality: Elevation Reliability: Site Info:

Depth to Bedrock: Lot: 003 Well Depth: Concession: 01

Overburden/Bedrock: Concession Name: CON Pump Rate: Easting NAD83:

Northing NAD83: Static Water Level: Flowing (Y/N): Zone: Flow Rate: UTM Reliability:

https://d2khazk8e83rdv.cloudfront.net/moe_mapping/downloads/2Water/Wells_pdfs/153\1536382.pdf PDF URL (Map):

Bore Hole Information

Clear/Cloudy:

Bore Hole ID: 11550448 Elevation: 88.249923 DP2BR: 78 Elevrc:

Spatial Status: Zone: 18 Code OB: East83: 461191

Code OB Desc: Bedrock 5032176 North83: Open Hole: Org CS: UTM83 Cluster Kind: **UTMRC**:

Date Completed: 5/5/2006 UTMRC Desc: margin of error: 10 - 30 m Remarks: Location Method: wwr

Order No: 20311700170

Elevrc Desc:

Overburden and Bedrock

Location Source Date: Improvement Location Source: Improvement Location Method: Source Revision Comment: Supplier Comment:

Materials Interval

933055411 Formation ID: Layer:

Color: 2 **GREY** General Color: Mat1: 15

Most Common Material: LIMESTONE

Mat2: Mat2 Desc: Mat3: Mat3 Desc:

Formation Top Depth: 23.77 Formation End Depth: 103.63 Formation End Depth UOM: m

Overburden and Bedrock

Materials Interval

Formation ID: 933055409

Layer:

Color:

General Color:

 Mat1:
 28

 Most Common Material:
 SAND

 Mat2:
 11

 Mat2 Desc:
 GRAVEL

Mat3: Mat3 Desc:

Formation Top Depth: 0 Formation End Depth: 3.35 Formation End Depth UOM: m

Overburden and Bedrock

Materials Interval

Formation ID: 933055410

Layer: 2

Color:

General Color:

Mat1: 05
Most Common Material: CLAY

Mat2: Mat2 Desc: Mat3: Mat3 Desc:

Formation Top Depth: 3.35 Formation End Depth: 23.77 Formation End Depth UOM: m

Annular Space/Abandonment

Sealing Record

 Plug ID:
 933294366

 Layer:
 2

 Plug From:
 21.03

 Plug To:
 0

 Plug Depth UOM:
 m

Annular Space/Abandonment

Sealing Record

 Plug ID:
 933294365

 Layer:
 1

 Plug From:
 24.08

 Plug To:
 21.03

 Plug Depth UOM:
 m

Method of Construction & Well

<u>Use</u>

Method Construction ID: 961536382

Method Construction Code: 5

Method Construction: Air Percussion

Other Method Construction:

Pipe Information

Pipe ID: 11560055

Casing No: Comment: Alt Name: 1

Construction Record - Casing

Casing ID: 930880319

Layer: 2 Material: 4

Open Hole or Material:OPEN HOLEDepth From:24.08Depth To:103.63

Casing Diameter:

Casing Diameter UOM: cm
Casing Depth UOM: m

Construction Record - Casing

Casing ID: 930880318

 Layer:
 1

 Material:
 1

 Open Hole or Material:
 STEEL

 Depth From:
 0

 Depth To:
 24.69

 Casing Diameter:
 15.88

 Casing Diameter UOM:
 cm

 Casing Depth UOM:
 m

Results of Well Yield Testing

 Pump Test ID:
 11569464

 Pump Set At:
 91.44

 Static Level:
 1.25

 Final Level After Pumping:
 56.38

 Recommended Pump Depth:
 91.44

 Pumping Rate:
 22.74

 Flowing Rate:
 22.71

Levels UOM: m
Rate UOM: LPM
Water State After Test Code: 2
Water State After Test: CLOUDY

Pumping Test Method:

Pumping Duration HR: 1
Pumping Duration MIN: 0

Flowing:

Draw Down & Recovery

 Pump Test Detail ID:
 11630887

 Test Type:
 Draw Down

 Test Duration:
 15

 Test Level:
 15.95

 Test Level UOM:
 m

Draw Down & Recovery

Pump Test Detail ID:11631169Test Type:RecoveryTest Duration:30Test Level:45.3

Test Level UOM:

est Level Com.

Draw Down & Recovery

 Pump Test Detail ID:
 11630886

 Test Type:
 Recovery

 Test Duration:
 10

 Test Level:
 52.76

 Test Level UOM:
 m

m

Draw Down & Recovery

 Pump Test Detail ID:
 11630877

 Test Type:
 Draw Down

 Test Duration:
 2

 Test Level:
 3.21

 Test Level UOM:
 m

Draw Down & Recovery

 Pump Test Detail ID:
 11630883

 Test Type:
 Draw Down

 Test Duration:
 5

 Test Level:
 6.25

 Test Level UOM:
 m

Draw Down & Recovery

 Pump Test Detail ID:
 11631168

 Test Type:
 Draw Down

 Test Duration:
 30

 Test Level:
 26.72

 Test Level UOM:
 m

Draw Down & Recovery

 Pump Test Detail ID:
 11631172

 Test Type:
 Draw Down

 Test Duration:
 50

 Test Level:
 42.7

 Test Level UOM:
 m

Draw Down & Recovery

 Pump Test Detail ID:
 11631171

 Test Type:
 Recovery

 Test Duration:
 40

 Test Level:
 41

 Test Level UOM:
 m

Draw Down & Recovery

 Pump Test Detail ID:
 11630884

 Test Type:
 Recovery

 Test Duration:
 5

 Test Level:
 54.25

 Test Level UOM:
 m

Draw Down & Recovery

 Pump Test Detail ID:
 11630880

 Test Type:
 Recovery

 Test Duration:
 3

 Test Level:
 54.9

 Test Level UOM:
 m

Draw Down & Recovery

 Pump Test Detail ID:
 11631173

 Test Type:
 Recovery

 Test Duration:
 50

 Test Level:
 37.9

 Test Level UOM:
 m

Draw Down & Recovery

 Pump Test Detail ID:
 11631175

 Test Type:
 Recovery

 Test Duration:
 60

 Test Level:
 35.1

 Test Level UOM:
 m

Draw Down & Recovery

 Pump Test Detail ID:
 11631166

 Test Type:
 Draw Down

 Test Duration:
 25

 Test Level:
 23.73

 Test Level UOM:
 m

Draw Down & Recovery

 Pump Test Detail ID:
 11630889

 Test Type:
 Draw Down

 Test Duration:
 20

 Test Level:
 20.65

 Test Level UOM:
 m

Draw Down & Recovery

 Pump Test Detail ID:
 11630879

 Test Type:
 Draw Down

 Test Duration:
 3

 Test Level:
 4.25

 Test Level UOM:
 m

Draw Down & Recovery

 Pump Test Detail ID:
 11630890

 Test Type:
 Recovery

 Test Duration:
 20

 Test Level:
 48.8

 Test Level UOM:
 m

Draw Down & Recovery

Pump Test Detail ID:11631170Test Type:Draw DownTest Duration:40

Test Level: 33.4
Test Level UOM: m

Draw Down & Recovery

 Pump Test Detail ID:
 11630881

 Test Type:
 Draw Down

 Test Duration:
 4

 Test Level:
 5.25

m

Draw Down & Recovery

Test Level UOM:

 Pump Test Detail ID:
 11630876

 Test Type:
 Recovery

 Test Duration:
 1

 Test Level:
 55.15

 Test Level UOM:
 m

Draw Down & Recovery

 Pump Test Detail ID:
 11630878

 Test Type:
 Recovery

 Test Duration:
 2

 Test Level:
 55

 Test Level UOM:
 m

Draw Down & Recovery

 Pump Test Detail ID:
 11630882

 Test Type:
 Recovery

 Test Duration:
 4

 Test Level:
 54.56

 Test Level UOM:
 m

Draw Down & Recovery

 Pump Test Detail ID:
 11631167

 Test Type:
 Recovery

 Test Duration:
 25

 Test Level:
 46.9

 Test Level UOM:
 m

Draw Down & Recovery

 Pump Test Detail ID:
 11630885

 Test Type:
 Draw Down

 Test Duration:
 10

 Test Level:
 10.85

 Test Level UOM:
 m

Draw Down & Recovery

 Pump Test Detail ID:
 11631174

 Test Type:
 Draw Down

 Test Duration:
 60

 Test Level:
 56.38

 Test Level UOM:
 m

Draw Down & Recovery

Pump Test Detail ID: 11630888 Test Type: Recovery Test Duration: 15 50.8 Test Level: Test Level UOM: m

Draw Down & Recovery

11630875 Pump Test Detail ID: Draw Down Test Type:

Test Duration: Test Level: 2.12 Test Level UOM:

Water Details

Water ID: 934076133

Layer:

Kind Code: Kind:

Water Found Depth: 99.06 Water Found Depth UOM: m

Hole Diameter

Hole ID: 11681155 Diameter: 15.23 Depth From: Depth To: 103.63 Hole Depth UOM: m Hole Diameter UOM: cm

10 1 of 1 E/37.2 88.7 / 0.72 lot 4 con 11 **WWIS** ON

Well ID: 1512858

Construction Date: Primary Water Use: Domestic

Sec. Water Use:

Final Well Status: Water Supply

Water Type: Casing Material: Audit No:

Tag:

Construction Method:

Elevation (m): Elevation Reliability: Depth to Bedrock:

Well Depth: Overburden/Bedrock:

Pump Rate:

Static Water Level: Flowing (Y/N):

Flow Rate: Clear/Cloudy: Data Entry Status:

Data Src:

Date Received: 7/30/1970 Yes

Selected Flag:

Abandonment Rec:

Contractor: 1504 Form Version: 1

Owner:

Street Name:

County: **OTTAWA**

Municipality: **CUMBERLAND TOWNSHIP**

Order No: 20311700170

Site Info:

Lot: 004 11 Concession: CON Concession Name:

Easting NAD83: Northing NAD83:

Zone: UTM Reliability:

PDF URL (Map): https://d2khazk8e83rdv.cloudfront.net/moe_mapping/downloads/2Water/Wells_pdfs/151\1512858.pdf

Bore Hole Information

Elevation:

Elevrc:

East83:

North83:

Org CS:

UTMRC:

UTMRC Desc:

Location Method:

Zone:

87.834144

461310.8

5031902

margin of error: 30 m - 100 m

Order No: 20311700170

18

Bore Hole ID: 10034846

DP2BR:

Spatial Status: Code OB: 0

Code OB Desc: Overburden

Open Hole:

Cluster Kind:

Date Completed: 9/3/1969

Remarks:

Elevrc Desc:

Location Source Date:

Improvement Location Source: Improvement Location Method: Source Revision Comment:

Supplier Comment:

Overburden and Bedrock

Materials Interval

Formation ID: 931021742

 Layer:
 2

 Color:
 2

 General Color:
 GREY

 Mat1:
 11

 Most Common Material:
 GRAVEL

Mat2: Mat2 Desc: Mat3: Mat3 Desc:

Formation Top Depth: 75
Formation End Depth: 82
Formation End Depth UOM: ft

Overburden and Bedrock

Materials Interval

Formation ID: 931021741

 Layer:
 1

 Color:
 3

 General Color:
 BLUE

 Mat1:
 05

 Most Common Material:
 CLAY

Mat2: Mat2 Desc: Mat3: Mat3 Desc:

Formation Top Depth: 0
Formation End Depth: 75
Formation End Depth UOM: ft

Method of Construction & Well

<u>Use</u>

Method Construction ID: 961512858

Method Construction Code: 7

Method Construction: Diamond

Other Method Construction:

Pipe Information

 Pipe ID:
 10583416

 Casing No:
 1

Comment: Alt Name:

Construction Record - Casing

Casing ID: 930061718

Layer: 1

Material: 2

Open Hole or Material: GALVANIZED

Depth From:

Depth To: 82
Casing Diameter: 2
Casing Diameter UOM: inch
Casing Depth UOM: ft

Results of Well Yield Testing

Pump Test ID: 991512858

Pump Set At:

Static Level:5Final Level After Pumping:20Recommended Pump Depth:25Pumping Rate:10

Flowing Rate:

Recommended Pump Rate: 6 Levels UOM: ft Rate UOM: **GPM** Water State After Test Code: Water State After Test: CLEAR Pumping Test Method: 2 **Pumping Duration HR: Pumping Duration MIN:** 0 Flowing: No

Draw Down & Recovery

Pump Test Detail ID:934098891Test Type:Draw Down

Test Duration: 15
Test Level: 20
Test Level UOM: ft

Draw Down & Recovery

Pump Test Detail ID:934896484Test Type:Draw Down

 Test Duration:
 60

 Test Level:
 20

 Test Level UOM:
 ft

Draw Down & Recovery

Pump Test Detail ID:934378004Test Type:Draw DownTest Duration:30

 Test Duration:
 30

 Test Level:
 20

 Test Level UOM:
 ft

Draw Down & Recovery

Pump Test Detail ID: 934639002

Draw Down Test Type: Test Duration: 45 20 Test Level: Test Level UOM: ft

Water Details

Water ID: 933468348

Layer: 1 Kind Code: **FRESH** Kind: Water Found Depth: 82 Water Found Depth UOM: ft

1 of 1 ESE/38.8 90.0 / 2.00 lot 1 con 4 11 **WWIS** ON

Well ID: 1501510 Data Entry Status:

Data Src: Construction Date:

11/30/1965 Primary Water Use: **Domestic** Date Received: Sec. Water Use: Selected Flag: Yes

Final Well Status: Water Supply Abandonment Rec: 1504 Water Type: Contractor:

Casing Material: Form Version: 1 Audit No: Owner:

Street Name: Tag: Construction Method: County: **OTTAWA**

Municipality: **GLOUCESTER TOWNSHIP** Elevation (m): Elevation Reliability: Site Info:

Depth to Bedrock: Lot: 001 Well Depth: Concession: 04

Overburden/Bedrock: Concession Name: OF Pump Rate: Easting NAD83: Static Water Level: Northing NAD83:

Flowing (Y/N): Zone:

UTM Reliability: Flow Rate: Clear/Cloudy:

PDF URL (Map): https://d2khazk8e83rdv.cloudfront.net/moe_mapping/downloads/2Water/Wells_pdfs/150\1501510.pdf

Bore Hole Information

Bore Hole ID: 10023553 Elevation: 87.942436

DP2BR: Elevrc:

Spatial Status: Zone: 18 Code OB: East83: 461210.8 Code OB Desc: Overburden North83: 5031767

Open Hole: Org CS: UTMRC: Cluster Kind:

Date Completed: 8/24/1965 UTMRC Desc: margin of error: 100 m - 300 m

Order No: 20311700170

Location Method: Remarks: р5 Elevrc Desc:

Location Source Date:

Improvement Location Source: Improvement Location Method:

Overburden and Bedrock Materials Interval

Source Revision Comment: Supplier Comment:

Formation ID: 930992028

 Layer:
 1

 Color:
 3

 General Color:
 BLUE

 Mat1:
 05

 Most Common Material:
 CLAY

Mat2: Mat2 Desc: Mat3: Mat3 Desc:

Formation Top Depth: 0
Formation End Depth: 90
Formation End Depth UOM: ft

Overburden and Bedrock

Materials Interval

Formation ID: 930992029

Layer: 2

Color: General Color:

General Color:

Mat1: 11
Most Common Material: GRAVEL

Mat2: Mat2 Desc: Mat3: Mat3 Desc:

Formation Top Depth: 90
Formation End Depth: 94
Formation End Depth UOM: ft

Method of Construction & Well

<u>Use</u>

Method Construction ID: 961501510

Method Construction Code: 7

Method Construction: Diamond

Other Method Construction:

Pipe Information

Pipe ID: 10572123

Casing No: Comment: Alt Name:

Construction Record - Casing

Casing ID: 930039969

Layer:

Material:

Open Hole or Material:

Depth From: Depth To:

Casing Diameter: 2
Casing Diameter UOM: inch
Casing Depth UOM: ft

Results of Well Yield Testing

Pump Test ID: 991501510

Pump Set At: Static Level: Map Key Number of Records Direction/ Elev/Diff Site DB

Final Level After Pumping: 20
Recommended Pump Depth: 20

Pumping Rate: 6 Flowing Rate: Recommended Pump Rate: 6 Levels UOM: ft Rate UOM: **GPM** Water State After Test Code: Water State After Test: **CLEAR** Pumping Test Method: 2 **Pumping Duration HR: Pumping Duration MIN:** 0

Water Details

Flowing:

Water ID: 933454220

Yes

ft

 Layer:
 1

 Kind Code:
 1

 Kind:
 FRESH

 Water Found Depth:
 94

Water Found Depth UOM:

1 of 1 NNE/39.3 88.0 / -0.01 lot 3 con 11 ON WWIS

OTTAWA

Order No: 20311700170

Well ID: 1512855 Data Entry Status:

Construction Date: Data Src:

Primary Water Use: Domestic Date Received: 9/5/1962
Sec. Water Use: 0 Selected Flag: Yes

Final Well Status: Water Supply

Abandonment Rec:

Water Type:

Contractor: 1504

Water Type: Contractor: 1504
Casing Material: Form Version: 1
Audit No: Owner:

Audit No: Owner:
Tag: Street Name:
Construction Method: County:

Elevation (m): Municipality: CUMBERLAND TOWNSHIP

Elevation Reliability: Site Info:

 Depth to Bedrock:
 Lot:
 003

 Well Depth:
 Concession:
 11

 Overburden/Bedrock:
 Concession Name:
 CON

Pump Rate:Easting NAD83:Static Water Level:Northing NAD83:

Flowing (Y/N): Zone:

Flow Rate: UTM Reliability: Clear/Cloudy:

PDF URL (Map): https://d2khazk8e83rdv.cloudfront.net/moe_mapping/downloads/2Water/Wells_pdfs/151\1512855.pdf

Bore Hole Information

Bore Hole ID: 10034843 **Elevation:** 88.378608

DP2BR: Elevrc:

 Spatial Status:
 Zone:
 18

 Code OB:
 0
 East83:
 461141.8

Code OB Desc: Overburden North83: 5032302
Open Hole: Org CS:

Cluster Kind: UTMRC: 5

Date Completed: 7/30/1962 UTMRC Desc: margin of error: 100 m - 300 m

Remarks: Location Method: p5
Elevrc Desc:

Location Source Date:

Improvement Location Source:

Improvement Location Method: Source Revision Comment:

Supplier Comment:

Overburden and Bedrock

Materials Interval

931021735 Formation ID:

Layer: 1 Color: 3 General Color: BLUE 05 Mat1: Most Common Material: CLAY

Mat2: Mat2 Desc: Mat3: Mat3 Desc:

Formation Top Depth: 0 Formation End Depth: 70 Formation End Depth UOM:

Overburden and Bedrock

Materials Interval

Formation ID: 931021736

Layer: 2

Color: General Color:

Mat1:

Most Common Material: **GRAVEL**

Mat2: Mat2 Desc: Mat3: Mat3 Desc:

Formation Top Depth: 70 Formation End Depth: 78 Formation End Depth UOM: ft

Method of Construction & Well

<u>Use</u>

Method Construction ID: 961512855

Method Construction Code:

Diamond **Method Construction:**

Other Method Construction:

Pipe Information

Pipe ID: 10583413

Casing No:

Comment: Alt Name:

Construction Record - Casing

Casing ID: 930061715

Layer: Material: STEEL Open Hole or Material:

Depth From:

Depth To: 78 Casing Diameter:

DB Number of Direction/ Elev/Diff Site Map Key Records Distance (m) (m)

Casing Diameter UOM: inch Casing Depth UOM: ft

Results of Well Yield Testing

991512855 Pump Test ID:

Pump Set At: Static Level:

2 Final Level After Pumping: 20 Recommended Pump Depth: 20 Pumping Rate: 8

Flowing Rate:

Recommended Pump Rate: 8 Levels UOM: ft Rate UOM: **GPM**

Water State After Test Code:

Water State After Test: **CLEAR** Pumping Test Method: **Pumping Duration HR:** 2 **Pumping Duration MIN:** Nο Flowing:

Water Details

Water ID: 933468345

Layer: 1 Kind Code: 1

FRESH Kind: Water Found Depth: 78 Water Found Depth UOM: ft

1 of 1 NNE/39.4 88.0 / -0.01 13

Borehole ID: 616285

215517074 OGF ID: Status: Type: Borehole

Use:

Completion Date: JUL-1962 Static Water Level: 3.7

Primary Water Use: Sec. Water Use:

Total Depth m: 23.8

Ground Surface Depth Ref:

Depth Elev: Drill Method:

Orig Ground Elev m: 87.5 Elev Reliabil Note:

DEM Ground Elev m: 88.4 Concession:

Location D: Survey D: Comments:

ON Inclin FLG: No SP Status: **Initial Entry** No

No

45.443163

Surv Elev: Piezometer: Primary Name:

Municipality:

Lot:

Township: Latitude DD:

Longitude DD: -75.496874 UTM Zone: 18 Easting: 461142 Northing: 5032302

Location Accuracy:

Accuracy: Not Applicable

Borehole Geology Stratum

Geology Stratum ID: 218403561 Top Depth: 0 **Bottom Depth:** 21.3 Material Color: Blue Material 1: Clay

Mat Consistency: Material Moisture: Material Texture: Non Geo Mat Type: Geologic Formation: **BORE**

Map Key Number of Direction/ Elev/Diff Site DB

Records Distance (m) (m)

Material 2:Geologic Group:Material 3:Geologic Period:Material 4:Depositional Gen:

Gsc Material Description:

Stratum Description: CLAY. BLUE.

Geology Stratum ID: 218403562 Mat Consistency: Top Depth: 21.3 Material Moisture: **Bottom Depth:** 23.8 Material Texture: Material Color: Blue Non Geo Mat Type: Material 1: Gravel Geologic Formation: Material 2: Geologic Group: Material 3: Geologic Period: Material 4: Depositional Gen:

Gsc Material Description:

Stratum Description: GRAVEL. 00078BLE AT 275.0 FEET.. CLAY. BLUE. GRAVEL. LIMESTONE. GREY. 00122 18000 **Note: Many

records provided by the department have a truncated [Stratum Description] field.

Source

Source Type: Data Survey Source Appl: Spatial/Tabular

Source Orig:Geological Survey of CanadaSource Iden:1Source Date:1956-1972Scale or Res:VariesConfidence:Horizontal:NAD27

Observatio: Verticalda: Mean Average Sea Level

Source Name: Urban Geology Automated Information System (UGAIS)
Source Details: File: OTTAWA2.txt RecordID: 08793 NTS_Sheet:

Confiden 1:

Source List

Source Identifier: 1 Horizontal Datum: NAD27

Source Type:Data SurveyVertical Datum:Mean Average Sea LevelSource Date:1956-1972Projection Name:Universal Transverse Mercator

Scale or Resolution: Varies

Source Name: Urban Geology Automated Information System (UGAIS)

Source Originators: Geological Survey of Canada

14 1 of 1 NNE/45.2 87.7/-0.35 lot 3 con 11 WWIS

Well ID: 1519531 Data Entry Status:

Construction Date: Data Src:

Primary Water Use:IrrigationDate Received:4/19/1985Sec. Water Use:0Selected Flag:YesFinal Well Status:Water SupplyAbandonment Rec:

Water Type: Contractor: 2351
Casing Material: Form Version: 1
Audit No: Owner:

Audit No: Owner:
Tag: Street Name:

Construction Method: County: OTTAWA

 Elevation (m):
 Municipality:
 CUMBERLAND TOWNSHIP

 Elevation Reliability:
 Site Info:

 Depth to Bedrock:
 Lot:
 003

 Well Depth:
 Concession:
 11

 Overburden/Bedrock:
 Concession Name:
 CON

Pump Rate:Easting NAD83:Static Water Level:Northing NAD83:Flowing (Y/N):Zone:Flow Rate:UTM Reliability:Clear/Cloudy:

PDF URL (Map): https://d2khazk8e83rdv.cloudfront.net/moe_mapping/downloads/2Water/Wells_pdfs/151\1519531.pdf

Elevrc:

East83:

North83:

Org CS:

UTMRC:

UTMRC Desc:

Location Method:

Zone:

18

461129.8

5032321

margin of error: 30 m - 100 m

Order No: 20311700170

Bore Hole Information

Bore Hole ID: 10041401 **Elevation:** 88.395172

DP2BR: Spatial Status:

Spatiai Status:

Code OB:

Code OB Desc: Overburden

Open Hole: Cluster Kind:

Cluster Kina:

Date Completed: 3/25/1985

Remarks: Elevrc Desc:

Location Source Date:

Improvement Location Source: Improvement Location Method: Source Revision Comment: Supplier Comment:

Overburden and Bedrock

Materials Interval

Formation ID: 931041958

 Layer:
 2

 Color:
 3

 General Color:
 BLUE

 Mat1:
 05

 Most Common Material:
 CLAY

Mat2: Mat2 Desc: Mat3: Mat3 Desc:

Formation Top Depth: 6
Formation End Depth: 119
Formation End Depth UOM: ft

Overburden and Bedrock

Materials Interval

Formation ID: 931041957

 Layer:
 1

 Color:
 6

 General Color:
 BROWN

 Mat1:
 02

 Most Common Material:
 TOPSOIL

Most Common Material: Mat2: Mat2 Desc: Mat3:

Mat3 Desc:
Formation Top Depth: 0
Formation End Depth: 6
Formation End Depth UOM: ft

Overburden and Bedrock

Materials Interval

Formation ID: 931041959

 Layer:
 3

 Color:
 8

 General Color:
 BLACK

 Mat1:
 11

 Most Common Material:
 GRAVEL

Mat2: Mat2 Desc: Mat3: Mat3 Desc:

Formation Top Depth: 119
Formation End Depth: 120
Formation End Depth UOM: ft

Method of Construction & Well

<u>Use</u>

Method Construction ID:961519531Method Construction Code:1

Method Construction: Cable Tool

Other Method Construction:

Pipe Information

 Pipe ID:
 10589971

 Casing No:
 1

Comment: Alt Name:

Construction Record - Casing

Casing ID: 930072292

Layer: 1
Material: 1
Open Hole or Material: STEEL

Depth From:

Depth To:120Casing Diameter:6Casing Diameter UOM:inchCasing Depth UOM:ft

Results of Well Yield Testing

Pump Test ID: 991519531

Pump Set At:

Static Level:45Final Level After Pumping:105Recommended Pump Depth:116Pumping Rate:20Flowing Rate:Recommended Pump Rate:Recommended Pump Rate:14

Levels UOM: ft
Rate UOM: GPM
Water State After Test Code: 2
Water State After Test: CLOUDY
Pumping Test Method: 2
Pumping Duration HR: 1
Pumping Duration MIN: 0
Flowing: No

Draw Down & Recovery

 Pump Test Detail ID:
 934653315

 Test Type:
 Draw Down

 Test Duration:
 45

 Test Level:
 105

 Test Level UOM:
 ft

Draw Down & Recovery

Pump Test Detail ID:934109164Test Type:Draw DownTest Duration:15Test Level:90

Test Level: 90
Test Level UOM: ft

Draw Down & Recovery

 Pump Test Detail ID:
 934894077

 Test Type:
 Draw Down

 Test Duration:
 60

 Test Level:
 105

 Test Level UOM:
 ft

Draw Down & Recovery

 Pump Test Detail ID:
 934383338

 Test Type:
 Draw Down

 Test Duration:
 30

 Test Level:
 105

 Test Level UOM:
 ft

Water Details

Water ID: 933476558

 Layer:
 1

 Kind Code:
 1

 Kind:
 FRESH

 Water Found Depth:
 120

 Water Found Depth UOM:
 ft

15 1 of 1 NE/57.8 87.0 / -1.03
ON
BORE

Surv Elev:

Piezometer:

Municipality:

Township:

UTM Zone:

Latitude DD:

Longitude DD:

Lot:

Primary Name:

 Borehole ID:
 616284
 Inclin FLG:
 No

 OGF ID:
 215517073
 SP Status:
 Initial Entry

OGF ID: 2 Status:

215517073 Borehole

Type: Borehole
Use:
Completion Date: JUL-1962
Static Water Level: 3.0

Primary Water Use: Sec. Water Use:

Total Depth m: -999

Depth Ref: Ground Surface

Depth Elev: Drill Method:

Orig Ground Elev m: 86.9

Elev Reliabil Note:

DEM Ground Elev m: 88.4

Concession: Location D: Survey D: Comments: Easting: Northing:

Location Accuracy: Accuracy:

Accuracy: Not Applicable

No

No

18 461201

45.442356

-75.496112

5032212

Order No: 20311700170

Borehole Geology Stratum

Geology Stratum ID:218403560Mat Consistency:Top Depth:21.3Material Moisture:

Direction/ Elev/Diff Site DΒ Map Key Number of Records Distance (m) (m)

Bottom Depth: Material Texture: Material Color: Blue Non Geo Mat Type: Geologic Formation: Material 1: Gravel Material 2: Geologic Group: Material 3: Geologic Period: Material 4: Depositional Gen:

Gsc Material Description:

GRAVEL. WATER STABLE AT 275.0 FEET.. CLAY. BLUE. GRAVEL. LIMESTONE. GREY. 00122 18000 **Note: Stratum Description:

Many records provided by the department have a truncated [Stratum Description] field.

Geology Stratum ID: 218403559 Mat Consistency: Top Depth: 0 Material Moisture: **Bottom Depth:** 21.3 Material Texture: Material Color: Blue Non Geo Mat Type: Material 1: Clay Geologic Formation: Material 2: Geologic Group: Material 3: Geologic Period: Depositional Gen:

Gsc Material Description:

CLAY, BLUE, Stratum Description:

Source

Material 4:

Source Type: Data Survey Source Appl: Spatial/Tabular

Source Orig: Geological Survey of Canada Source Iden: Source Date: 1956-1972 Scale or Res: Varies Confidence: NAD27 Horizontal:

Mean Average Sea Level Observatio: Verticalda:

Urban Geology Automated Information System (UGAIS) Source Name: Source Details: File: OTTAWA2.txt RecordID: 087920 NTS_Sheet: 31G06E

Confiden 1: Reliable information but incomplete.

Source List

Source Identifier: Horizontal Datum: NAD27

Data Survey Source Type: Vertical Datum: Mean Average Sea Level Source Date: 1956-1972 Universal Transverse Mercator Projection Name:

Scale or Resolution: Varies

Source Name: Urban Geology Automated Information System (UGAIS)

Source Originators: Geological Survey of Canada

1 of 1 89.6 / 1.60 lot 1 con 4 16 ESE/90.6 **WWIS**

Order No: 20311700170

Well ID: 1501509 Data Entry Status: Construction Date: Data Src

Primary Water Use: Domestic Date Received: 11/30/1965

Sec. Water Use: Selected Flag: Yes

Water Supply Final Well Status: Abandonment Rec: Water Type: Contractor: 1504

Casing Material: Form Version: 1 Audit No: Owner:

Tag: Street Name:

Construction Method: County: **OTTAWA** Elevation (m): Municipality: **GLOUCESTER TOWNSHIP**

Elevation Reliability: Site Info: Depth to Bedrock: Lot: 001 Well Depth: Concession: 04

Overburden/Bedrock: Concession Name: OF Pump Rate: Easting NAD83: Static Water Level: Northing NAD83:

Flowing (Y/N): Zone:

UTM Reliability: Flow Rate:

Clear/Cloudy:

PDF URL (Map): https://d2khazk8e83rdv.cloudfront.net/moe_mapping/downloads/2Water/Wells_pdfs/150\1501509.pdf

Bore Hole Information

 Bore Hole ID:
 10023552
 Elevation:
 88.108169

 DP2BR:
 100
 Elevrc:

 DP2BR:
 100
 Elevic:

 Spatial Status:
 Zone:
 18

 Code OB:
 r
 East83:
 461305.8

 F
 Code OB:
 T

 Code OB Desc:
 Bedrock
 North83:
 5031762

 Open Hole:
 Org CS:

Cluster Kind: UTMRC:

Date Completed: 8/10/1965 UTMRC Desc: margin of error: 100 m - 300 m

Remarks: Location Method: Elevrc Desc:

Overburden and Bedrock

Location Source Date: Improvement Location Source: Improvement Location Method: Source Revision Comment: Supplier Comment:

Materials Interval

 Formation ID:
 930992027

 Layer:
 2

 Color:
 2

 General Color:
 GREY

Mat1:15Most Common Material:LIMESTONE

Mat2: Mat2 Desc: Mat3: Mat3 Desc:

Formation Top Depth: 100
Formation End Depth: 102
Formation End Depth UOM: ft

Overburden and Bedrock

Materials Interval

Formation ID: 930992026

 Layer:
 1

 Color:
 3

 General Color:
 BLUE

 Mat1:
 05

 Most Common Material:
 CLAY

Mat2: Mat2 Desc: Mat3: Mat3 Desc:

Formation Top Depth: 0
Formation End Depth: 100
Formation End Depth HOM: the

Formation End Depth UOM: ft

Method of Construction & Well

<u>Use</u>

Method Construction ID: 961501509

Method Construction Code: 7

Method Construction: Diamond

Other Method Construction:

Pipe Information

Pipe ID: 10572122 Casing No:

Comment: Alt Name:

Construction Record - Casing

Casing ID: 930039968

Layer:

Material:

Open Hole or Material:

Depth From:

102 Depth To: 2 Casing Diameter: inch Casing Diameter UOM: Casing Depth UOM: ft

Results of Well Yield Testing

991501509 Pump Test ID:

Pump Set At:

Static Level:

Final Level After Pumping: 25 Recommended Pump Depth: 25 5 Pumping Rate:

Flowing Rate:

5 Recommended Pump Rate: Levels UOM: ft Rate UOM: **GPM**

Water State After Test Code:

Water State After Test: **CLEAR** Pumping Test Method: Pumping Duration HR: 2 **Pumping Duration MIN:** Yes Flowing:

Water Details

Water ID: 933454219

Layer: Kind Code:

FRESH Kind: Water Found Depth: 102 Water Found Depth UOM: ft

1 of 2 W/99.0 86.1 / -1.95 Minto Communities Inc. 17

6211-6429 Renaud Road and 3828 Innes Road,

PTTW

Order No: 20311700170

Ottawa CITY OF OTTAWA

ON

EBR Registry No: 012-1468 Decision Posted: 2611-9HRMPG Ministry Ref No: Exception Posted:

Instrument Decision Section: Act 1: June 10, 2014 Act 2:

Proposal Date: April 03, 2014 Site Location Map: Year: 2014

Instrument Type: (OWRA s. 34) - Permit to Take Water

1

erisinfo.com | Environmental Risk Information Services

Notice Type:

Notice Stage:

Notice Date:

Elev/Diff Site DΒ Map Key Number of Direction/

Records

Off Instrument Name:

Posted By: Company Name: Minto Communities Inc.

Site Address: Location Other: Proponent Name:

Proponent Address: 180 Kent Street, Suite 200, Ottawa Ontario, Canada K1P 0B6, Minto Communities Inc., 180 Kent Street, Suite

200, Ottawa Ontario, Canada K1P 0B6

(m)

Distance (m)

Comment Period:

URL:

Site Location Details:

6211-6429 Renaud Road and 3828 Innes Road, Ottawa CITY OF OTTAWA

W/99.0 17 2 of 2 86.1 / -1.95 Richcraft Homes Ltd.

6429 Renaud Rd Part of Lots 2 and 3,

ECA

PTTW

Order No: 20311700170

Concession 3 (Ottawa Front)

Ottawa ON K1G 4K1

5712-B65KDA Approval No: **MOE District:** Approval Date: 2018-11-06 City: Approved Longitude: Status: Record Type: **ECA** Latitude: Link Source: IDS Geometry X:

SWP Area Name: Geometry Y: Approval Type: ECA-MUNICIPAL AND PRIVATE SEWAGE WORKS MUNICIPAL AND PRIVATE SEWAGE WORKS Project Type:

Address: 6429 Renaud Rd Part of Lots 2 and 3, Concession 3 (Ottawa Front)

Full Address:

Full PDF Link: https://www.accessenvironment.ene.gov.on.ca/instruments/7475-B5VLLN-14.pdf

1 of 2 ESE/101.0 89.9 / 1.86 18 Mattamy (Mer Bleue) Limited

2405 Mer Bleue Rd, Ottawa, City 2496 Tenth Line

Rd, Ottawa, City CITY OF OTTAWA

ON

Act 1:

Act 2:

EBR Registry No: 012-4411 Decision Posted: 6502-9W8LAB Ministry Ref No: Exception Posted: Section:

Notice Type: Instrument Decision Notice Stage:

Notice Date: October 17, 2016

Proposal Date: June 19, 2015 Site Location Map:

2015 Year:

Instrument Type: Off Instrument Name:

(OWRA s. 34) - Permit to Take Water

Posted By:

Company Name:

Mattamy (Mer Bleue) Limited Site Address:

Location Other: Proponent Name:

50 Hines Road, Suite 100, Ottawa Ontario, Canada K2K 2M5 Proponent Address:

Comment Period:

URL:

Site Location Details:

2405 Mer Bleue Rd, Ottawa, City 2496 Tenth Line Rd, Ottawa, City CITY OF OTTAWA

18 2 of 2 ESE/101.0 89.9 / 1.86 Mattamy (Mer Bleue) Limited

2405 Mer Bleue Rd Lots 3/4, Concession 11

Mer Bleue at Renaud

ON

0.25

-75.494576

45.438228

45.436305

-75.50079

460831

5031542

Not Applicable

Order No: 20311700170

18

ECA

Ottawa ON K2K 2M5

Nearest Intersection:

Client Prov/State:

Search Radius (km):

Municipality:

Latitude DD:

UTM Zone:

Easting:

Northing:

Accuracy:

Longitude DD:

Location Accuracy:

 Approval No:
 7287-AD4PT3
 MOE District:

 Approval Date:
 2016-08-24
 City:

 Status:
 Approved
 Longitude:

 Record Type:
 ECA
 Latitude:

 Link Source:
 IDS
 Geometry X:

SWP Area Name:

Approval Type:

Project Type:

MUNICIPAL AND PRIVATE SEWAGE WORKS

MUNICIPAL AND PRIVATE SEWAGE WORKS

Address:

2405 Mer Bleue Rd Lots 3/4, Concession 11

Full Address:

Full PDF Link: https://www.accessenvironment.ene.gov.on.ca/instruments/3754-AD3JKA-14.pdf

19 1 of 1 ESE/104.2 89.7 / 1.73 2388 Mer Bleue Road Ottawa ON EHS

Order No: 20100325027

Status: C

Report Type: Standard Report Report Date: 4/6/2010 3/25/2010 Previous Site Name:

Lot/Building Size: 0.34 acres

Additional Info Ordered: Fire Insur. Maps and/or Site Plans;

20 1 of 1 SSW/111.1 87.1 / -0.88 ON BORE

X:

Y:

 Borehole ID:
 616269
 Inclin FLG:
 No

 OGF ID:
 215517058
 SP Status:
 Initial Entry

Status:
Surv Elev:
No
Type:
Borehole
Piezometer:
No
Use:
Primary Name:

Completion Date: JUL-1952 Municipality:
Static Water Level: 33.5 Lot:
Primary Water Use: Township:

Sec. Water Use:

Total Depth m: 54.3

Depth Ref: Ground Surface

Depth Elev:

Drill Method:
Orig Ground Elev m: 86.9

Elev Reliabil Note:

DEM Ground Elev m: 87.9

Concession: Location D: Survey D: Comments:

Borehole Geology Stratum

Geology Stratum ID:218403515Mat Consistency:Top Depth:0Material Moisture:Bottom Depth:21.3Material Texture:Material Color:BlueNon Geo Mat Type:Material 1:ClayGeologic Formation:

Material 1:ClayGeologic FormatMaterial 2:Geologic Group:

Number of Direction/ Elev/Diff Site DΒ Map Key

Records Distance (m) (m)

Geologic Period: Material 3: Material 4: Depositional Gen:

Gsc Material Description:

Stratum Description: CLAY. BLUE.

218403516 Geology Stratum ID: Mat Consistency: Top Depth: 21.3 Material Moisture: **Bottom Depth:** 25.3 Material Texture: Material Color: Non Geo Mat Type: Material 1: Sand Geologic Formation: Material 2: Gravel

Geologic Group: Material 3: Geologic Period: Material 4: Depositional Gen:

Gsc Material Description:

Stratum Description: SAND.

218403517 Geology Stratum ID: Mat Consistency: Top Depth: 25.3 Material Moisture: Bottom Depth: 54.3 Material Texture: Material Color: Non Geo Mat Type: Limestone Geologic Formation: Material 1: Material 2: Geologic Group: Geologic Period:

Material 3: Material 4: Depositional Gen:

Gsc Material Description:

LIMESTONE. 00175FEET.BEDROCK. VELOCITY = 5000. BEDROCK. SEISMIC VELOCITY = 13000. K. Stratum Description:

Source

Source Type: Data Survey Source Appl: Spatial/Tabular

Source Orig: Geological Survey of Canada Source Iden: 1 Source Date: 1956-1972 Scale or Res: Varies Confidence: Horizontal: NAD27

Mean Average Sea Level Verticalda: Observatio:

Source Name: Urban Geology Automated Information System (UGAIS)

File: OTTAWA2.txt RecordID: 08777 NTS_Sheet: Source Details: Confiden 1:

Source List

NAD27 Source Identifier: Horizontal Datum:

Source Type: **Data Survey** Vertical Datum: Mean Average Sea Level Source Date: 1956-1972 Projection Name: Universal Transverse Mercator

Scale or Resolution: Varies

Source Name: Urban Geology Automated Information System (UGAIS)

Geological Survey of Canada Source Originators:

SSW/111.2 87.1 / -0.88 lot 2 con 4 21 1 of 1 **WWIS** ON

Order No: 20311700170

Well ID: 1501515 Data Entry Status:

Construction Date: Data Src:

Primary Water Use: Domestic Date Received: 7/28/1952 Sec. Water Use: n Selected Flag: Yes

Final Well Status: Water Supply Abandonment Rec:

Water Type: 1802 Contractor: Casing Material: Form Version: 1

Audit No: Owner: Street Name: Tag:

Construction Method: County:

Municipality: **GLOUCESTER TOWNSHIP** Elevation (m): Elevation Reliability: Site Info:

Depth to Bedrock: Lot: 002

Well Depth:

Overburden/Bedrock:

Pump Rate: Static Water Level: Flowing (Y/N):

Flow Rate: Clear/Cloudy: Concession: 04
Concession Name: 0F

Easting NAD83: Northing NAD83: Zone:

UTM Reliability:

PDF URL (Map): https://d2khazk8e83rdv.cloudfront.net/moe_mapping/downloads/2Water/Wells_pdfs/150\1501515.pdf

Bore Hole Information

Bore Hole ID: 10023558 **DP2BR:** 83

Spatial Status: Code OB:

Code OB Desc: Bedrock
Open Hole:

Cluster Kind:

Date Completed: 7/4/1952

Remarks: Elevrc Desc:

Location Source Date:

Improvement Location Source: Improvement Location Method: Source Revision Comment: Supplier Comment:

Overburden and Bedrock

Materials Interval

Formation ID: 930992043

Layer: 2

Color:

General Color:

Mat1: 09

Most Common Material: MEDIUM SAND

Mat2: 11
Mat2 Desc: GRAVEL

Mat3:

Mat3 Desc:
Formation Top Depth: 70
Formation End Depth: 83
Formation End Depth UOM: ft

Overburden and Bedrock

Materials Interval

Formation ID: 930992042

 Layer:
 1

 Color:
 3

 General Color:
 BLUE

 Mat1:
 05

 Most Common Material:
 CLAY

Mat2: Mat2 Desc: Mat3: Mat3 Desc:

Formation Top Depth: 0
Formation End Depth: 70
Formation End Depth UOM: ft

Elevation: 87.877639

Elevrc:

 Zone:
 18

 East83:
 460830.8

 North83:
 5031542

Org CS: UTMRC:

UTMRC: 9
UTMRC Desc: unknown UTM

Order No: 20311700170

Location Method: p9

Overburden and Bedrock

Materials Interval

Formation ID: 930992044

Layer:

Color:

General Color:

Mat1: 15

Most Common Material: LIMESTONE

Mat2: Mat2 Desc: Mat3: Mat3 Desc:

Formation Top Depth: 83
Formation End Depth: 178
Formation End Depth UOM: ft

Method of Construction & Well

<u>Use</u>

Method Construction ID: 961501515

Method Construction Code: 7

Method Construction: Diamond

Other Method Construction:

Pipe Information

Pipe ID: 10572128

Casing No:

Comment: Alt Name:

Construction Record - Casing

Casing ID: 930039977

Layer: 2

Material:

Open Hole or Material: OPEN HOLE

Depth From:

Depth To:178Casing Diameter:3Casing Diameter UOM:inchCasing Depth UOM:ft

Construction Record - Casing

Casing ID: 930039976

Layer: 1
Material: 1
Open Hole or Material: STEEL

Depth From:

Depth To:83Casing Diameter:3Casing Diameter UOM:inchCasing Depth UOM:ft

Results of Well Yield Testing

Pump Test ID: 991501515

Pump Set At: Static Level:

Final Level After Pumping:

Number of Direction/ Elev/Diff Site DΒ Map Key Records Distance (m) (m)

Recommended Pump Depth:

Pumping Rate: Flowing Rate:

Recommended Pump Rate:

Levels UOM: **GPM** Rate UOM: Water State After Test Code:

CLEAR Water State After Test: Pumping Test Method:

Pumping Duration HR: Pumping Duration MIN:

Flowing: Yes

Water Details

Water ID: 933454225 Layer: Kind Code: **FRESH** Kind: Water Found Depth: 175 Water Found Depth UOM: ft

22 1 of 1 ESE/131.5 89.7 / 1.73 lot 1 con 4 **WWIS** ON

Well ID: 1501511 Data Entry Status: Construction Date: Data Src:

12/14/1966 Primary Water Use: Domestic Date Received:

Sec. Water Use: Selected Flag: Yes

Final Well Status: Water Supply Abandonment Rec: Water Type: Contractor: 1504 Casing Material: Form Version: 1

Owner: Audit No: Street Name: Tag:

Construction Method: County: **OTTAWA GLOUCESTER TOWNSHIP** Municipality: Elevation (m):

Elevation Reliability: Site Info: 001 Depth to Bedrock: Lot:

Well Depth: Concession: 04 OF Overburden/Bedrock: Concession Name: Pump Rate: Easting NAD83:

Static Water Level: Northing NAD83: Flowing (Y/N): Zone:

Flow Rate: UTM Reliability: Clear/Cloudy:

https://d2khazk8e83rdv.cloudfront.net/moe_mapping/downloads/2Water/Wells_pdfs/150\1501511.pdf PDF URL (Map):

Bore Hole Information

Bore Hole ID: 10023554 Elevation: 87.802497

DP2BR: 92 Elevrc:

Spatial Status: Zone: 18 461315.8 East83: Code OB: Code OB Desc: **Bedrock** North83: 5031722

Open Hole: Org CS: Cluster Kind: UTMRC:

margin of error: 100 m - 300 m Date Completed: 5/31/1966 UTMRC Desc:

Order No: 20311700170

Location Method: Remarks:

Elevrc Desc:

Location Source Date: Improvement Location Source:

Improvement Location Method:

Source Revision Comment:

Supplier Comment:

Overburden and Bedrock

Materials Interval

Formation ID: 930992030

Layer: Color: 3 General Color: **BLUE** 05 Mat1: Most Common Material: CLAY

Mat2: Mat2 Desc: Mat3: Mat3 Desc:

Formation Top Depth: 0 92 Formation End Depth: Formation End Depth UOM:

Overburden and Bedrock

Materials Interval

930992031 Formation ID: Layer: 2 Color: General Color: **GREY**

Mat1: 15 Most Common Material: LIMESTONE

Mat2: Mat2 Desc: Mat3: Mat3 Desc:

Formation Top Depth: 92 Formation End Depth: 97 Formation End Depth UOM: ft

Method of Construction & Well

<u>Use</u>

Method Construction ID: 961501511 **Method Construction Code:**

Method Construction: Diamond

Other Method Construction:

Pipe Information

Pipe ID: 10572124

Casing No: Comment:

Alt Name:

Construction Record - Casing

Casing ID: 930039971 Layer:

Material:

Open Hole or Material: **OPEN HOLE**

Depth From:

Depth To: 97 Casing Diameter: 2 Casing Diameter UOM: inch

Casing Depth UOM:

Construction Record - Casing

 Casing ID:
 930039970

 Layer:
 1

 Material:
 1

ft

ft

Open Hole or Material: STEEL
Depth From:
Depth To: 95
Casing Diameter: 2
Casing Diameter UOM: inch

Results of Well Yield Testing

Casing Depth UOM:

Pump Test ID: 991501511

Pump Set At:
Static Level: 1
Final Level After Pumping: 20
Recommended Pump Depth: 20
Pumping Rate: 10

Flowing Rate:
Recommended Pump Rate:
6
Levels UOM: ft
Rate UOM: GPM

Water State After Test Code:

Water State After Test:

Pumping Test Method:

Pumping Duration HR:

Pumping Duration MIN:

O

Flowing:

No

Water Details

23

Audit No:

Water ID: 933454221

Layer: 1
Kind Code: 1

Kind: FRESH
Water Found Depth: 97
Water Found Depth UOM: ft

Well ID: 1501502

Construction Date:

1 of 1

Primary Water Use: Domestic

Sec. Water Use: 0

Final Well Status: Water Supply

Water Type: Casing Material:

Tag: Construction Method:

Elevation (m): Elevation Reliability: Depth to Bedrock: Well Depth:

Overburden/Bedrock: Pump Rate: Static Water Level: Data Entry Status:

lot 1 con 4

ON

Data Src:

Date Received: 8/15/1961 Selected Flag: Yes

Abandonment Rec:

Contractor: 1504 Form Version: 1

Owner: Street Name:

Site Info:

County: OTTAWA

Municipality: GLOUCESTER TOWNSHIP

WWIS

Order No: 20311700170

Lot: 001 Concession: 04 Concession Name: OF

Easting NAD83: Northing NAD83:

ESE/151.0

89.9 / 1.86

Flowing (Y/N): Zone:

Flow Rate: UTM Reliability:

Clear/Cloudy:

PDF URL (Map): https://d2khazk8e83rdv.cloudfront.net/moe_mapping/downloads/2Water/Wells_pdfs/150\1501502.pdf

Bore Hole Information

 Bore Hole ID:
 10023545
 Elevation:
 87.66822

 DP2BR:
 78
 Elevrc:

 Spatial Status:
 Zone:
 18

 Code OB:
 r
 East83:
 461330.8

 Code OB Desc:
 Bedrock
 North83:
 5031707

Open Hole: Org CS: Cluster Kind: UTMRC:

Date Completed: 5/11/1961 UTMRC Desc: margin of error : 100 m - 300 m

Remarks: Location Method: p5
Elevrc Desc:

Location Source Date: Improvement Location Source: Improvement Location Method: Source Revision Comment: Supplier Comment:

Overburden and Bedrock
Materials Interval

Formation ID: 930992008

 Layer:
 3

 Color:
 6

 General Color:
 BROWN

 Mat1:
 17

Most Common Material: SHALE Mat2:
Mat2 Desc:

Mat3 Desc:
Formation Top Depth: 78
Formation End Depth: 85

Formation End Depth: 85
Formation End Depth UOM: ft

Overburden and Bedrock

Materials Interval

Mat3:

Formation ID: 930992009

 Layer:
 4

 Color:
 2

 General Color:
 GREY

 Mat1:
 15

Most Common Material: LIMESTONE

Mat2: Mat2 Desc: Mat3: Mat3 Desc:

Formation Top Depth: 85
Formation End Depth: 87
Formation End Depth UOM: ft

Overburden and Bedrock

Materials Interval

Formation ID: 930992007

2 Layer: Color: 3 BLUE General Color: Mat1: 05 Most Common Material: CLAY

Mat2: Mat2 Desc: Mat3: Mat3 Desc:

Formation Top Depth: 10 Formation End Depth: 78 Formation End Depth UOM:

Overburden and Bedrock

Materials Interval

Formation ID: 930992006

Layer: Color:

General Color:

Mat1: 09

Most Common Material: MEDIUM SAND

Mat2: Mat2 Desc: Mat3: Mat3 Desc:

0 Formation Top Depth: 10 Formation End Depth: Formation End Depth UOM: ft

Method of Construction & Well

<u>Use</u>

Method Construction ID: 961501502

Method Construction Code:

Method Construction: Diamond

Other Method Construction:

Pipe Information

Pipe ID: 10572115

Casing No: Comment: Alt Name:

Construction Record - Casing

Casing ID: 930039957

Layer: Material: STEEL Open Hole or Material:

Depth From: Depth To: 87 Casing Diameter: 2 Casing Diameter UOM: inch Casing Depth UOM:

Results of Well Yield Testing

Pump Test ID: 991501502

Pump Set At:

15 Static Level:

Number of Direction/ Elev/Diff Site DΒ Map Key Records Distance (m) (m) Final Level After Pumping: 25 Recommended Pump Depth: 25 **Pumping Rate:** 8 Flowing Rate: Recommended Pump Rate: 8 Levels UOM: ft Rate UOM: **GPM** Water State After Test Code: Water State After Test: **CLEAR** Pumping Test Method: **Pumping Duration HR:** 1 **Pumping Duration MIN:** 0 Flowing: No Water Details Water ID: 933454212 Layer: 1 Kind Code: 1 **FRESH** Kind: Water Found Depth: 87

24 1 of 1 ESE/168.7 89.7 / 1.73
ON
BORE

Depositional Gen:

45.437592

 Borehole ID:
 616273
 Inclin FLG:
 No

 OGF ID:
 215517062
 SP Status:
 Initial Entry

 Status:
 Surv Elev:
 No

 Type:
 Borehole
 Piezometer:
 No

Use: Primary Name:
Completion Date: JUL-1966 Municipality:
Static Water Level: Lot:

ft

Static Water Level:
Primary Water Use:
Sec. Water Use:
Latitude DD:

 Total Depth m:
 32
 Longitude DD:
 -75.494536

 Depth Ref:
 Ground Surface
 UTM Zone:
 18

 Depth Elev:
 Easting:
 461321

 Drill Method:
 Northing:
 5031682

Orig Ground Elev m:87.8Location Accuracy:Elev Reliabil Note:Accuracy:Not Applicable

Concession: Location D: Survey D: Comments:

DEM Ground Elev m:

Water Found Depth UOM:

Borehole Geology Stratum

Geology Stratum ID: 218403525 Mat Consistency: Top Depth: Material Moisture: 0 Bottom Depth: 29.6 Material Texture: Material Color: Blue Non Geo Mat Type: Material 1: Clay Geologic Formation: Material 2: Geologic Group: Material 3: Geologic Period:

Material 4: Gsc Material Description:

Stratum Description: CLAY. BLUE.

87.7

Geology Stratum ID:218403527Mat Consistency:Top Depth:31.4Material Moisture:Bottom Depth:32Material Texture:

Material Color:GreyNon Geo Mat Type:Material 1:LimestoneGeologic Formation:Material 2:Geologic Group:Material 3:Geologic Period:Material 4:Depositional Gen:

Gsc Material Description:

Stratum Description: LIMESTONE. GREY. 00105GREY. 00089OCITY = 5000. BEDROCK. SEISMIC VELOCITY = 13000. K.

Geology Stratum ID: 218403526 Mat Consistency: Top Depth: 29.6 Material Moisture: **Bottom Depth:** 31.4 Material Texture: Material Color: Non Geo Mat Type: Gravel Material 1: Geologic Formation: Material 2: Geologic Group: Material 3: Geologic Period: Material 4: Depositional Gen:

Gsc Material Description:

Stratum Description: GRAVEL.

Source

Source Type: Data Survey Source Appl: Spatial/Tabular

Source Orig:Geological Survey of CanadaSource Iden:1Source Date:1956-1972Scale or Res:VariesConfidence:Horizontal:NAD27

Observatio: Verticalda: Mean Average Sea Level

Source Name: Urban Geology Automated Information System (UGAIS)
Source Details: File: OTTAWA2.txt RecordID: 08781 NTS_Sheet:

Confiden 1:

Source List

Source Identifier: 1 Horizontal Datum: NAD27

Source Type:Data SurveyVertical Datum:Mean Average Sea LevelSource Date:1956-1972Projection Name:Universal Transverse Mercator

Scale or Resolution: Varies
Source Name: Urban Geology Automated Information System (UGAIS)

Source Originators: Geological Survey of Canada

25 1 of 1 ESE/168.8 89.7 / 1.73 lot 1 con 4 WWIS

Order No: 20311700170

Well ID: 1501513 Data Entry Status:

Construction Date: Data Src: 1

Primary Water Use:DomesticDate Received:12/14/1966Sec. Water Use:0Selected Flag:Yes

Final Well Status:Water SupplyAbandonment Rec:Water Type:Contractor:1504Casing Material:Form Version:1

Audit No: Owner:
Tag: Street Name:

Construction Method: County: OTTAWA

Elevation (m):Municipality:GLOUCESTER TOWNSHIPElevation Reliability:Site Info:

 Depth to Bedrock:
 Lot:
 001

 Well Depth:
 Concession:
 04

 Overburden/Bedrock:
 Concession Name:
 OF

Overburden/Bedrock:Concession Name:Concession Name:Pump Rate:Easting NAD83:Static Water Level:Northing NAD83:Flowing (Y/N):Zone:

Flow Rate: UTM Reliability: Clear/Cloudy:

PDF URL (Map):

https://d2khazk8e83rdv.cloudfront.net/moe_mapping/downloads/2Water/Wells_pdfs/150\1501513.pdf

87.665588

461320.8

margin of error: 100 m - 300 m

Order No: 20311700170

5031682

18

р5

Elevation:

Elevrc:

East83:

North83:

Org CS:

UTMRC:

UTMRC Desc:

Location Method:

Zone:

Bore Hole Information

Bore Hole ID: 10023556 DP2BR: 103

Spatial Status:

Code OB:

Code OB Desc: Bedrock

Open Hole:

Cluster Kind:

Date Completed: 7/3/1966

Remarks: Elevrc Desc:

Location Source Date:

Improvement Location Source: Improvement Location Method: Source Revision Comment: **Supplier Comment:**

Overburden and Bedrock

Materials Interval

930992037 Formation ID:

Layer:

Color:

General Color:

Mat1: 11

Most Common Material: **GRAVEL**

Mat2: Mat2 Desc: Mat3: Mat3 Desc:

Formation Top Depth: 97 Formation End Depth: 103 Formation End Depth UOM: ft

Overburden and Bedrock

Materials Interval

Formation ID: 930992036

Layer: Color: 3 General Color: **BLUE** Mat1: 05 Most Common Material: CLAY

Mat2: Mat2 Desc: Mat3: Mat3 Desc:

Formation Top Depth: 0 97 Formation End Depth: Formation End Depth UOM:

Overburden and Bedrock

Materials Interval

Formation ID: 930992038

Layer: 3 Color: 2 General Color: **GREY** Mat1: 15

Most Common Material: LIMESTONE

Mat2: Mat2 Desc: Mat3: Mat3 Desc:

Formation Top Depth: 103
Formation End Depth: 105
Formation End Depth UOM: ft

Method of Construction & Well

<u>Use</u>

Method Construction ID: 961501513

Method Construction Code:

Method Construction: Diamond

Other Method Construction:

Pipe Information

Pipe ID: 10572126

Casing No:

Comment: Alt Name:

Construction Record - Casing

Casing ID: 930039973

Layer: 1
Material: 1
Open Hole or Material: STEEL

Depth From:

Depth To: 105
Casing Diameter: 2
Casing Diameter UOM: inch
Casing Depth UOM: ft

Results of Well Yield Testing

Pump Test ID: 991501513

Pump Set At:

Static Level: 1
Final Level After Pumping: 20
Recommended Pump Depth: 20
Pumping Rate: 10
Flowing Rate:

Recommended Pump Rate: 6
Levels UOM: ft
Rate UOM: GPM
Water State After Test Code: 1
Water State After Test: CLEAR
Pumping Test Method: 1
Pumping Duration HR: 2

Pumping Duration HR:2Pumping Duration MIN:0Flowing:No

Water Details

Water Found Depth:

Water ID: 933454223

 Layer:
 1

 Kind Code:
 1

 Kind:
 FRESH

Order No: 20311700170

105

Water Found Depth UOM:

1 of 1 ESE/182.1 89.9 / 1.87 lot 1 con 4 26 **WWIS** ON

Well ID: 1501503 Data Entry Status:

ft

Construction Date: Data Src:

8/15/1961 Domestic Primary Water Use: Date Received: Sec. Water Use: Selected Flag: Yes

Final Well Status: Water Supply Abandonment Rec: Water Type: Contractor: 1504

Casing Material: Form Version: Audit No: Owner: Street Name: Tag:

Construction Method: **OTTAWA** County: Elevation (m):

Municipality: **GLOUCESTER TOWNSHIP** Elevation Reliability: Site Info:

001 Depth to Bedrock: Lot: Well Depth: Concession: 04 Overburden/Bedrock: Concession Name: OF

Pump Rate: Easting NAD83: Static Water Level: Northing NAD83:

Zone: Flowing (Y/N):

Flow Rate: UTM Reliability: Clear/Cloudy:

PDF URL (Map): https://d2khazk8e83rdv.cloudfront.net/moe_mapping/downloads/2Water/Wells_pdfs/150\1501503.pdf

Bore Hole Information

Bore Hole ID: 10023546 Elevation: 87.44947

DP2BR: 85 Elevrc: Spatial Status: Zone:

18 461350.8 Code OB: East83: Code OB Desc: **Bedrock** North83: 5031682

Org CS: Open Hole: Cluster Kind: UTMRC:

Date Completed: 5/18/1961 **UTMRC Desc:** margin of error: 100 m - 300 m Remarks: Location Method: p5

Order No: 20311700170

Elevrc Desc: Location Source Date:

Improvement Location Source: Improvement Location Method:

Source Revision Comment:

Supplier Comment:

Overburden and Bedrock

Materials Interval

Formation ID: 930992011

Layer: 2 Color: 3 General Color: **BLUE** Mat1: 05 Most Common Material: CLAY

Mat2: Mat2 Desc: Mat3: Mat3 Desc:

Formation Top Depth: 6 Formation End Depth: 85 Formation End Depth UOM: ft

Overburden and Bedrock

Materials Interval

Formation ID: 930992010

Layer: 1

Color:

General Color:

Mat1: 09

Most Common Material: MEDIUM SAND

Mat2: Mat2 Desc: Mat3: Mat3 Desc:

Formation Top Depth: 0
Formation End Depth: 6
Formation End Depth UOM: ft

Overburden and Bedrock

Materials Interval

Formation ID: 930992012

Layer: 3

Color:

General Color:

Mat1: 17

Most Common Material: SHALE

Mat2: Mat2 Desc: Mat3: Mat3 Desc:

Formation Top Depth: 85
Formation End Depth: 91
Formation End Depth UOM: ft

Method of Construction & Well

<u>Use</u>

Method Construction ID: 961501503

Method Construction Code:

Method Construction: Diamond

Other Method Construction:

Pipe Information

Pipe ID: 10572116

Casing No:

Comment: Alt Name:

Construction Record - Casing

Casing ID: 930039958

Layer: 1
Material: 1

Open Hole or Material: STEEL
Depth From: 91
Casing Diameter: 2
Casing Diameter UOM: inch

Мар Кеу	Number Records		Elev/Diff) (m)	Site		DB
Results of V	Vell Yield Tes	eting				
Pump Test I Pump Set A		991501503				
Static Level:		15				
	After Pumpin					
	ded Pump De	5				
Pumping Ra		8				
Flowing Rat						
•	ded Pump Ra	nte: 6				
Levels UOM	-	ft				
Rate UOM:	-	GPM				
Water State	After Test Co	ode: 1				
Water State		CLEAR				
Pumping Te	st Method:	1				
Pumping Du		2				
Pumping Du		0				
Flowing:		No				
Water Detail	<u>ls</u>					
Water ID:		933454213				
Layer:		1				
Kind Code:		1				
Kind:		FRESH				
Water Found	d Depth:	91				
	d Depth UOM					
<u>27</u>	1 of 1	ESE/255.0	89.2 / 1.19	2401-2419 Mer Bleue Ottawa ON		EHS
Order No:		20180208075		Nearest Intersection:		
Status:		C		Municipality:		
Report Type	٠.	Custom Report		Client Prov/State:	ON	
Report Date		05-MAR-18		Search Radius (km):	.25	
Date Receiv		08-FEB-18		X:	-75.492038	
Previous Sit		00 1 2 5 10		γ. Υ:	45.43813	
Lot/Building				7.	45.45015	
•	nfo Ordered:	Fire Insur. Maps	and/or Site Plans; (City Directory; Aerial Photos		
<u>28</u>	1 of 1	SW/267.3	85.5 / -2.51	Renaud Road Ottawa ON		EHS
Order No:		20130927012		Nearest Intersection:		
Status:		C		Municipality:		
Report Type	٠.	Standard Report		Client Prov/State:	ON	
Report Date		03-OCT-13		Search Radius (km):	.25	
Date Receiv		27-SEP-13		X:	-75.50319	
Previous Sit		27 021 10		Y:	45.436366	
Lot/Building				••		
	nfo Ordered:	Fire Insur. Maps	and/or Site Plans; 1	Title Searches; Topographic N	Maps; City Directory; Aerial Photos	
			,		•	
29	1 of 1	SE/279.4	89.9 / 1.87			
<u></u> -		3 <u>2</u> 13.7	00.07 1.01	ON		BORE
Borehole ID	•	616271		Inclin FLG:	No	
OGF ID:	-	215517060		SP Status:	Initial Entry	
Status:				Surv Elev:	No	
Type:		Borehole		Piezometer:	No	
Use:				Primary Name:		
Completion	Date:	MAY-1961		Municipality:		

Piezometer: Primary Name: Municipality:

Order No: 20311700170

Completion Date:

Static Water Level: Primary Water Use:

Sec. Water Use:

Total Depth m: 27.1

Depth Ref: Ground Surface

Depth Elev: Drill Method:

Orig Ground Elev m: 86.9
Elev Reliabil Note:

DEM Ground Elev m: 87.4

Concession: Location D: Survey D: Comments: Lot:

Township:

Latitude DD: 45.436695 **Longitude DD:** -75.493889

 UTM Zone:
 18

 Easting:
 461371

 Northing:
 5031582

Location Accuracy:

Mat Consistency: Material Moisture:

Material Texture:

Geologic Group:

Geologic Period:

Depositional Gen:

Mat Consistency: Material Moisture:

Material Texture:

Geologic Group:

Geologic Period:

Depositional Gen:

Mat Consistency:

Material Moisture:

Non Geo Mat Type:

Geologic Formation: Geologic Group:

Material Texture:

Geologic Period:

Depositional Gen:

Mat Consistency:

Material Moisture:

Material Texture:

Geologic Group:

Geologic Period:

Depositional Gen:

Order No: 20311700170

Non Geo Mat Type:

Geologic Formation:

Non Geo Mat Type:

Geologic Formation:

Non Geo Mat Type:

Geologic Formation:

Accuracy: Not Applicable

Borehole Geology Stratum

Geology Stratum ID: 218403520
Top Depth: 3
Bottom Depth: 24.4
Material Color: Blue
Material 1: Clay
Material 2:

Material 2: Material 3: Material 4:

Gsc Material Description:

Stratum Description:

 Geology Stratum ID:
 218403521

 Top Depth:
 24.4

 Bottom Depth:
 26.5

 Material Color:
 Brown

 Material 1:
 Shale

Material 1: Material 2: Material 3: Material 4:

Gsc Material Description:

Stratum Description: SHALE. BROWN.

CLAY. BLUE.

Geology Stratum ID: 218403519
Top Depth: 0
Bottom Depth: 3
Material Color:
Material 1: Sand

Material 1: Material 2: Material 3: Material 4:

Gsc Material Description:

Stratum Description: SAND.

Geology Stratum ID: 218403522
Top Depth: 26.5
Bottom Depth: 27.1
Material Color: Dark
Material 1: Limestone
Material 2:

Material 2: Material 3: Material 4:

Gsc Material Description:

Stratum Description: LIMESTONE. GREY. 00089OCITY = 5000. BEDROCK. SEISMIC VELOCITY = 13000. K. DARK, GREY, SOUN

**Note: Many records provided by the department have a truncated [Stratum Description] field.

Source

Number of Direction/ Elev/Diff Site DΒ Map Key Records Distance (m) (m)

Spatial/Tabular Source Type: **Data Survey** Source Appl:

Source Orig: Geological Survey of Canada Source Iden: Varies Source Date: 1956-1972 Scale or Res: NAD27 Confidence: Horizontal:

Observatio: Verticalda: Mean Average Sea Level

Source Name: Urban Geology Automated Information System (UGAIS) Source Details: File: OTTAWA2.txt RecordID: 08779 NTS_Sheet:

Confiden 1:

Source List

NAD27 Source Identifier: Horizontal Datum:

Data Survey Mean Average Sea Level Source Type: Vertical Datum: Source Date: 1956-1972 Projection Name: Universal Transverse Mercator

Scale or Resolution: Varies Source Name: Urban Geology Automated Information System (UGAIS)

Source Originators: Geological Survey of Canada

30 1 of 1 SE/279.5 89.9 / 1.87 lot 1 con 4 **WWIS** ON

OTTAWA

Order No: 20311700170

Well ID: 1501501 Data Entry Status:

Construction Date: Data Src:

8/15/1961 Primary Water Use: Domestic Date Received: Sec. Water Use: Selected Flag: Yes Final Well Status: Water Supply Abandonment Rec:

Water Type: Contractor: 1504 Casing Material: Form Version: 1 Audit No: Owner:

Tag: Street Name: **Construction Method:** County:

Elevation (m): Municipality: **GLOUCESTER TOWNSHIP**

Elevation Reliability: Site Info: Depth to Bedrock: Lot: 001 Well Depth: Concession: 04 Overburden/Bedrock: OF

Concession Name: Pump Rate: Easting NAD83: Static Water Level: Northing NAD83: Flowing (Y/N): Zone: Flow Rate: UTM Reliability:

https://d2khazk8e83rdv.cloudfront.net/moe_mapping/downloads/2Water/Wells_pdfs/150\1501501.pdf PDF URL (Map):

Bore Hole Information

Clear/Cloudy:

10023544 Bore Hole ID: Elevation: 87.373435

DP2BR: 80 Elevrc: Spatial Status: Zone: 18 Code OB: East83: 461370.8 Code OB Desc: **Bedrock** 5031582

North83: Open Hole: Org CS:

Cluster Kind: UTMRC: UTMRC Desc: Date Completed: 5/10/1961 margin of error: 100 m - 300 m

Remarks: Location Method:

Elevrc Desc:

Location Source Date: Improvement Location Source:

Source Revision Comment: Supplier Comment:

Improvement Location Method:

Overburden and Bedrock

Materials Interval

Formation ID: 930992004

 Layer:
 3

 Color:
 6

 General Color:
 BROWN

 Mat1:
 17

 Most Common Material:
 SHALE

Mat2: Mat2 Desc: Mat3: Mat3 Desc:

Formation Top Depth: 80
Formation End Depth: 87
Formation End Depth UOM: ft

Overburden and Bedrock

Materials Interval

Formation ID: 930992002

Layer:

Color:

General Color:

Mat1: 09

Most Common Material: MEDIUM SAND

Mat2: Mat2 Desc: Mat3: Mat3 Desc:

Formation Top Depth: 0
Formation End Depth: 10
Formation End Depth UOM: ft

Overburden and Bedrock

Materials Interval

Formation ID: 930992005

 Layer:
 4

 Color:
 2

 General Color:
 GREY

 Mat1:
 15

Most Common Material: LIMESTONE

Mat2: Mat2 Desc: Mat3: Mat3 Desc:

Formation Top Depth: 87
Formation End Depth: 89
Formation End Depth UOM: ft

Overburden and Bedrock

Materials Interval

Formation ID: 930992003

 Layer:
 2

 Color:
 3

 General Color:
 BLUE

 Mat1:
 05

 Most Common Material:
 CLAY

Mat2: Mat2 Desc: Mat3:

Mat3 Desc:

Formation Top Depth: 10
Formation End Depth: 80
Formation End Depth UOM: ft

Method of Construction & Well

<u>Use</u>

Method Construction ID:961501501Method Construction Code:7

Method Construction: Diamond

Other Method Construction:

Pipe Information

 Pipe ID:
 10572114

 Casing No:
 1

Comment: Alt Name:

Construction Record - Casing

Casing ID: 930039956

Layer: 1
Material: 1

Open Hole or Material:
Depth From:
Depth To:
Casing Diameter:
Casing Depth UOM:

STEEL

89

Casing Diameter:
2

Casing Diameter UOM:
ft

Results of Well Yield Testing

Pump Test ID: 991501501

Pump Set At:

Static Level: 15
Final Level After Pumping: 25
Recommended Pump Depth: 25
Pumping Rate: 8
Flowing Rate:
Recommended Pump Rate: 8
Levels UOM: 15

Levels UOM:
Rate UOM:
GPM
Water State After Test Code:
Water State After Test:
CLEAR
Pumping Test Method:
Pumping Duration HR:
Pumping Duration MIN:
Flowing:
No

Water Details

Water ID: 933454211

Layer: 1
Kind Code: 1

Kind: FRESH
Water Found Depth: 89
Water Found Depth UOM: ft

Map Key	Numbe Record		Direction/ Distance (m	Elev/Diff n) (m)	Site		DB
<u>31</u>	1 of 1		ESE/286.0	89.9 / 1.88	Franick Road Servic 2419 Mer Bleu Road Ottawa ON K4A 3V9	1	GEN
Generator No	o:	ON69460	007		PO Box No:		
Status: Approval Yea Contam. Fac MHSW Facili	ility:	05,06			Country: Choice of Contact: Co Admin: Phone No Admin:		
SIC Code: SIC Descript	tion:	561730	Landscaping Ser	vices			
Detail(s)							
Waste Class Waste Class			212 ALIPHATIC SOL	VENTS			
Waste Class Waste Class			252 WASTE OILS &	LUBRICANTS			
<u>32</u>	1 of 1		N/290.4	89.4 / 1.35	City of Ottawa Mer Bleue Rd and B Ottawa ON K2G 6J8		ECA
Approval No Approval Da Status: Record Type Link Source: SWP Area Na Approval Type Project Type Address: Full Address	te: e: : ame: pe: e:	6579-9X: 2015-06- Approved ECA IDS	ECA-MUNICIPAL MUNICIPAL AND Mer Bleue Rd an	L AND PRIVATE SI D PRIVATE SEWAO d Brian Coburn Blv essenvironment.ene	GE WORKS	6-9X3Q6H-14.pdf	
<u>33</u>	1 of 1		ESE/293.2	89.9 / 1.88	lot 4 con 11 ON		wwis
Well ID: Construction Primary Wate Sec. Water U Final Well St Water Type: Casing Mate Audit No: Tag: Construction Elevation (m Elevation Re Depth to Bed Well Depth: Overburden/ Pump Rate: Static Water Flowing (Y/N Flow Rate: Clear/Cloudy	er Use: Use: Use: Use: Use: Use: Use: Use:	1512413 Livestock 0 Water Su	<		Data Entry Status: Data Src: Date Received: Selected Flag: Abandonment Rec: Contractor: Form Version: Owner: Street Name: County: Municipality: Site Info: Lot: Concession: Concession Name: Easting NAD83: Northing NAD83: Zone: UTM Reliability:	1 4/24/1973 Yes 1504 1 OTTAWA CUMBERLAND TOWNSHIP 004 11 CON	

PDF URL (Map): https://d2khazk8e83rdv.cloudfront.net/moe_mapping/downloads/2Water/Wells_pdfs/151\1512413.pdf

Bore Hole Information

Bore Hole ID: 10034404 **DP2BR:** 116

Spatial Status:

Code OB:

Code OB Desc: Bedrock

Open Hole:

Cluster Kind:

Date Completed: 12/1/1972

Remarks: Elevrc Desc:

Location Source Date:

Improvement Location Source: Improvement Location Method: Source Revision Comment: Supplier Comment:

Overburden and Bedrock

Materials Interval

Formation ID: 931020568

 Layer:
 4

 Color:
 2

 General Color:
 GREY

 Mat1:
 26

 Most Common Material:
 ROCK

Mat2: Mat2 Desc: Mat3: Mat3 Desc:

Formation Top Depth: 116
Formation End Depth: 118
Formation End Depth UOM: ft

Overburden and Bedrock

Materials Interval

Formation ID: 931020566

 Layer:
 2

 Color:
 3

 General Color:
 BLUE

 Mat1:
 05

 Most Common Material:
 CLAY

Mat2: Mat2 Desc: Mat3: Mat3 Desc:

Formation Top Depth: 10
Formation End Depth: 95
Formation End Depth UOM: ft

Overburden and Bedrock

Materials Interval

Formation ID: 931020565

 Layer:
 1

 Color:
 7

 General Color:
 RED

 Mat1:
 05

 Most Common Material:
 CLAY

Mat2: Mat2 Desc: **Elevation:** 87.898361

Elevrc:

 Zone:
 18

 East83:
 461450.8

 North83:
 5031612

Org CS:

UTMRC: 4

UTMRC Desc: margin of error: 30 m - 100 m

Location Method: p4

Mat3: Mat3 Desc:

Formation Top Depth: 0
Formation End Depth: 10
Formation End Depth UOM: ft

Overburden and Bedrock

Materials Interval

Formation ID: 931020567

 Layer:
 3

 Color:
 2

 General Color:
 GREY

 Mat1:
 11

 Most Common Material:
 GRAVEL

Mat2: Mat2 Desc: Mat3: Mat3 Desc:

Formation Top Depth: 95
Formation End Depth: 116
Formation End Depth UOM: ft

Method of Construction & Well

<u>Use</u>

Method Construction ID:961512413Method Construction Code:1

Method Construction: Cable Tool

Other Method Construction:

Pipe Information

Pipe ID: 10582974

Casing No: 1
Comment:

Alt Name:

Construction Record - Casing

Casing ID: 930060977

Layer: 1
Material: 1

Open Hole or Material: STEEL

Depth From:

Depth To:116Casing Diameter:6Casing Diameter UOM:inchCasing Depth UOM:ft

Construction Record - Casing

Casing ID: 930060978

Layer: 2 Material: 4

Open Hole or Material: OPEN HOLE

Depth From:

Depth To: 118

Casing Diameter:

Casing Diameter UOM: inch Casing Depth UOM: ft

Results of Well Yield Testing

Pump Test ID: 991512413

Pump Set At:

2 Static Level: Final Level After Pumping: 8 Recommended Pump Depth: 25 24 Pumping Rate: Flowing Rate: Recommended Pump Rate: 6 Levels UOM: ft Rate UOM: **GPM** Water State After Test Code: Water State After Test: **CLEAR Pumping Test Method:** 2 **Pumping Duration HR:** Pumping Duration MIN: 0

Draw Down & Recovery

Flowing:

Pump Test Detail ID:934377450Test Type:Draw DownTest Duration:30

No

 Test Duration:
 30

 Test Level:
 8

 Test Level UOM:
 ft

Draw Down & Recovery

Pump Test Detail ID:934098056Test Type:Draw DownTest Duration:15

 Test Duration:
 15

 Test Level:
 5

 Test Level UOM:
 ft

Draw Down & Recovery

Pump Test Detail ID:934647775Test Type:Draw Down

Test Duration: 45
Test Level: 8
Test Level UOM: ft

Draw Down & Recovery

Pump Test Detail ID:934895931Test Type:Draw Down

Test Duration: 60
Test Level: 8
Test Level UOM: ft

Water Details

Water ID: 933467869

 Layer:
 1

 Kind Code:
 1

 Kind:
 FRESH

 Water Found Depth:
 118

 Water Found Depth UOM:
 ft

Unplottable Summary

Total: 48 Unplottable sites

DB	Company Name/Site Name	Address	City	Postal
CA	Richcraft Homes Ltd.		Ottawa ON	
CA	City of Ottawa	Mer Bleue Rd (Innes Rd 700m south)	Ottawa ON	
CA	Richcraft Homes Ltd.		Ottawa ON	
CA	Claridge Homes (Carson) Inc.	Renaud Rd	Ottawa ON	
CA	Minto Communities Inc.	Ward 21	Ottawa ON	
CA	Minto Communities Inc.	Ward 21	Ottawa ON	
CA	Ashcroft Homes - Eastboro Inc.	Renaud Road	Ottawa ON	
CA	Minto Communities Inc.		Ottawa ON	
CA	Ashcroft Homes - Eastboro Inc.	Renaud Road	Ottawa ON	
CA	Ashcroft Homes - Eastboro Inc.	Renaud Road	Ottawa ON	
CA	City of Ottawa	Mer Bleue Rd (Innes Rd 700m south)	Ottawa ON	
CA	Minto Communities Inc.	Part 3, RP 4R-7806, Ward (2), Orleans	Ottawa ON	
CA	Richcraft Homes Ltd.		Ottawa ON	
CA	Richcraft Homes Ltd.		Ottawa ON	
CA	Richcraft Homes Ltd.		Ottawa ON	
DTNK	SUPERIOR PROPANE INC	LOT 2 CON 3	NEPEAN TWP OTTAWA ON	M1E 2N4
EBR	Richcraft Homes Ltd.	Ottawa, ON Canada	ON	
EBR	Minto Communities Inc.	Ottawa, Ontario CITY OF OTTAWA	ON	

ECA	Minto Communities Inc.		Ottawa ON	K1P 0B6
ECA	Minto Communities Inc.		Ottawa ON	K1P 0B6
ECA	Richcraft Homes Ltd.		Ottawa ON	K1G 4K1
ECA	Minto Communities Inc.		Ottawa ON	K1P 0B6
ECA	Minto Communities Inc.		Ottawa ON	K1P 0B6
ECA	Richcraft Homes Ltd.		Ottawa ON	K1G 4K1
ECA	Minto Communities Inc.		Ottawa ON	K1P 0B6
ECA	Minto Communities Inc.		Ottawa ON	K1P 0B6
ECA	Minto Communities Inc.		Ottawa ON	K1P 0B6
ECA	Minto Communities Inc.		Ottawa ON	K1P 0B6
ECA	Minto Communities Inc.		Ottawa ON	K1P 0B6
ECA	Minto Communities Inc.		Ottawa ON	K1P 0B6
ECA	Richcraft Homes Ltd.		Ottawa ON	K1G 4K1
ECA	Richcraft Homes Ltd.		Ottawa ON	K1G 4K1
ECA	Minto Communities Inc.		Ottawa ON	K1P 0B6
ECA	Minto Communities Inc.		Ottawa ON	K1P 0B6
ECA	Minto Communities Inc.		Ottawa ON	K1P 0B6
ECA	Minto Communities Inc.		Ottawa ON	K1P 0B6
ECA	City of Ottawa	Brian Coburn Blvd Navan Road	Ottawa ON	K2G 6J8
ECA	Minto Communities Inc.		Ottawa ON	K1P 0B6
ECA	Minto Communities Inc.		Ottawa ON	K1P 0B6
PTTW	Minto Communities Inc.		ON	
PTTW	Minto Communities Inc.		ON	

WWIS	con 4	ON
WWIS	con 4	ON
WWIS	con 4	ON
WWIS	con 3	ON
WWIS	con 4	ON
WWIS	con 11	ON
WWIS	con 3	ON

Unplottable Report

Site: Richcraft Homes Ltd.

Ottawa ON

Database:

 Certificate #:
 9080-5UYQRL

 Application Year:
 2004

 Issue Date:
 1/8/2004

Approval Type: Municipal and Private Sewage Works

Approved

Status:

Application Type: Client Name: Client Address: Client City: Client Postal Code: Project Description: Contaminants: Emission Control:

Site: City of Ottawa

Mer Bleue Rd (Innes Rd 700m south) Ottawa ON

Database:

Database:

 Certificate #:
 8790-6VKTPK

 Application Year:
 2007

 Issue Date:
 4/26/2007

Approval Type: Municipal and Private Sewage Works

Status: Approved

Application Type: Client Name: Client Address: Client City: Client Postal Code: Project Description.

Project Description: Contaminants: Emission Control:

Site: Richcraft Homes Ltd.

Ottawa ON

7432-7UVKBU 2009 8/13/2009

Approval Type: Municipal and Private Sewage Works

Status: Approved

Application Type: Client Name: Client Address: Client City: Client Postal Code: Project Description: Contaminants: Emission Control:

Certificate #: Application Year:

Issue Date:

Site: Claridge Homes (Carson) Inc.

Renaud Rd Ottawa ON

Database:

Order No: 20311700170

Certificate #: 6667-7P8R2K

Application Year:2009Issue Date:2/13/2009

Approval Type: Municipal and Private Sewage Works

Status:

Application Type: Client Name: Client Address: Client City: Client Postal Code: Project Description: Contaminants:

Emission Control:

Municipal and Private Sewage Works Approved

Database:

Database:

CA

<u>Site:</u> Minto Communities Inc.

Ward 21 Ottawa ON

 Certificate #:
 6616-7XYSBE

 Application Year:
 2009

 Issue Date:
 12/4/2009

Approval Type: Municipal and Private Sewage Works

Status: Approved

Application Type: Client Name: Client Address: Client City: Client Postal Code: Project Description:

Contaminants: Emission Control:

Site: Minto Communities Inc.

Ward 21 Ottawa ON

 Certificate #:
 3852-7XHSD6

 Application Year:
 2009

 Issue Date:
 11/10/2009

Approval Type: Municipal and Private Sewage Works

Status:

Application Type: Client Name: Client Address: Client City: Client Postal Code: Project Description: Contaminants: Emission Control: Approved

<u>Site:</u> Ashcroft Homes - Eastboro Inc.

Renaud Road Ottawa ON

 Certificate #:
 1462-8E5P3N

 Application Year:
 2011

 Issue Date:
 2/23/2011

Approval Type: Municipal and Private Sewage Works

Status: Approved

Application Type: Client Name: Client Address: Client City: Client Postal Code:

Client Postal Code: Project Description: Contaminants: Emission Control: Database: CA

Site: Minto Communities Inc. Database:

Ottawa ON

Certificate #: 3058-7JZKTF 2008 Application Year: Issue Date: 10/7/2008

Approval Type: Municipal and Private Sewage Works

Status: Approved

Application Type: Client Name: Client Address: Client City: Client Postal Code: Project Description: Contaminants: **Emission Control:**

Site: Ashcroft Homes - Eastboro Inc.

Renaud Road Ottawa ON

Certificate #: 2240-8ERLQE

Application Year: 2011 3/14/2011 Issue Date:

Approval Type: Municipal and Private Sewage Works

Approved Status:

Application Type: Client Name: Client Address: Client City: Client Postal Code: **Project Description:** Contaminants: **Emission Control:**

Ashcroft Homes - Eastboro Inc. Site:

Renaud Road Ottawa ON

Certificate #: 7226-6GLJQM Application Year: 2011

Issue Date: 6/24/2011

Municipal and Private Sewage Works Approval Type:

Status: Approved

Application Type: Client Name: Client Address: Client City: Client Postal Code: **Project Description:** Contaminants: **Emission Control:**

Site:

Mer Bleue Rd (Innes Rd 700m south) Ottawa ON

Certificate #: 2501-6V7Q25 Application Year: 2006 11/10/2006 Issue Date:

Municipal and Private Sewage Works Approval Type:

Status: Approved

Application Type: Client Name: Client Address:

Database:

Database:

Database:

Client City: Client Postal Code: **Project Description:** Contaminants: **Emission Control:**

Minto Communities Inc. Site:

Part 3, RP 4R-7806, Ward (2), Orleans Ottawa ON

Database: CA

Database:

Database:

CA

Certificate #: 9811-856NNC 2010 Application Year:

Issue Date: 5/7/2010

Municipal and Private Sewage Works Approval Type:

Status: Approved

Client Name: Client Address: Client City: Client Postal Code: **Project Description:** Contaminants: **Emission Control:**

Application Type:

Site: Richcraft Homes Ltd. Ottawa ON

Certificate #: 9817-7WNR3C

Application Year: 2009 Issue Date: 10/15/2009

Municipal and Private Sewage Works Approval Type: Approved

Status:

Application Type: Client Name: Client Address: Client City: Client Postal Code:

Project Description: Contaminants: **Emission Control:**

Richcraft Homes Ltd. Site: Ottawa ON

3841-632P4R Certificate #: Application Year: 2004 7/20/2004

Municipal and Private Sewage Works Approval Type:

Approved Status:

Application Type: Client Name: Client Address: Client City:

Issue Date:

Client Postal Code: Project Description: Contaminants: **Emission Control:**

Richcraft Homes Ltd. Site: Ottawa ON

1207-5YPRH9 Certificate #:

2004 Application Year:

Database:

Issue Date: 5/6/2004

Municipal and Private Sewage Works Approval Type:

Status: Approved

Application Type: Client Name: Client Address: Client City: Client Postal Code: Project Description: Contaminants: **Emission Control:**

Site: SUPERIOR PROPANE INC

LOT 2 CON 3 NEPEAN TWP OTTAWA ON M1E 2N4

Database: DTNK

Order No: 20311700170

Delisted Expired Fuel Safety

Facilities

9558942 Instance No: Status: **EXPIRED**

Instance ID:

FS Facility Instance Type:

Description:

TSSA Program Area:

Maximum Hazard Rank: Facility Type:

8/1/1990 Expired Date: Original Source: EXP

Up to May 2013 Record Date:

Site: Richcraft Homes Ltd. Database: **EBR** Ottawa, ON Canada ON

EBR Registry No: 019-1273 **Decision Posted:** KV-C-001-18 Ministry Ref No: **Exception Posted:**

Notice Type: Instrument Section: Section 17 (2) (c)

Notice Stage: Proposal Act 1: Endangered Species Act , R.S.O. 2007 Endangered Species Act, 2007

Notice Date: Act 2:

Proposal Date: February 27, 2020 Site Location Map:

2020 Year:

Instrument Type: Permit for activities to achieve an overall benefit to a species

Permit for activities with conditions to achieve overall benefit to the species (ESA s.17(2) (c)) Off Instrument Name:

Ministry of the Environment, Conservation and Parks Posted By:

Company Name:

Site Address: Ottawa, ON

Canada

Location Other:

Richcraft Homes Ltd. Proponent Name: Proponent Address: 2280 St. Laurent Boulevard

Unit 201 Ottawa, ON K1G4K1 Canada

Comment Period: February 27, 2020 - March 28, 2020 (30 days) Closed

URL: https://ero.ontario.ca/notice/019-1273

Site Location Details:

Part of Lot 8, Concession 1 in the Geographic Township of March, Ottawa.

Minto Communities Inc. Site: Database: **EBR**

Ottawa, Ontario CITY OF OTTAWA ON

EBR Registry No: 013-0315 Decision Posted: MNRF INST 30/17 Ministry Ref No: Exception Posted:

Notice Type: Section: Instrument Decision Notice Stage: 860201441 Act 1: Notice Date: September 28, 2017 Act 2:

Proposal Date: April 10, 2017 Site Location Map:

2017 Year:

(ESA s.17(2) (c)) - Permit for activities with conditions to achieve overall benefit to the species Instrument Type:

Off Instrument Name:

Posted By: Company Name: Minto Communities Inc.

Site Address: **Location Other:** Proponent Name:

Proponent Address: 180 Kent Street, Suite 200, Ottawa Ontario, Canada K1P 0B6, Minto Communities Inc., 180 Kent Street, Suite

200, Ottawa Ontario, Canada K1P 0B6

Comment Period:

URL:

Site Location Details:

Ottawa, Ontario CITY OF OTTAWA

Minto Communities Inc. Database: Site: Ottawa ON K1P 0B6 **ECA**

MOE District: 8813-9WYQ2J Approval No: Approval Date: 2015-06-08 City: Approved Status: Longitude: Record Type: ECA Latitude: Link Source: IDS Geometry X: SWP Area Name: Geometry Y:

ECA-MUNICIPAL AND PRIVATE SEWAGE WORKS Approval Type: MUNICIPAL AND PRIVATE SEWAGE WORKS Project Type:

Address:

Full Address:

Full PDF Link: https://www.accessenvironment.ene.gov.on.ca/instruments/4625-9WXRTA-14.pdf

Minto Communities Inc. Database: Site: **ECA** Ottawa ON K1P 0B6

2268-9WYR3F Approval No: **MOE District:** Approval Date: 2015-06-08 City: Approved Longitude: Status: Record Type: **ECA** Latitude: Link Source: IDS Geometry X: SWP Area Name: Geometry Y:

Approval Type: ECA-MUNICIPAL AND PRIVATE SEWAGE WORKS MUNICIPAL AND PRIVATE SEWAGE WORKS Project Type:

Address: Full Address:

Full PDF Link: https://www.accessenvironment.ene.gov.on.ca/instruments/3873-9WWLDY-14.pdf

Site: Richcraft Homes Ltd. Database: Ottawa ON K1G 4K1 **ECA**

Order No: 20311700170

Approval No: 9080-5UYQRL **MOE District:** 2004-01-08 Approval Date: City: Lonaitude: Status: Approved Record Type: **ECA** Latitude:

Link Source: IDS Geometry X: SWP Area Name: Geometry Y:

Approval Type: ECA-MUNICIPAL AND PRIVATE SEWAGE WORKS
Project Type: MUNICIPAL AND PRIVATE SEWAGE WORKS

Address: Full Address:

Full PDF Link: https://www.accessenvironment.ene.gov.on.ca/instruments/5802-5UQM74-14.pdf

Site: Minto Communities Inc.
Ottawa ON K1P 0B6
Database:
ECA

 Approval No:
 0606-AHXJCH
 MOE District:

 Approval Date:
 2017-02-02
 City:

 Status:
 Approved
 Longitude:

 Record Type:
 ECA
 Latitude:

 Link Source:
 IDS
 Geometry X:

SWP Area Name:

Approval Type:

Project Type:

Geometry Y:

ECA-MUNICIPAL AND PRIVATE SEWAGE WORKS

MUNICIPAL AND PRIVATE SEWAGE WORKS

Address: Full Address:

Full PDF Link: https://www.accessenvironment.ene.gov.on.ca/instruments/4552-AHSJ74-14.pdf

Site: Minto Communities Inc.
Ottawa ON K1P 0B6
Database:
ECA

Approval No: 7661-ABCKQL **MOE District:** Approval Date: City: 2016-06-30 Status: Approved Longitude: **ECA** Latitude: Record Type: IDS Link Source: Geometry X: SWP Area Name: Geometry Y:

Approval Type:ECA-MUNICIPAL AND PRIVATE SEWAGE WORKSProject Type:MUNICIPAL AND PRIVATE SEWAGE WORKS

Address: Full Address:

Full PDF Link: https://www.accessenvironment.ene.gov.on.ca/instruments/5664-AB4KGV-14.pdf

Site: Richcraft Homes Ltd. Database:
Ottawa ON K1G 4K1

Database:
ECA

6566-A7AMSG Approval No: MOE District: Approval Date: 2016-02-23 City: Approved Longitude: Status: Record Type: ECA Latitude: Link Source: IDS Geometry X: SWP Area Name: Geometry Y:

Approval Type: ECA-MUNICIPAL AND PRIVATE SEWAGE WORKS
Project Type: MUNICIPAL AND PRIVATE SEWAGE WORKS

Address: Full Address:

Full PDF Link: https://www.accessenvironment.ene.gov.on.ca/instruments/1204-A4KTW4-14.pdf

Site: Minto Communities Inc.
Ottawa ON K1P 0B6
Database:
ECA

Order No: 20311700170

8270-A3ZLU2 Approval No: **MOE District:** Approval Date: 2015-11-10 City: Approved Longitude: Status: Record Type: **ECA** Latitude: Link Source: IDS Geometry X: SWP Area Name: Geometry Y:

Approval Type:ECA-MUNICIPAL AND PRIVATE SEWAGE WORKSProject Type:MUNICIPAL AND PRIVATE SEWAGE WORKS

Address: Full Address: Full PDF Link:

https://www.accessenvironment.ene.gov.on.ca/instruments/8185-A3PRB5-14.pdf

Site: Minto Communities Inc.
Ottawa ON K1P 0B6
Database:
ECA

Approval No: 7971-9EAST8 **MOE District:** 2014-01-10 Approval Date: City: Status: Approved Longitude: ECA Record Type: Latitude: Link Source: **IDS** Geometry X: SWP Area Name: Geometry Y: ECA-MUNICIPAL AND PRIVATE SEWAGE WORKS Approval Type:

Project Type: Address:

Full Address:

Full PDF Link: https://www.accessenvironment.ene.gov.on.ca/instruments/7322-9E4LGN-14.pdf

MUNICIPAL AND PRIVATE SEWAGE WORKS

Site: Minto Communities Inc.
Ottawa ON K1P 0B6
Database:
ECA

7202-97BLB4 MOE District: Approval No: Approval Date: 2013-05-23 City: Status: Revoked and/or Replaced Longitude: Record Type: **ECA** Latitude: Link Source: IDS Geometry X: SWP Area Name: Geometry Y:

Approval Type: ECA-MUNICIPAL AND PRIVATE SEWAGE WORKS
Project Type: MUNICIPAL AND PRIVATE SEWAGE WORKS

Address: Full Address:

Full PDF Link: https://www.accessenvironment.ene.gov.on.ca/instruments/4553-95ZKWJ-14.pdf

Site: Minto Communities Inc.
Ottawa ON K1P 0B6
Database:
ECA

Approval No: 0195-95LSVA **MOE District:** Approval Date: 2013-03-22 City: Approved Status: Longitude: **ECA** Latitude: Record Type: IDS Link Source: Geometry X: SWP Area Name: Geometry Y:

Approval Type: ECA-MUNICIPAL AND PRIVATE SEWAGE WORKS
Project Type: MUNICIPAL AND PRIVATE SEWAGE WORKS

Address: Full Address:

Full PDF Link: https://www.accessenvironment.ene.gov.on.ca/instruments/1964-8XNJA4-14.pdf

Site: Minto Communities Inc.
Ottawa ON K1P 0B6
Database:
ECA

Order No: 20311700170

Approval No: 3053-8YJNWU **MOE District:** Approval Date: 2012-10-01 City: Status: Approved Longitude: Record Type: **ECA** Latitude: IDS Link Source: Geometry X: SWP Area Name: Geometry Y:

Approval Type:ECA-MUNICIPAL AND PRIVATE SEWAGE WORKSProject Type:MUNICIPAL AND PRIVATE SEWAGE WORKS

Address: Full Address: Full PDF Link:

https://www.accessenvironment.ene.gov.on.ca/instruments/1397-8XNJGH-14.pdf

Site: Minto Communities Inc.

Ottawa ON K1P 0B6

Database:

3002-8PBSB4 **MOE District:** Approval No: Approval Date: 2012-01-31 City: Status: Revoked and/or Replaced Longitude: Record Type: **ECA** Latitude: Link Source: **IDS** Geometry X: Geometry Y: SWP Area Name:

Approval Type: ECA-MUNICIPAL AND PRIVATE SEWAGE WORKS
Project Type: MUNICIPAL AND PRIVATE SEWAGE WORKS

Address: Full Address:

Full PDF Link: https://www.accessenvironment.ene.gov.on.ca/instruments/6465-8NETCD-14.pdf

Site: Richcraft Homes Ltd.

Ottawa ON K1G 4K1

Database: ECA

5800-5UYNQD Approval No: MOE District: Approval Date: 2004-01-08 City: Approved Longitude: Status: Record Type: ECA Latitude: IDS Geometry X: Link Source: SWP Area Name: Geometry Y:

Project Type: Address: Full Address: Full PDF Link:

Approval Type:

ECA-Municipal Drinking Water Systems Municipal Drinking Water Systems

Site: Richcraft Homes Ltd.
Ottawa ON K1G 4K1

Database: ECA

Approval No: 5204-4RGRNN **MOE District:** Approval Date: 2000-12-01 City: Status: Approved Longitude: Record Type: **ECA** Latitude: IDS Link Source: Geometry X: SWP Area Name: Geometry Y:

Approval Type: Project Type: Address: Full Address:

Full PDF Link:

ECA-Municipal and Private Water Works Municipal and Private Water Works

<u>Site:</u> Minto Communities Inc. Ottawa ON K1P 0B6 Database: ECA

Order No: 20311700170

7598-94TRX3 **MOE District:** Approval No: Approval Date: 2013-02-26 City: Status: Approved Longitude: Record Type: **ECA** Latitude: IDS Link Source: Geometry X: SWP Area Name: Geometry Y:

Approval Type: ECA-MUNICIPAL AND PRIVATE SEWAGE WORKS
Project Type: MUNICIPAL AND PRIVATE SEWAGE WORKS

erisinfo.com | Environmental Risk Information Services

Address: Full Address: Site: Minto Communities Inc.

Ottawa ON K1P 0B6

Database: ECA

Approval No: 1720-AKJGKQ **MOE District:** Approval Date: 2017-03-24 City: Approved Status: Longitude: Record Type: ECA Latitude: Link Source: **IDS** Geometry X: SWP Area Name: Geometry Y:

Approval Type:ECA-MUNICIPAL AND PRIVATE SEWAGE WORKSProject Type:MUNICIPAL AND PRIVATE SEWAGE WORKS

Address: Full Address:

Full PDF Link: https://www.accessenvironment.ene.gov.on.ca/instruments/1769-AKEQQZ-14.pdf

<u>Site:</u> Minto Communities Inc.

Ottawa ON K1P 0B6

Database:

Approval No: 3128-AQGJ6T **MOE District:** Approval Date: 2017-08-23 City: Approved Status: Longitude: Record Type: **ECA** Latitude: Link Source: IDS Geometry X: SWP Area Name: Geometry Y:

Approval Type:ECA-MUNICIPAL AND PRIVATE SEWAGE WORKSProject Type:MUNICIPAL AND PRIVATE SEWAGE WORKS

Address: Full Address:

Full PDF Link: https://www.accessenvironment.ene.gov.on.ca/instruments/4569-AQCRKJ-14.pdf

Site: Minto Communities Inc.

Ottawa ON K1P 0B6

Database: ECA

Approval No: 8605-AYUHJG **MOE District:** Approval Date: 2018-05-30 City: Status: Approved Longitude: ECA Record Type: Latitude: Link Source: IDS Geometry X: SWP Area Name: Geometry Y:

Approval Type: ECA-MUNICIPAL AND PRIVATE SEWAGE WORKS
Project Type: MUNICIPAL AND PRIVATE SEWAGE WORKS

Address: Full Address:

Full PDF Link: https://www.accessenvironment.ene.gov.on.ca/instruments/7723-AYKNXD-14.pdf

Site: City of Ottawa

Brian Coburn Blvd Navan Road Ottawa ON K2G 6J8

Database:

Order No: 20311700170

ECA

Approval No: 3536-AZPKY6 **MOE District:** 2018-06-29 Approval Date: City: Status: Approved Longitude: ECA Latitude: Record Type: Link Source: **IDS** Geometry X: Geometry Y: SWP Area Name:

Approval Type: ECA-MUNICIPAL AND PRIVATE SEWAGE WORKS
Project Type: MUNICIPAL AND PRIVATE SEWAGE WORKS

Address: Brian Coburn Blvd Navan Road

Full Address:

Full PDF Link: https://www.accessenvironment.ene.gov.on.ca/instruments/9726-AZERBS-14.pdf

Site: Minto Communities Inc.
Ottawa ON K1P 0B6
Database:
ECA

Approval No: 6142-BEJHCE MOE District:

 Approval Date:
 2019-08-01
 City:

 Status:
 Approved
 Longitude:

 Record Type:
 ECA
 Latitude:

 Link Source:
 IDS
 Geometry X

 Link Source:
 IDS
 Geometry X:
 -8403007.4223

 SWP Area Name:
 Geometry Y:
 5691058.511699997

Approval Type:ECA-MUNICIPAL AND PRIVATE SEWAGE WORKSProject Type:MUNICIPAL AND PRIVATE SEWAGE WORKS

Address: Full Address:

Full PDF Link: https://www.accessenvironment.ene.gov.on.ca/instruments/0892-BDSKVQ-14.pdf

Site: Minto Communities Inc.
Ottawa ON K1P 0B6
Database:
ECA

Approval No: 1554-8Y2HZ6 **MOE District:** Approval Date: 2012-09-14 City: Status: Revoked and/or Replaced Longitude: Latitude: Record Type: **ECA** Link Source: IDS Geometry X: SWP Area Name: Geometry Y:

Approval Type: ECA-MUNICIPAL AND PRIVATE SEWAGE WORKS
Project Type: MUNICIPAL AND PRIVATE SEWAGE WORKS

Address: Full Address:

Full PDF Link: https://www.accessenvironment.ene.gov.on.ca/instruments/1100-8WTMSY-14.pdf

Site: Minto Communities Inc.
ON Database:
PTTW

Section:

Act 1:

EBR Registry No:011-4898Decision Posted:Ministry Ref No:3046-8MLKW5Exception Posted:

Notice Type: Instrument Decision
Notice Stage:

Notice Date: December 17, 2014 Act 2:

Proposal Date: November 04, 2011 Site Location Map:

Year: 2011

Instrument Type: (OWRA s. 34) - Permit to Take Water

Off Instrument Name:

Posted By:

Company Name: Minto Communities Inc.

Site Address: Location Other: Proponent Name:

Proponent Address: 180 Kent Street , Suite 200, Ottawa Ontario, Canada K1P 0B6, Minto Communities Inc., 180 Kent Street , Suite

200, Ottawa Ontario, Canada K1P 0B6

Comment Period:

URL:

Site Location Details:

Mahogany Community Development Address: Lot: Part of Lots 4 and 5, Concession: A (Broken Front), Ottawa, City District Office: Ottawa GeoReference: Map Datum: NAD83, Zone: 18, Accuracy Estimate: 1-10 metres eg. Good Quality GPS, UTM Easting: 446650, UTM Northing: 5007555, LIO GeoReference: Zone: , UTM Easting: , UTM Northing: , Latitude: , Longitude: CITY OF OTTAWA

Site: Minto Communities Inc.
ON Database:
PTTW

Order No: 20311700170

EBR Registry No: 012-9800 Decision Posted:

Ministry Ref No: 5771-AJEJDR Exception Posted:

Notice Type: Instrument Decision Section:
Notice Stage: Act 1:

Notice Date: October 06, 2017 Act 2:
Proposal Date: February 13, 2017 Site Location Map:

Year: 2017

Instrument Type: (OWRA s. 34) - Permit to Take Water

Off Instrument Name: Posted By:

Company Name: Minto Communities Inc.

Site Address: Location Other: Proponent Name:

Proponent Address: 180 Kent Street , Suite 200, Ottawa Ontario, Canada K1P 0B6, Minto Communities Inc., 180 Kent Street , Suite

200, Ottawa Ontario, Canada K1P 0B6

Comment Period:

URL:

Site Location Details:

Avalon West Community Address: Lot: 3 & Part of Lot 4, Concession: 11, Geographic Township: CUMBERLAND, Ottawa, City District Office: Ottawa GeoReference: Zone: 18, UTM Easting: 461611, UTM Northing: 5032496, UTM Location Description: S1- Lot 3 Concession 11, Site #: 5712-AJEJLA CITY OF OTTAWA

Site:

con 4 ON

Database:

WWIS

Well ID: 1522324 Data Entry Status:

Construction Date: Data Src:

Primary Water Use:DomesticDate Received:6/3/1988Sec. Water Use:Selected Flag:Yes

Final Well Status: Water Supply Abandonment Rec:
Water Type: 1517

Water Type:Contractor:1517Casing Material:Form Version:1

Audit No: 13722 Owner:
Tag: Street Name:

Construction Method: County: OTTAWA

 Elevation (m):
 Municipality:
 CUMBERLAND TOWNSHIP

 Elevation Reliability:
 Site Info:

Depth to Bedrock:Lot:Well Depth:Concession:04

Overburden/Bedrock:Concession Name:Pump Rate:Easting NAD83:Static Water Level:Northing NAD83:

Flowing (Y/N):

Flow Rate:

UTM Reliability:

Clear/Cloudy:

Bore Hole Information

 Bore Hole ID:
 10044136
 Elevation:

 DP2BR:
 57
 Elevrc:

Spatial Status: Zone: 18

 Code OB:
 r
 East83:

 Code OB Desc:
 Bedrock
 North83:

 Open Hole:
 Org CS:

 Cluster Kind:
 UTMRC:

Date Completed: 2/2/1988 UTMRC Desc: unknown UTM

Order No: 20311700170

Remarks: Location Method: na

Elevrc Desc:

Location Source Date:

Improvement Location Source: Improvement Location Method: Source Revision Comment:

Supplier Comment:

Overburden and Bedrock

Materials Interval

Formation ID: 931050962

 Layer:
 3

 Color:
 6

 General Color:
 BROWN

 Mat1:
 28

 Most Common Material:
 SAND

 Mat2:
 11

 Mat2 Desc:
 GRAVEL

Mat3: Mat3 Desc:

Formation Top Depth: 55
Formation End Depth: 57
Formation End Depth UOM: ft

Overburden and Bedrock

Materials Interval

Formation ID: 931050961

 Layer:
 2

 Color:
 3

 General Color:
 BLUE

 Mat1:
 05

 Most Common Material:
 CLAY

 Mat2:
 08

Mat2 Desc: FINE SAND

Mat3:

Mat3 Desc:

Formation Top Depth: 32
Formation End Depth: 55
Formation End Depth UOM: ft

Overburden and Bedrock

Materials Interval

Formation ID: 931050963

 Layer:
 4

 Color:
 8

 General Color:
 BLACK

 Mat1:
 17

 Most Common Material:
 SHALE

Mat2: Mat2 Desc: Mat3: Mat3 Desc:

Formation Top Depth: 57
Formation End Depth: 60
Formation End Depth UOM: ft

Overburden and Bedrock

Materials Interval

Formation ID: 931050960

Layer: 1 Color: 6

General Color: BROWN

Mat1: 28

Most Common Material: SAND

Mat2: 05

Mat2 Desc: CLAY

Mat3: 12

Mat3 Desc: STONES

Formation Top Depth: 0
Formation End Depth: 32
Formation End Depth UOM: ft

Annular Space/Abandonment

Sealing Record

Plug ID: 933109802

 Layer:
 1

 Plug From:
 0

 Plug To:
 25

 Plug Depth UOM:
 ft

Method of Construction & Well

<u>Use</u>

Method Construction ID:961522324Method Construction Code:1Method Construction:Cable Tool

Other Method Construction:

Pipe Information

 Pipe ID:
 10592706

 Casing No:
 1

Comment: Alt Name:

Construction Record - Casing

Casing ID: 930077194

Layer: 1
Material: 1

Open Hole or Material: STEEL

Depth From:

Depth To:59Casing Diameter:6Casing Diameter UOM:inchCasing Depth UOM:ft

Results of Well Yield Testing

Pump Test ID: 991522324

Pump Set At:

Static Level:24Final Level After Pumping:35Recommended Pump Depth:50Pumping Rate:20Flowing Rate:

Recommended Pump Rate: 12
Levels UOM: ft
Page UOM: GPM

Rate UOM: GPM Water State After Test Code: 2

Water State After Test:

Pumping Test Method:

Pumping Duration HR:

Pumping Duration MIN:

Flowing:

CLOUDY

2

0

No

Draw Down & Recovery

Pump Test Detail ID: 934655082

Test Type:

Test Duration: 45

Test Level: 35 Test Level UOM: ft

Draw Down & Recovery

Pump Test Detail ID: 934385833

Test Type:

Test Duration: 30 Test Level: 34 Test Level UOM: ft

Draw Down & Recovery

Pump Test Detail ID: 934903493

Test Type:

60 Test Duration: Test Level: 35 Test Level UOM: ft

Draw Down & Recovery

934109850 Pump Test Detail ID:

Test Type:

Test Duration: 15 31 Test Level: Test Level UOM: ft

Water Details

933480165 Water ID:

Layer: Kind Code:

Kind: **FRESH** Water Found Depth: 59 Water Found Depth UOM: ft

Database: Site: con 4 ON

Lot:

Order No: 20311700170

Well ID: 1517344 Data Entry Status:

Construction Date: Data Src:

9/2/1980 Primary Water Use: Domestic Date Received: Sec. Water Use: Selected Flag: Yes Final Well Status: Water Supply Abandonment Rec:

Water Type: Contractor: 1517 Casing Material: Form Version: 1 Audit No: Owner:

Street Name: Tag:

Construction Method: County: **OTTAWA**

CUMBERLAND TOWNSHIP Elevation (m): Municipality: Elevation Reliability: Site Info:

Depth to Bedrock:

Well Depth: Concession: 04

CON Overburden/Bedrock: Concession Name: Easting NAD83: Pump Rate: Static Water Level:

Northing NAD83: Flowing (Y/N): Zone: UTM Reliability:

Flow Rate: Clear/Cloudy:

Bore Hole Information

10039219 Bore Hole ID: Elevation: DP2BR: 57 Elevrc:

Spatial Status:

Code OB:

Code OB Desc: Bedrock

Open Hole:

Cluster Kind:

6/25/1980 Date Completed:

Remarks:

Elevrc Desc:

Location Source Date:

Improvement Location Source: Improvement Location Method: Source Revision Comment: Supplier Comment:

Overburden and Bedrock

Materials Interval

931034869 Formation ID:

Layer: Color: General Color: **GREY** Mat1: 15

Most Common Material: LIMESTONE

Mat2: Mat2 Desc: Mat3: Mat3 Desc:

Formation Top Depth: 57 58 Formation End Depth: Formation End Depth UOM: ft

Overburden and Bedrock

Materials Interval

931034867 Formation ID:

Layer: Color: 6

General Color: **BROWN** 14

Mat1:

HARDPAN Most Common Material:

Mat2: Mat2 Desc: Mat3: Mat3 Desc:

Formation Top Depth: 42 Formation End Depth: 50 Formation End Depth UOM: ft

Overburden and Bedrock

Materials Interval

Formation ID: 931034868

Layer: 3 Color: 8 General Color: **BLACK** Mat1: Most Common Material: **GRAVEL**

Mat2: Mat2 Desc: Mat3: Mat3 Desc:

50 Formation Top Depth: 57 Formation End Depth: Formation End Depth UOM: ft

Zone: 18

East83: North83: Org CS:

UTMRC:

UTMRC Desc: unknown UTM

Order No: 20311700170

Location Method:

Overburden and Bedrock

Materials Interval

Formation ID: 931034866

 Layer:
 1

 Color:
 3

 General Color:
 BLUE

 Mat1:
 05

 Most Common Material:
 CLAY

Mat2: Mat2 Desc: Mat3: Mat3 Desc:

Formation Top Depth: 0
Formation End Depth: 42
Formation End Depth UOM: ft

Method of Construction & Well

<u>Use</u>

Method Construction ID:961517344Method Construction Code:1

Method Construction: Cable Tool

Other Method Construction:

Pipe Information

 Pipe ID:
 10587789

 Casing No:
 1

Comment: Alt Name:

Construction Record - Casing

Casing ID: 930068667

Layer: 1
Material: 1

Open Hole or Material: STEEL

Depth From:

Depth To:57Casing Diameter:6Casing Diameter UOM:inchCasing Depth UOM:ft

Results of Well Yield Testing

Pump Test ID: 991517344

Pump Set At:

Static Level:3Final Level After Pumping:8Recommended Pump Depth:40Pumping Rate:60

Flowing Rate:

 Recommended Pump Rate:
 10

 Levels UOM:
 ft

 Rate UOM:
 GPM

 Water State After Test Code:
 2

Water State After Test: CLOUDY
Pumping Test Method: 2
Pumping Duration HR: 1

Pumping Duration HR: 10
Pumping Duration MIN: 10
Flowing: No

Draw Down & Recovery

Pump Test Detail ID: 934644778

Test Type: 45 Test Duration: Test Level: 8 Test Level UOM: ft

Draw Down & Recovery

Pump Test Detail ID: 934383699

Test Type:

30 Test Duration: Test Level: 8 Test Level UOM: ft

Draw Down & Recovery

Pump Test Detail ID: 934894470

Test Type:

Test Duration: 60 Test Level: 8 Test Level UOM: ft

Draw Down & Recovery

934102857 Pump Test Detail ID:

Test Type:

Test Duration: 15 Test Level: 5 Test Level UOM: ft

Water Details

Water ID: 933473792

Layer: 1 Kind Code: 1

Kind: **FRESH** Water Found Depth: 57 Water Found Depth UOM: ft

Site: con 4 ON

1519677 Well ID: **Construction Date:**

Primary Water Use: Date Received: **Domestic**

Sec. Water Use:

Final Well Status: Water Supply

Water Type: Casing Material:

Audit No:

Tag: Construction Method:

Elevation (m):

Elevation Reliability:

Depth to Bedrock:

Well Depth:

Overburden/Bedrock: Pump Rate:

Static Water Level: Flowing (Y/N):

Flow Rate: Clear/Cloudy: Data Entry Status:

Data Src:

6/21/1985

Selected Flag: Yes

Abandonment Rec:

Contractor: 2351 Form Version:

Owner: Street Name:

OTTAWA County:

Municipality: **CUMBERLAND TOWNSHIP** Database:

Order No: 20311700170

WWIS

Site Info: Lot:

Concession: 04 CON Concession Name:

Easting NAD83: Northing NAD83:

Zone:

UTM Reliability:

Bore Hole Information

Bore Hole ID: 10041530 78

DP2BR: Spatial Status: Code OB:

Code OB Desc: Bedrock

Open Hole:

Cluster Kind:

Date Completed: 5/6/1985

Remarks: Elevrc Desc:

Location Source Date:

Improvement Location Source: Improvement Location Method: Source Revision Comment:

Supplier Comment:

Overburden and Bedrock

Materials Interval

Formation ID: 931042374 4 Layer: Color: 2

GREY General Color: Mat1: 15

LIMESTONE Most Common Material:

Mat2: Mat2 Desc: Mat3: Mat3 Desc:

Formation Top Depth: 78 Formation End Depth: 81 Formation End Depth UOM:

Overburden and Bedrock

Materials Interval

Formation ID: 931042371

Layer: 6 Color:

General Color: **BROWN** Mat1: 02 Most Common Material: **TOPSOIL**

Mat2: Mat2 Desc: Mat3: Mat3 Desc:

Formation Top Depth: 0 Formation End Depth: 4 Formation End Depth UOM:

Overburden and Bedrock

Materials Interval

Formation ID: 931042373

Layer: 3 Color: 2 General Color: **GREY** Mat1: Most Common Material: **GRAVEL** 28

Mat2: SAND Mat2 Desc: Mat3:

Mat3 Desc:

Formation Top Depth:

36 Formation End Depth: 78 Elevation: Elevrc:

18 Zone:

East83: North83: Org CS:

UTMRC: 9

UTMRC Desc: unknown UTM

Order No: 20311700170

Location Method: na

Formation End Depth UOM:

Overburden and Bedrock

Materials Interval

931042372 Formation ID:

ft

Layer: 2 Color: 7 General Color: **RED** Mat1: 05 Most Common Material: CLAY

Mat2: Mat2 Desc: Mat3: Mat3 Desc:

Formation Top Depth: 4 36 Formation End Depth: Formation End Depth UOM: ft

Method of Construction & Well

<u>Use</u>

Method Construction ID: 961519677

Method Construction Code:

Method Construction: Cable Tool

Other Method Construction:

Pipe Information

Pipe ID: 10590100

Casing No: Comment:

Alt Name:

Construction Record - Casing

930072517 Casing ID:

Layer: Material: Open Hole or Material: STEEL

Depth From:

78 Depth To: Casing Diameter: 6 Casing Diameter UOM: inch

Casing Depth UOM:

Results of Well Yield Testing

991519677 Pump Test ID:

ft

Pump Set At:

Static Level: 61 Final Level After Pumping: Recommended Pump Depth: 74 Pumping Rate: 13 Flowing Rate:

Recommended Pump Rate: 8 Levels UOM: ft Rate UOM: **GPM** Water State After Test Code: CLOUDY Water State After Test:

Pumping Test Method: 2 **Pumping Duration HR:** 1 **Pumping Duration MIN:** 0 Flowing: No

Draw Down & Recovery

Pump Test Detail ID:934383880Test Type:Draw Down

Test Duration: 30
Test Level: 61
Test Level UOM: ft

Draw Down & Recovery

Pump Test Detail ID:934108589Test Type:Draw DownTest Duration:15Test Level:56

ft

Draw Down & Recovery

Test Level UOM:

Pump Test Detail ID:934894620Test Type:Draw Down

Test Duration: 60
Test Level: 61
Test Level UOM: ft

Draw Down & Recovery

Pump Test Detail ID:934653860Test Type:Draw Down

Test Duration: 45
Test Level: 61
Test Level UOM: ft

Water Details

Water ID: 933476715

 Layer:
 1

 Kind Code:
 1

 Kind:
 FRESH

 Water Found Depth:
 80

 Water Found Depth UOM:
 ft

Site:

con 3 ON

Database:

WWIS

Well ID: 1523548

Construction Date:

Primary Water Use:

Domestic

Domestic

Sec. Water Use:

Domestic

Data Src:

Date Received:

Selected Flag:

Sec. Water Use:
Final Well Status: Water Supply

Water Type:

Casing Material:

Audit No: 29576

Tag: Construction Method:

Elevation (m):

Elevation Reliability: Depth to Bedrock: Well Depth:

Overburden/Bedrock: Pump Rate:

Static Water Level: Flowing (Y/N): Flow Rate: Clear/Cloudy: Contractor: 2348 Form Version: 1

Owner: Street Name:

Data Entry Status:

Abandonment Rec:

County: OTTAWA

Municipality: GLOUCESTER TOWNSHIP

7/21/1989

Order No: 20311700170

Yes

Site Info: Lot:

Concession: 03 Concession Name: RF

Easting NAD83: Northing NAD83: Zone:

UTM Reliability:

Bore Hole Information

10045322 Bore Hole ID:

DP2BR:

Spatial Status:

Code OB:

Code OB Desc:

Unknown type in the lower layers(s)

Open Hole:

Cluster Kind:

Date Completed:

Remarks: Elevrc Desc:

Location Source Date:

Improvement Location Source: Improvement Location Method: Source Revision Comment:

Supplier Comment:

Overburden and Bedrock

Materials Interval

Formation ID: 931055001

Layer:

Color:

General Color:

28 Mat1:

Most Common Material: SAND

Mat2: Mat2 Desc: Mat3:

Mat3 Desc: Formation Top Depth:

0 10 Formation End Depth: Formation End Depth UOM:

Overburden and Bedrock

Materials Interval

Formation ID: 931055002

Layer:

Color: General Color:

Mat1:

Most Common Material:

Mat2: Mat2 Desc: Mat3: Mat3 Desc:

Formation Top Depth: 10 Formation End Depth: 22 Formation End Depth UOM: ft

Method of Construction & Well

<u>Use</u>

Method Construction ID: 961523548

Method Construction Code:

Method Construction: Air Percussion

Other Method Construction:

Pipe Information

Pipe ID: 10593892

Casing No:

Elevation: Elevrc:

Zone:

East83: North83: Org CS:

UTMRC: 9

UTMRC Desc: unknown UTM

18

Location Method: na Comment: Alt Name:

Construction Record - Casing

Casing ID: 930079298

Layer: Material:

Open Hole or Material: **STEEL**

Depth From: Depth To:

Casing Diameter: 6 Casing Diameter UOM: inch Casing Depth UOM: ft

Results of Well Yield Testing

Pump Test ID: 991523548

Pump Set At:

Static Level:

Final Level After Pumping: Recommended Pump Depth: 40 Pumping Rate: 10 Flowing Rate:

Recommended Pump Rate: 10

Levels UOM: ft Rate UOM: **GPM**

Water State After Test Code: Water State After Test: Pumping Test Method: **Pumping Duration HR:** Pumping Duration MIN:

Flowing: No

Water Details

Water ID: 933481846

Layer: Kind Code:

FRESH Kind: Water Found Depth: 32 Water Found Depth UOM: ft

Site: Database: con 4 ON

Data Entry Status:

Order No: 20311700170

Well ID: 1517523

Construction Date: Data Src:

3/20/1981 Primary Water Use: Domestic Date Received: Sec. Water Use: Selected Flag: Yes

Final Well Status: Water Supply Abandonment Rec: 1558

Water Type: Contractor: Casing Material: Form Version: 1 Audit No: Owner:

Street Name: Tag:

Construction Method: County: **OTTAWA** Municipality: **GLOUCESTER TOWNSHIP** Elevation (m):

Elevation Reliability: Site Info:

Depth to Bedrock: Lot: Well Depth: 04 Concession:

Overburden/Bedrock: Concession Name: Pump Rate: Easting NAD83: Static Water Level: Northing NAD83:

Flowing (Y/N): Zone:

UTM Reliability: Flow Rate: Clear/Cloudy:

Bore Hole Information

10039395 Bore Hole ID:

DP2BR:

Spatial Status:

Code OB:

Code OB Desc: Overburden

Open Hole:

Cluster Kind:

2/24/1981 Date Completed:

Remarks: Elevrc Desc:

Location Source Date:

Improvement Location Source: Improvement Location Method: Source Revision Comment:

Supplier Comment:

Overburden and Bedrock

Materials Interval

Formation ID: 931035449

Layer: Color: 7 General Color: **RED** 28 Mat1: Most Common Material: SAND Mat2: 79 Mat2 Desc: **PACKED**

Mat3:

Mat3 Desc:

Formation Top Depth: 0 10 Formation End Depth: Formation End Depth UOM: ft

Overburden and Bedrock

Materials Interval

Formation ID: 931035451

Layer: 3 Color: 2 General Color: **GREY** 28 Mat1: Most Common Material: SAND Mat2: **GRAVEL** Mat2 Desc: Mat3: 79 **PACKED** Mat3 Desc: Formation Top Depth: 175 Formation End Depth: 185 Formation End Depth UOM: ft

Overburden and Bedrock

Materials Interval

931035450 Formation ID:

Layer: 2 Color: 3 BLUE General Color: Mat1: 05 Most Common Material: CLAY Mat2: 77 LOOSE Mat2 Desc:

Mat3:

Elevation:

Elevrc:

Zone: 18

East83: North83: Org CS:

UTMRC: 9

UTMRC Desc: unknown UTM

Order No: 20311700170

Location Method: na Mat3 Desc:

Formation Top Depth: 10
Formation End Depth: 175
Formation End Depth UOM: ft

Method of Construction & Well

<u>Use</u>

Method Construction ID:961517523Method Construction Code:1Method Construction:Cable Tool

Other Method Construction:

Pipe Information

 Pipe ID:
 10587965

 Casing No:
 1

 Comment:
 1

Alt Name:

Construction Record - Casing

 Casing ID:
 930068901

 Layer:
 1

 Material:
 1

Open Hole or Material: STEEL

Depth From:

Depth To:184Casing Diameter:6Casing Diameter UOM:inchCasing Depth UOM:ft

Construction Record - Casing

Casing ID: 930068902

Layer: 2 Material: 4

Open Hole or Material: OPEN HOLE

Depth From:

Depth To: 185
Casing Diameter: 6
Casing Diameter UOM: inch
Casing Depth UOM: ft

Results of Well Yield Testing

Pump Test ID: 991517523

Pump Set At:

Static Level:40Final Level After Pumping:105Recommended Pump Depth:120Pumping Rate:7Flowing Rate:

Recommended Pump Rate: 5 **Levels UOM:** ft

Rate UOM:

Water State After Test Code:

Water State After Test:

CLOUDY

Pumping Test Method:

2

Pumping Test Method: 2
Pumping Duration HR: 3
Pumping Duration MIN: 0
Flowing: No

Draw Down & Recovery

934645364 Pump Test Detail ID: Draw Down Test Type:

45 Test Duration: 105 Test Level: Test Level UOM: ft

Draw Down & Recovery

Pump Test Detail ID: 934895056 Draw Down Test Type: Test Duration: 60 Test Level: 105

Test Level UOM: ft

Draw Down & Recovery

Pump Test Detail ID: 934384288 Draw Down Test Type: Test Duration: 30 105 Test Level: Test Level UOM: ft

Draw Down & Recovery

Pump Test Detail ID: 934102054 Draw Down Test Type:

Test Duration: 15 105 Test Level: Test Level UOM: ft

Water Details

Water ID: 933474010

Layer: 1 Kind Code: 2 SALTY Kind: Water Found Depth: 184 Water Found Depth UOM: ft

Site: Database: con 11 ON **WWIS**

Well ID: 1528755

Construction Date: Data Src: Date Received:

Primary Water Use: Domestic

Sec. Water Use: Final Well Status: Water Supply

Water Type:

Casing Material:

Audit No: 154668

Tag:

Construction Method:

Elevation (m): Elevation Reliability: Depth to Bedrock: Well Depth:

Overburden/Bedrock: Pump Rate:

Static Water Level: Flowing (Y/N): Flow Rate: Clear/Cloudy:

Contractor: 6006 Form Version: 1 Owner:

Street Name:

Selected Flag:

Data Entry Status:

Abandonment Rec:

County: **OTTAWA**

CUMBERLAND TOWNSHIP Municipality:

10/26/1995

Order No: 20311700170

Yes

Site Info: Lot:

Concession: 11 CON Concession Name:

Easting NAD83: Northing NAD83:

Zone:

UTM Reliability:

Bore Hole Information

Bore Hole ID: 10050291 **DP2BR:** 105

Spatial Status: Code OB:

Code OB Desc: Bedrock

Open Hole: Cluster Kind:

Date Completed: 2/12/1995

Remarks:

Elevrc Desc:

Location Source Date:

Improvement Location Source: Improvement Location Method: Source Revision Comment:

Supplier Comment:

Overburden and Bedrock

Materials Interval

Formation ID: 931070693

 Layer:
 3

 Color:
 3

 General Color:
 BLUE

 Mat1:
 05

 Most Common Material:
 CLAY

 Mat2:
 85

 Mat2 Desc:
 SOFT

Mat3: Mat3 Desc:

Formation Top Depth: 60
Formation End Depth: 104
Formation End Depth UOM: ft

Overburden and Bedrock

Materials Interval

Formation ID: 931070692

 Layer:
 2

 Color:
 2

 General Color:
 GREY

 Mat1:
 05

 Most Common Material:
 CLAY

 Mat2:
 85

 Mat2 Desc:
 SOFT

Mat3: Mat3 Desc:

Formation Top Depth: 7
Formation End Depth: 60
Formation End Depth UOM: ft

Overburden and Bedrock

Materials Interval

Formation ID: 931070691

Layer: 1 **Color:** 6

General Color: BROWN Mat1: 05
Most Common Material: CLAY

Mat2: 85
Mat2 Desc: SOFT

Mat3: Mat3 Desc:

Formation Top Depth: 0

Elevation: Elevrc:

Zone: 18

East83: North83: Org CS:

UTMRC: 9

UTMRC Desc: unknown UTM

Order No: 20311700170

Location Method: na

Formation End Depth: 7
Formation End Depth UOM: ft

Overburden and Bedrock

Materials Interval

Formation ID: 931070695

Layer: 5 **Color:** 6

General Color: BROWN

 Mat1:
 17

 Most Common Material:
 SHALE

 Mat2:
 80

 Mat2 Desc:
 POROUS

Mat3:

Mat3 Desc:

Formation Top Depth: 105
Formation End Depth: 106
Formation End Depth UOM: ft

Overburden and Bedrock

Materials Interval

Formation ID: 931070694

 Layer:
 4

 Color:
 8

 General Color:
 BLACK

 Mat1:
 11

 Most Common Material:
 GRAVEL

Mat2:85Mat2 Desc:SOFT

Mat3: Mat3 Desc:

Formation Top Depth: 104
Formation End Depth: 105
Formation End Depth UOM: ft

Annular Space/Abandonment

Sealing Record

Plug ID: 933113708

 Layer:
 1

 Plug From:
 0

 Plug To:
 20

 Plug Depth UOM:
 ft

Method of Construction & Well

<u>Use</u>

Method Construction ID: 961528755

Method Construction Code: 1

Method Construction: Cable Tool

Other Method Construction:

Pipe Information

Pipe ID: 10598861

Casing No:

Comment: Alt Name:

Construction Record - Casing

Casing ID: 930087885

Layer: 2 Material: 4

Open Hole or Material: OPEN HOLE

Depth From:

Depth To:106Casing Diameter:6Casing Diameter UOM:inchCasing Depth UOM:ft

Construction Record - Casing

Casing ID: 930087884

Layer: 1
Material: 1
Open Hole or Material: STEEL

Depth From:

Depth To: 105
Casing Diameter: 7
Casing Diameter UOM: inch
Casing Depth UOM: ft

Results of Well Yield Testing

Pump Test ID: 991528755

Pump Set At:

Static Level: 35 Final Level After Pumping: 80 Recommended Pump Depth: 95 24 Pumping Rate: Flowing Rate: Recommended Pump Rate: 10 Levels UOM: ft Rate UOM: **GPM** Water State After Test Code: Water State After Test: **CLEAR** Pumping Test Method: 2 Pumping Duration HR: 1 **Pumping Duration MIN:** 0

Draw Down & Recovery

Pump Test Detail ID: 934649385

No

Test Type:

Flowing:

 Test Duration:
 45

 Test Level:
 80

 Test Level UOM:
 ft

Draw Down & Recovery

Pump Test Detail ID: 934906567

Test Type:

 Test Duration:
 60

 Test Level:
 80

 Test Level UOM:
 ft

Draw Down & Recovery

Pump Test Detail ID: 934105242

Test Type:

Test Devel: 15
Test Level: 80
Test Level UOM: ft

Draw Down & Recovery

Pump Test Detail ID: 934388868

Test Type:

 Test Duration:
 30

 Test Level:
 80

 Test Level UOM:
 ft

Water Details

Water ID: 933488582

Layer: 1
Kind Code: 3

Kind: SULPHUR
Water Found Depth: 105
Water Found Depth UOM: ft

Site:

con 3 ON

Database:

WWIS

Well ID: 1521570 Data Entry Status:

Construction Date: Data Src: 1

Primary Water Use:DomesticDate Received:8/17/1987Sec. Water Use:Selected Flag:Yes

Final Well Status: Water Supply Abandonment Rec:

 Water Type:
 Contractor:
 2351

 Casing Material:
 Form Version:
 1

 Audit No:
 12555
 Owner:

Tag: Street Name:

Construction Method: County: OTTAWA

 Elevation (m):
 Municipality:
 CUMBERLAND TOWNSHIP

 Elevation Reliability:
 Site Info:

Depth to Bedrock: Lot:

Well Depth:Concession:03Overburden/Bedrock:Concession Name:Pump Rate:Easting NAD83:Static Water Level:Northing NAD83:

Flowing (Y/N): Zone:
Flow Rate: UTM Reliability:

Clear/Cloudy:

Bore Hole Information

 Bore Hole ID:
 10043392
 Elevation:

 DP2BR:
 Elevrc:

Spatial Status: Zone: 18

Code OB:0East83:Code OB Desc:OverburdenNorth83:Open Hole:Org CS:

Cluster Kind: UTMRC: 9

Date Completed:6/30/1987UTMRC Desc:unknown UTMRemarks:Location Method:na

Order No: 20311700170

Elevrc Desc:
Location Source Date:

Supplier Comment:

Overburden and Bedrock
Materials Interval

Improvement Location Source: Improvement Location Method: Source Revision Comment:

Formation ID: 931048515

 Layer:
 3

 Color:
 8

 General Color:
 BLACK

Mat1: 11

Most Common Material: GRAVEL

Mat2: Mat2 Desc: Mat3: Mat3 Desc:

Formation Top Depth: 51
Formation End Depth: 57
Formation End Depth UOM: ft

Overburden and Bedrock

Materials Interval

Formation ID: 931048513

 Layer:
 1

 Color:
 7

 General Color:
 RED

 Mat1:
 05

 Most Common Material:
 CLAY

Mat2: Mat2 Desc: Mat3: Mat3 Desc:

Formation Top Depth: 0
Formation End Depth: 22
Formation End Depth UOM: ft

Overburden and Bedrock

Materials Interval

Formation ID: 931048514

 Layer:
 2

 Color:
 3

 General Color:
 BLUE

 Mat1:
 05

 Most Common Material:
 CLAY

Mat2: Mat2 Desc: Mat3: Mat3 Desc:

Formation Top Depth: 22
Formation End Depth: 51
Formation End Depth UOM: ft

Method of Construction & Well

<u>Use</u>

Method Construction ID:961521570Method Construction Code:1Method Construction:Cable Tool

Other Method Construction:

Pipe Information

 Pipe ID:
 10591962

 Casing No:
 1

 Comment:
 1

Alt Name:

Construction Record - Casing

Casing ID: 930075800 **Layer:** 1

Material: 1
Open Hole or Material: STEEL

Depth From:

Depth To: 57
Casing Diameter: 6
Casing Diameter UOM: inch
Casing Depth UOM: ft

Results of Well Yield Testing

Pump Test ID: 991521570

Pump Set At:
Static Level: 13
Final Level After Pumping: 44
Recommended Pump Depth: 51
Pumping Rate: 19

Flowing Rate:

Flowing:

Recommended Pump Rate: 10
Levels UOM: ft
Rate UOM: GPM
Water State After Test Code: 2

Water State After Test:CLOUDYPumping Test Method:2Pumping Duration HR:1Pumping Duration MIN:0

Draw Down & Recovery

Pump Test Detail ID:934652288Test Type:Draw Down

No

 Test Duration:
 45

 Test Level:
 44

 Test Level UOM:
 ft

Draw Down & Recovery

Pump Test Detail ID:934107045Test Type:Draw Down

 Test Duration:
 15

 Test Level:
 21

 Test Level UOM:
 ft

Draw Down & Recovery

Pump Test Detail ID: 934908960
Test Type: Draw Down

Test Duration: 60
Test Level: 44
Test Level UOM: ft

Draw Down & Recovery

Pump Test Detail ID:934390727Test Type:Draw Down

 Test Duration:
 30

 Test Level:
 29

 Test Level UOM:
 ft

Water Details

Water ID: 933479193

Layer: 1
Kind Code: 1

Kind: FRESH Water Found Depth: 57

Water Found Depth UOM:

Appendix: Database Descriptions

Environmental Risk Information Services (ERIS) can search the following databases. The extent of historical information varies with each database and current information is determined by what is publicly available to ERIS at the time of update. **Note:** Databases denoted with " * " indicates that the database will no longer be updated. See the individual database description for more information.

Abandoned Aggregate Inventory:

Provincial

AAGR

The MAAP Program maintains a database of abandoned pits and quarries. Please note that the database is only referenced by lot and concession and city/town location. The database provides information regarding the location, type, size, land use, status and general comments.*

Government Publication Date: Sept 2002*

Aggregate Inventory:

Provincial AGR

The Ontario Ministry of Natural Resources maintains a database of all active pits and quarries. The database provides information regarding the registered owner/operator, location name, operation type, approval type, and maximum annual tonnage.

Government Publication Date: Up to Sep 2020

Abandoned Mine Information System:

Provincial

AMIS

The Abandoned Mines Information System contains data on known abandoned and inactive mines located on both Crown and privately held lands. The information was provided by the Ministry of Northern Development and Mines (MNDM), with the following disclaimer: "the database provided has been compiled from various sources, and the Ministry of Northern Development and Mines makes no representation and takes no responsibility that such information is accurate, current or complete". Reported information includes official mine name, status, background information, mine start/end date, primary commodity, mine features, hazards and remediation.

Government Publication Date: 1800-Oct 2018

Anderson's Waste Disposal Sites:

Private

ANDR

The information provided in this database was collected by examining various historical documents which aimed to characterize the likely position of former waste disposal sites from 1860 to present. The research initiative behind the creation of this database was to identify those sites that are missing from the Ontario MOE Waste Disposal Site Inventory, as well as to provide revisions and corrections to the positions and descriptions of sites currently listed in the MOE inventory. In addition to historic waste disposal facilities, the database also identifies certain auto wreckers and scrap yards that have been extrapolated from documentary sources. Please note that the data is not warranted to be complete, exhaustive or authoritative. The information was collected for research purposes only.

Government Publication Date: 1860s-Present

Aboveground Storage Tanks:

Provincial

AST

Historical listing of aboveground storage tanks made available by the Department of Natural Resources and Forestry. Includes tanks used to hold water or petroleum. This dataset has been retired as of September 25, 2014 and will no longer be updated.

Government Publication Date: May 31, 2014

Automobile Wrecking & Supplies:

Private

AUWR

Order No: 20311700170

This database provides an inventory of known locations that are involved in the scrap metal, automobile wrecking/recycling, and automobile parts & supplies industry. Information is provided on the company name, location and business type.

Government Publication Date: 1999-Jun 30, 2020

Borehole: Provincial BORE

A borehole is the generalized term for any narrow shaft drilled in the ground, either vertically or horizontally. The information here includes geotechnical investigations or environmental site assessments, mineral exploration, or as a pilot hole for installing piers or underground utilities. Information is from many sources such as the Ministry of Transportation (MTO) boreholes from engineering reports and projects from the 1950 to 1990's in Southern Ontario. Boreholes from the Ontario Geological Survey (OGS) including The Urban Geology Analysis Information System (UGAIS) and the York Peel Durham Toronto (YPDT) database of the Conservation Authority Moraine Coalition. This database will include fields such as location, stratigraphy, depth, elevation, year drilled, etc. For all water well data or oil and gas well data for Ontario please refer to WWIS and OOGW.

Government Publication Date: 1875-Jul 2018

Provincial Certificates of Approval:

This database contains the following types of approvals: Air & Noise, Industrial Sewage, Municipal & Private Sewage, Waste Management Systems and Renewable Energy Approvals. The MOE in Ontario states that any facility that releases emissions to the atmosphere, discharges contaminants to ground or surface water, provides potable water supplies, or stores, transports or disposes of waste, must have a Certificate of Approval before it can operate lawfully. Fields include approval number, business name, address, approval date, approval type and status. This database will no longer be updated, as CofA's have been replaced by either Environmental Activity and Sector Registry (EASR) or Environmental Compliance Approval (ECA). Please refer to those individual databases for any information after Oct.31, 2011.

Government Publication Date: 1985-Oct 30, 2011*

Federal **Dry Cleaning Facilities: CDRY**

List of dry cleaning facilities made available by Environment and Climate Change Canada. Environment and Climate Change Canada's Tetrachloroethylene (Use in Dry Cleaning and Reporting Requirements) Regulations (SOR/2003-79) are intended to reduce releases of tetrachloroethylene to the environment from dry cleaning facilities.

Environment and Climate Change Canada cites the coronavirus pandemic as an explanation for delays in releasing data pursuant to requests.

Government Publication Date: Jan 2004-Dec 2017

Provincial Commercial Fuel Oil Tanks: **CFOT**

Locations of commercial underground fuel oil tanks. This is not a comprehensive or complete inventory of commercial fuel tanks in the province; this listing is a copy of records of registered commercial underground fuel oil tanks obtained under Access to Public Information. Note that the following types of tanks do not require registration: waste oil tanks in apartments, office buildings, residences, etc.; aboveground gas or diesel tanks. Records are not verified for accuracy or completeness.

Government Publication Date: Jul 31, 2020

Chemical Manufacturers and Distributors:

This database includes information from both a one time study conducted in 1992 and private source and is a listing of facilities that manufacture or distribute chemicals. The production of these chemical substances may involve one or more chemical reactions and/or chemical separation processes

Private

CHFM

Order No: 20311700170

(i.e. fractionation, solvent extraction, crystallization, etc.). Government Publication Date: 1999-Jan 31, 2020

Private **Chemical Register: CHM**

This database includes a listing of locations of facilities within the Province or Territory that either manufacture and/or distributes chemicals.

Government Publication Date: 1999-Jun 30, 2020

Compressed Natural Gas Stations:

Private CNG

Canada has a network of public access compressed natural gas (CNG) refuelling stations. These stations dispense natural gas in compressed form at 3,000 pounds per square inch (psi), the pressure which is allowed within the current Canadian codes and standards. The majority of natural gas refuelling is located at existing retail gasoline that have a separate refuelling island for natural gas. This list of stations is made available by the Canadian Natural Gas Vehicle Alliance.

Government Publication Date: Dec 2012 - Sep 2020

Inventory of Coal Gasification Plants and Coal Tar Sites:

Provincial COAL

This inventory includes both the "Inventory of Coal Gasification Plant Waste Sites in Ontario-April 1987" and the Inventory of Industrial Sites Producing or Using Coal Tar and Related Tars in Ontario-November 1988) collected by the MOE. It identifies industrial sites that produced and continue to produce or use coal tar and other related tars. Detailed information is available and includes: facility type, size, land use, information on adjoining properties, soil condition, site operators/occupants, site description, potential environmental impacts and historic maps available. This was a one-time inventory.*

Government Publication Date: Apr 1987 and Nov 1988*

Provincial Compliance and Convictions: CONV

This database summarizes the fines and convictions handed down by the Ontario courts beginning in 1989. Companies and individuals named here have been found guilty of environmental offenses in Ontario courts of law.

Government Publication Date: 1989-Dec 2019

Certificates of Property Use: Provincial CPU

This is a subset taken from Ontario's Environmental Registry (EBR) database. It will include all CPU's on the registry such as (EPA s. 168.6) -Certificate of Property Use.

Government Publication Date: 1994-Sep 30, 2020

Drill Hole Database:

Provincial DRL

The Ontario Drill Hole Database contains information on more than 113,000 percussion, overburden, sonic and diamond drill holes from assessment files on record with the department of Mines and Minerals. Please note that limited data is available for southern Ontario, as it was the last area to be completed. The database was created when surveys submitted to the Ministry were converted in the Assessment File Research Image Database (AFRI) project. However, the degree of accuracy (coordinates) as to the exact location of drill holes is dependent upon the source document submitted to the MNDM. Levels of accuracy used to locate holes are: centering on the mining claim; a sketch of the mining claim; a 1:50,000 map; a detailed company map; or from submitted a "Report of Work".

Government Publication Date: 1886 - Sep 2019

Delisted Fuel Tanks:

Provincial DTNK

List of fuel storage tank sites that were once found in - and have since been removed from - the list of fuel storage tanks made available by the regulatory agency under Access to Public Information.

Government Publication Date: Jul 31, 2020

Environmental Activity and Sector Registry:

Provincial EASR

On October 31, 2011, a smarter, faster environmental approvals system came into effect in Ontario. The EASR allows businesses to register certain activities with the ministry, rather than apply for an approval. The registry is available for common systems and processes, to which preset rules of operation can be applied. The EASR is currently available for: heating systems, standby power systems and automotive refinishing. Businesses whose activities aren't subject to the EASR may apply for an ECA (Environmental Compliance Approval), Please see our ECA database.

Government Publication Date: Oct 2011-Oct 31, 2020

Environmental Registry:

Provincial EBR

The Environmental Registry lists proposals, decisions and exceptions regarding policies, Acts, instruments, or regulations that could significantly affect the environment. Through the Registry, thirteen provincial ministries notify the public of upcoming proposals and invite their comments. For example, if a local business is requesting a permit, license, or certificate of approval to release substances into the air or water; these are notified on the registry. Data includes: Approval for discharge into the natural environment other than water (i.e. Air) - EPA s. 9, Approval for sewage works - OWRA s. 53(1), and EPA s. 27 - Approval for a waste disposal site. For information regarding Permit to Take Water (PTTW), Certificate of Property Use (CPU) and (ORD) Orders please refer to those individual databases.

Government Publication Date: 1994-Sep 30, 2020

Environmental Compliance Approval:

Provincial FCA

On October 31, 2011, a smarter, faster environmental approvals system came into effect in Ontario. In the past, a business had to apply for multiple approvals (known as certificates of approval) for individual processes and pieces of equipment. Today, a business either registers itself, or applies for a single approval, depending on the types of activities it conducts. Businesses whose activities aren't subject to the EASR may apply for an ECA. A single ECA addresses all of a business's emissions, discharges and wastes. Separate approvals for air, noise and waste are no longer required. This database will also include Renewable Energy Approvals. For certificates of approval prior to Nov 1st, 2011, please refer to the CA database. For all Waste Disposal Sites please refer to the WDS database.

Government Publication Date: Oct 2011-Oct 31, 2020

Environmental Effects Monitoring:

Federal

EEM

The Environmental Effects Monitoring program assesses the effects of effluent from industrial or other sources on fish, fish habitat and human usage of fisheries resources. Since 1992, pulp and paper mills have been required to conduct EEM studies under the Pulp and Paper Effluent Regulations. This database provides information on the mill name, geographical location and sub-lethal toxicity data.

Government Publication Date: 1992-2007*

ERIS Historical Searches:

Private EHS

ERIS has compiled a database of all environmental risk reports completed since March 1999. Available fields for this database include: site location, date of report, type of report, and search radius. As per all other databases, the ERIS database can be referenced on both the map and "Statistical Profile" page.

Government Publication Date: 1999-Jul 31, 2020

Environmental Issues Inventory System:

Federal

EIIS

Order No: 20311700170

The Environmental Issues Inventory System was developed through the implementation of the Environmental Issues and Remediation Plan. This plan was established to determine the location and severity of contaminated sites on inhabited First Nation reserves, and where necessary, to remediate those that posed a risk to health and safety; and to prevent future environmental problems. The EIIS provides information on the reserve under investigation, inventory number, name of site, environmental issue, site action (Remediation, Site Assessment), and date investigation completed.

Government Publication Date: 1992-2001*

Emergency Management Historical Event:

Provincial EMHE al Resources by Order-In-Council (O

List of locations of historical occurrences of emergency events, including those assigned to the Ministry of Natural Resources by Order-In-Council (OIC) under the Emergency Management and Civil Protection Act, as well as events where MNR provided requested emergency response assistance. Many of these events will have involved community evacuations, significant structural loss, and/or involvement of MNR emergency response staff. These events fall into one of ten (10) type categories: Dam Failure; Drought / Low Water; Erosion; Flood; Forest Fire; Soil and Bedrock Instability; Petroleum Resource Center Event, EMO Requested Assistance, Continuity of Operations Event, Other Requested Assistance. EMHE record details are reproduced by ERIS under License with the Ontario Ministry of Natural Resources © Queen's Printer for Ontario, 2017.

Government Publication Date: Dec 31, 2016

Environmental Penalty Annual Report:

Provincial

EPAR

This database contains data from Ontario's annual environmental penalty report published by the Ministry of the Environment and Climate Change. These reports provide information on environmental penalties for land or water violations issued to companies in one of the nine industrial sectors covered by the Municipal Industrial Strategy for Abatement (MISA) regulations.

Government Publication Date: Jan 1, 2011 - Dec 31, 2019

List of Expired Fuels Safety Facilities:

Provincial

EXP

List of facilities and tanks for which there was once a fuel registration. This is not a comprehensive or complete inventory of expired tanks/tank facilities in the province; this listing is a copy of previously registered tanks and facilities obtained under Access to Public Information. Includes private fuel outlets, bulk plants, fuel oil tanks, gasoline stations, marinas, propane filling stations, liquid fuel tanks, piping systems, etc; includes tanks which have been removed from the ground.

Notes: registration was not required for private fuel underground/aboveground storage tanks prior to January 1990, nor for furnace oil tanks prior to May 1, 2002; registration is not required for waste oil tanks in apartments, office buildings, residences, etc., or aboveground gas or diesel tanks. Records are not verified for accuracy or completeness.

Government Publication Date: Jul 31, 2020

Federal Convictions: Federal FCON

Environment Canada maintains a database referred to as the "Environmental Registry" that details prosecutions under the Canadian Environmental Protection Act (CEPA) and the Fisheries Act (FA). Information is provided on the company name, location, charge date, offence and penalty.

Government Publication Date: 1988-Jun 2007*

Contaminated Sites on Federal Land:

Federal

ECS.

The Federal Contaminated Sites Inventory includes information on known federal contaminated sites under the custodianship of departments, agencies and consolidated Crown corporations as well as those that are being or have been investigated to determine whether they have contamination arising from past use that could pose a risk to human health or the environment. The inventory also includes non-federal contaminated sites for which the Government of Canada has accepted some or all financial responsibility. It does not include sites where contamination has been caused by, and which are under the control of, enterprise Crown corporations, private individuals, firms or other levels of government. Includes fire training sites and sites at which Per- and Polyfluoroalkyl Substances (PFAS) are a concern.

Government Publication Date: Jun 2000-Apr 2020

Fisheries & Oceans Fuel Tanks:

Federal

FOFT

Fisheries & Oceans Canada maintains an inventory of aboveground & underground fuel storage tanks located on Fisheries & Oceans property or controlled by DFO. Our inventory provides information on the site name, location, tank owner, tank operator, facility type, storage tank location, tank contents & capacity, and date of tank installation.

Government Publication Date: 1964-Sep 2019

Federal Identification Registry for Storage Tank Systems (FIRSTS):

Federal

FRST

Order No: 20311700170

A list of federally regulated Storage tanks from the Federal Identification Registry for Storage Tank Systems (FIRSTS). FIRSTS is Environment and Climate Change Canada's database of storage tank systems subject to the Storage Tank for Petroleum Products and Allied Petroleum Products Regulations. The main objective of the Regulations is to prevent soil and groundwater contamination from storage tank systems located on federal and aboriginal lands. Storage tank systems that do not have a valid identification number displayed in a readily visible location on or near the storage tank system may be refused product delivery.

Government Publication Date: May 31, 2018

For the Storage Tank:

Provincial FST

List of registered private and retail fuel storage tanks. This is not a comprehensive or complete inventory of private and retail fuel storage tanks in the province; this listing is a copy of registered private and retail fuel storage tanks, obtained under Access to Public Information.

Notes: registration was not required for private fuel underground/aboveground storage tanks prior to January 1990, nor for furnace oil tanks prior to May 1, 2002; registration is not required for waste oil tanks in apartments, office buildings, residences, etc., or aboveground gas or diesel tanks. Records are not verified for accuracy or completeness.

Government Publication Date: Jul 31, 2020

Fuel Storage Tank - Historic:

Provincial FSTH

The Fuels Safety Branch of the Ontario Ministry of Consumer and Commercial Relations maintained a database of all registered private fuel storage tanks. Public records of private fuel storage tanks are only available since the registration became effective in September 1989. This information is now collected by the Technical Standards and Safety Authority.

Government Publication Date: Pre-Jan 2010*

Ontario Regulation 347 Waste Generators Summary:

Provincial

GEN

Regulation 347 of the Ontario EPA defines a waste generation site as any site, equipment and/or operation involved in the production, collection, handling and/or storage of regulated wastes. A generator of regulated waste is required to register the waste generation site and each waste produced, collected, handled, or stored at the site. This database contains the registration number, company name and address of registered generators including the types of hazardous wastes generated. It includes data on waste generating facilities such as: drycleaners, waste treatment and disposal facilities, machine shops, electric power distribution etc. This information is a summary of all years from 1986 including the most currently available data. Some records may contain, within the company name, the phrase "See & Use..." followed by a series of letters and numbers. This occurs when one company is amalgamated with or taken over by another registered company. The number listed as "See & Use", refers to the new ownership and the other identification number refers to the original ownership. This phrase serves as a link between the 2 companies until operations have been fully transferred.

Government Publication Date: 1986-Jul 31, 2020

Greenhouse Gas Emissions from Large Facilities:

Federal

GHG

List of greenhouse gas emissions from large facilities made available by Environment Canada. Greenhouse gas emissions in kilotonnes of carbon dioxide equivalents (kt CO2 eq).

Government Publication Date: 2013-Dec 2018

TSSA Historic Incidents:

Provincial HINC

List of historic incidences of spills and leaks of diesel, fuel oil, gasoline, natural gas, propane, and hydrogen recorded by the TSSA in their previous incident tracking system. The TSSA's Fuels Safety Program administers the Technical Standards & Safety Act 2000, providing fuel-related safety services associated with the safe transportation, storage, handling and use of fuels such as gasoline, diesel, propane, natural gas and hydrogen. Under this Act, the TSSA regulates fuel suppliers, storage facilities, transport trucks, pipelines, contractors and equipment or appliances that use fuels. Records are not verified for accuracy or completeness. This is not a comprehensive or complete inventory of historical fuel spills and leaks in the province. This listing is a copy of the data captured at one moment in time and is hence limited by the record date provided here.

Government Publication Date: 2006-June 2009*

Indian & Northern Affairs Fuel Tanks:

Federal

IAFT

The Department of Indian & Northern Affairs Canada (INAC) maintains an inventory of aboveground & underground fuel storage tanks located on both federal and crown land. Our inventory provides information on the reserve name, location, facility type, site/facility name, tank type, material & ID number, tank contents & capacity, and date of tank installation.

Government Publication Date: 1950-Aug 2003*

Fuel Oil Spills and Leaks:

Provincial

NC

Listing of spills and leaks of diesel, fuel oil, gasoline, natural gas, propane, and hydrogen reported to the Spills Action Centre (SAC). This is not a comprehensive or complete inventory of fuel-related leaks, spills, and incidents in the province; this listing in a copy of incidents reported to the SAC, obtained under Access to Public Information. Includes incidents from fuel-related hazards such as spills, fires, and explosions. Records are not verified for accuracy or completeness.

Government Publication Date: Jul 31, 2020

Landfill Inventory Management Ontario:

Provincial

LIMO

The Landfill Inventory Management Ontario (LIMO) database is updated every year, as the Ministry of the Environment, Conservation and Parks compiles new and updated information. Includes small and large landfills currently operating as well as those which are closed and historic. Operators of larger landfills provide landfill information for the previous operating year to the ministry for LIMO including: estimated amount of total waste received, landfill capacity, estimated total remaining landfill capacity, fill rates, engineering designs, reporting and monitoring details, size of location, service area, approved waste types, leachate of site treatment, contaminant attenuation zone and more. The small landfills include information such as site owner, site location and certificate of approval # and status.

Government Publication Date: Feb 28, 2019

Canadian Mine Locations:

Private

MINE

Order No: 20311700170

This information is collected from the Canadian & American Mines Handbook. The Mines database is a national database that provides over 290 listings on mines (listed as public companies) dealing primarily with precious metals and hard rocks. Listed are mines that are currently in operation, closed, suspended, or are still being developed (advanced projects). Their locations are provided as geographic coordinates (x, y and/or longitude, latitude). As of 2002, data pertaining to Canadian smelters and refineries has been appended to this database.

Government Publication Date: 1998-2009*

Mineral Occurrences:

Provincial MNR

In the early 70's, the Ministry of Northern Development and Mines created an inventory of approximately 19,000 mineral occurrences in Ontario, in regard to metallic and industrial minerals, as well as some information on building stones and aggregate deposits. Please note that the "Horizontal Positional Accuracy" is approximately +/- 200 m. Many reference elements for each record were derived from field sketches using pace or chain/tape measurements against claim posts or topographic features in the area. The primary limiting factor for the level of positional accuracy is the scale of the source material. The testing of horizontal accuracy of the source materials was accomplished by comparing the plan metric (X and Y) coordinates of that point with the coordinates of the same point as defined from a source of higher accuracy.

Government Publication Date: 1846-Jan 2020

National Analysis of Trends in Emergencies System (NATES):

Federal

NATE

In 1974 Environment Canada established the National Analysis of Trends in Emergencies System (NATES) database, for the voluntary reporting of significant spill incidents. The data was to be used to assist in directing the work of the emergencies program. NATES ran from 1974 to 1994. Extensive information is available within this database including company names, place where the spill occurred, date of spill, cause, reason and source of spill, damage incurred, and amount, concentration, and volume of materials released.

Government Publication Date: 1974-1994*

Non-Compliance Reports:

Provincial

NCPL

The Ministry of the Environment provides information about non-compliant discharges of contaminants to air and water that exceed legal allowable limits, from regulated industrial and municipal facilities. A reported non-compliance failure may be in regard to a Control Order, Certificate of Approval, Sectoral Regulation or specific regulation/act.

Government Publication Date: Dec 31, 2018

National Defense & Canadian Forces Fuel Tanks:

Federal

NDFT

The Department of National Defense and the Canadian Forces maintains an inventory of all aboveground & underground fuel storage tanks located on DND lands. Our inventory provides information on the base name, location, tank type & capacity, tank contents, tank class, date of tank installation, date tank last used, and status of tank as of May 2001. This database will no longer be updated due to the new National Security protocols which have prohibited any release of this database.

Government Publication Date: Up to May 2001*

National Defense & Canadian Forces Spills:

Federal

NDSP

The Department of National Defense and the Canadian Forces maintains an inventory of spills to land and water. All spill sites have been classified under the "Transportation of Dangerous Goods Act - 1992". Our inventory provides information on the facility name, location, spill ID #, spill date, type of spill, as well as the quantity of substance spilled & recovered.

Government Publication Date: Mar 1999-Apr 2018

National Defence & Canadian Forces Waste Disposal Sites:

Federal

NDWD

The Department of National Defence and the Canadian Forces maintains an inventory of waste disposal sites located on DND lands. Where available, our inventory provides information on the base name, location, type of waste received, area of site, depth of site, year site opened/closed and status.

Government Publication Date: 2001-Apr 2007*

National Energy Board Pipeline Incidents:

Federal

NEBI

Locations of pipeline incidents from 2008 to present, made available by the Canada Energy Regulator (CER) - previously the National Energy Board (NEB). Includes incidents reported under the Onshore Pipeline Regulations and the Processing Plant Regulations related to pipelines under federal jurisdiction, does not include incident data related to pipelines under provincial or territorial jurisdiction.

Government Publication Date: 2008-Mar 31, 2020

National Energy Board Wells:

Federal

NEBP

Order No: 20311700170

The NEBW database contains information on onshore & offshore oil and gas wells that are outside provincial jurisdiction(s) and are thereby regulated by the National Energy Board. Data is provided regarding the operator, well name, well ID No./UWI, status, classification, well depth, spud and release

Government Publication Date: 1920-Feb 2003*

National Environmental Emergencies System (NEES):

In 2000, the Emergencies program implemented NEES, a reporting system for spills of hazardous substances. For the most part, this system only captured data from the Atlantic Provinces, some from Quebec and Ontario and a portion from British Columbia. Data for Alberta, Saskatchewan, Manitoba and the Territories was not captured. However, NEES is also a repository for previous Environment Canada spill datasets. NEES is composed of the historic datasets ' or Trends ' which dates from approximately 1974 to present. NEES Trends is a compilation of historic databases, which were merged and includes data from NATES (National Analysis of Trends in Emergencies System), ARTS (Atlantic Regional Trends System), and NEES. In 2001, the Emergencies Program determined that variations in reporting regimes and requirements between federal and provincial agencies made national spill reporting and trend analysis difficult to achieve. As a consequence, the department has focused efforts on capturing data on spills of substances which fall under its legislative authority only (CEPA and FA). As such, the NEES database will be decommissioned in December 2004.

Government Publication Date: 1974-2003*

National PCB Inventory: Federal NPCB

Environment Canada's National PCB inventory includes information on in-use PCB containing equipment in Canada including federal, provincial and private facilities. Federal out-of-service PCB containing equipment and PCB waste owned by the federal government or by federally regulated industries such as airlines, railway companies, broadcasting companies, telephone and telecommunications companies, pipeline companies, etc. are also listed. Although it is not Environment Canada's mandate to collect data on non-federal PCB waste, the National PCB inventory includes some information on provincial and private PCB waste and storage sites. Some addresses provided may be Head Office addresses and are not necessarily the location of where the waste is being used or stored.

Government Publication Date: 1988-2008*

National Pollutant Release Inventory:

Federal NPRI

Federal

Environment Canada has defined the National Pollutant Release Inventory ("NPRI") as a federal government initiative designed to collect comprehensive national data regarding releases to air, water, or land, and waste transfers for recycling for more than 300 listed substances.

Government Publication Date: 1993-May 2017

Oil and Gas Wells:

Private OGWE

The Nickle's Energy Group (publisher of the Daily Oil Bulletin) collects information on drilling activity including operator and well statistics. The well information database includes name, location, class, status and depth. The main Nickle's database is updated on a daily basis, however, this database is updated on a monthly basis. More information is available at www.nickles.com.

Government Publication Date: 1988-Aug 31, 2020

Ontario Oil and Gas Wells:

Provincial OOGW

In 1998, the MNR handed over to the Ontario Oil, Gas and Salt Resources Corporation, the responsibility of maintaining a database of oil and gas wells drilled in Ontario. The OGSR Library has over 20,000+ wells in their database. Information available for all wells in the ERIS database include well owner/operator, location, permit issue date, and well cap date, license No., status, depth and the primary target (rock unit) of the well being drilled. All geology/stratigraphy table information, plus all water table information is also provide for each well record.

Government Publication Date: 1800-Jun 2020

Inventory of PCB Storage Sites:

Provincial

OPCB

The Ontario Ministry of Environment, Waste Management Branch, maintains an inventory of PCB storage sites within the province. Ontario Regulation 11/82 (Waste Management - PCB) and Regulation 347 (Generator Waste Management) under the Ontario EPA requires the registration of inactive PCB storage equipment and/or disposal sites of PCB waste with the Ontario Ministry of Environment. This database contains information on: 1) waste quantities; 2) major and minor sites storing liquid or solid waste; and 3) a waste storage inventory.

Government Publication Date: 1987-Oct 2004; 2012-Dec 2013

Orders: Provincial ORD

This is a subset taken from Ontario's Environmental Registry (EBR) database. It will include all Orders on the registry such as (EPA s. 17) - Order for remedial work, (EPA s. 18) - Order for preventative measures, (EPA s. 43) - Order for removal of waste and restoration of site, (EPA s. 44) - Order for conformity with Act for waste disposal sites, (EPA s. 136) - Order for performance of environmental measures.

Government Publication Date: 1994-Sep 30, 2020

Canadian Pulp and Paper:

Private

PAP

This information is part of the Pulp and Paper Canada Directory. The Directory provides a comprehensive listing of the locations of pulp and paper mills and the products that they produce.

Government Publication Date: 1999, 2002, 2004, 2005, 2009-2014

Parks Canada Fuel Storage Tanks:

Federal

PCFT

Order No: 20311700170

Canadian Heritage maintains an inventory of known fuel storage tanks operated by Parks Canada, in both National Parks and at National Historic Sites. The database details information on site name, location, tank install/removal date, capacity, fuel type, facility type, tank design and owner/operator.

Government Publication Date: 1920-Jan 2005

Pesticide Register:

Provincial PES

The Ontario Ministry of the Environment and Climate Change maintains a database of licensed operators and vendors of registered pesticides.

Government Publication Date: Oct 2011-Oct 31, 2020

Provincial PINC Provincial PINC

List of pipeline incidents (strikes, leaks, spills). This is not a comprehensive or complete inventory of pipeline incidents in the province; this listing in an historical copy of records previously obtained under Access to Public Information. Records are not verified for accuracy or completeness. The coronavirus pandemic is cited by the agency responsible for tank regulations and data as an explanation for delays in releasing data pursuant to requests.

Government Publication Date: Feb 28, 2017

Private and Retail Fuel Storage Tanks:

Provincial

PRT

The Fuels Safety Branch of the Ontario Ministry of Consumer and Commercial Relations maintained a database of all registered private fuel storage tanks and licensed retail fuel outlets. This database includes an inventory of locations that have gasoline, oil, waste oil, natural gas and/or propane storage tanks on their property. The MCCR no longer collects this information. This information is now collected by the Technical Standards and Safety Authority (TSSA).

Government Publication Date: 1989-1996*

Permit to Take Water:

Provincial PTTW

This is a subset taken from Ontario's Environmental Registry (EBR) database. It will include all PTTW's on the registry such as OWRA s. 34 - Permit to take water.

Government Publication Date: 1994-Sep 30, 2020

Ontario Regulation 347 Waste Receivers Summary:

Provincial

REC

Part V of the Ontario Environmental Protection Act ("EPA") regulates the disposal of regulated waste through an operating waste management system or a waste disposal site operated or used pursuant to the terms and conditions of a Certificate of Approval or a Provisional Certificate of Approval. Regulation 347 of the Ontario EPA defines a waste receiving site as any site or facility to which waste is transferred by a waste carrier. A receiver of regulated waste is required to register the waste receiving facility. This database represents registered receivers of regulated wastes, identified by registration number, company name and address, and includes receivers of waste such as: landfills, incinerators, transfer stations, PCB storage sites, sludge farms and water pollution control plants. This information is a summary of all years from 1986 including the most currently available data.

Government Publication Date: 1986-2016

Record of Site Condition:

Provincial RSC

The Record of Site Condition (RSC) is part of the Ministry of the Environment's Brownfields Environmental Site Registry. Protection from environmental cleanup orders for property owners is contingent upon documentation known as a record of site condition (RSC) being filed in the Environmental Site Registry. In order to file an RSC, the property must have been properly assessed and shown to meet the soil, sediment and groundwater standards appropriate for the use (such as residential) proposed to take place on the property. The Record of Site Condition Regulation (O. Reg. 153/04) details requirements related to site assessment and clean up.

RSCs filed after July 1, 2011 will also be included as part of the new (O.Reg. 511/09).

Government Publication Date: 1997-Sept 2001, Oct 2004-Sep 2020

Retail Fuel Storage Tanks:

Private RST

This database includes an inventory of retail fuel outlet locations (including marinas) that have on their property gasoline, oil, waste oil, natural gas and / or propane storage tanks.

Government Publication Date: 1999-Jun 30, 2020

Scott's Manufacturing Directory:

Private

SCT

Order No: 20311700170

Scott's Directories is a data bank containing information on over 200,000 manufacturers across Canada. Even though Scott's listings are voluntary, it is the most comprehensive database of Canadian manufacturers available. Information concerning a company's address, plant size, and main products are included in this database.

Government Publication Date: 1992-Mar 2011*

Ontario Spills:

Provincial SPL

List of spills and incidents made available the Ministry of the Environment, Conservation and Parks. This database identifies information such as location (approximate), type and quantity of contaminant, date of spill, environmental impact, cause, nature of impact, etc. Information from 1988-2002 was part of the ORIS (Occurrence Reporting Information System). The SAC (Spills Action Centre) handles all spills reported in Ontario. Regulations for spills in Ontario are part of the MOE's Environmental Protection Act, Part X.

The Ministry of the Environment, Conservation and Parks cites the coronavirus pandemic as an explanation for delays in releasing data pursuant to requests.

Government Publication Date: 1988-Nov 2019

Wastewater Discharger Registration Database:

Information under this heading is combination of the following 2 programs. The Municipal/Industrial Strategy for Abatement (MISA) division of the Ontario Ministry of Environment maintained a database of all direct dischargers of toxic pollutants within nine sectors including: Electric Power Generation; Mining; Petroleum Refining; Organic Chemicals; Inorganic Chemicals; Pulp & Paper; Metal Casting; Iron & Steel; and Quarries. All sampling information is now collected and stored within the Sample Result Data Store (SRDS).

Government Publication Date: 1990-Dec 31, 2017

Private Anderson's Storage Tanks: **TANK**

The information provided in this database was collected by examining various historical documents, which identified the location of former storage tanks, containing substances such as fuel, water, gas, oil, and other various types of miscellaneous products. Information is available in regard to business operating at tank site, tank location, permit year, permit & installation type, no. of tanks installed & configuration and tank capacity. Data contained within this database pertains only to the city of Toronto and is not warranted to be complete, exhaustive or authoritative. The information was collected for research purposes only.

Government Publication Date: 1915-1953*

Transport Canada Fuel Storage Tanks:

Federal **TCFT**

List of fuel storage tanks currently or previously owned or operated by Transport Canada. This inventory also includes tanks on The Pickering Lands, which refers to 7,530 hectares (18,600 acres) of land in Pickering, Markham, and Uxbridge owned by the Government of Canada since 1972; properties on this land has been leased by the government since 1975, and falls under the Site Management Policy of Transport Canada, but is administered by Public Works and Government Services Canada. This inventory provides information on the site name, location, tank age, capacity and fuel type.

Government Publication Date: 1970-Aug 2019

Variances for Abandonment of Underground Storage Tanks:

Provincial VAR

Provincial

Listing of variances granted for storage tank abandonment. This is not a comprehensive or complete inventory of tank abandonment variances in the province; this listing is a copy of tank abandonment variance records previously obtained under Access to Public Information. In Ontario, registered underground storage tanks must be removed within two years of disuse; if removal of a tank is not feasible, an application may be sought for a variance from this code requirement.

Records are not verified for accuracy or completeness.

Government Publication Date: Jul 31, 2020

Waste Disposal Sites - MOE CA Inventory:

Provincial WDS

The Ontario Ministry of Environment, Waste Management Branch, maintains an inventory of known open (active or inactive) and closed disposal sites in the Province of Ontario. Active sites maintain a Certificate of Approval, are approved to receive and are receiving waste. Inactive sites maintain Certificate(s) of Approval but are not receiving waste. Closed sites are not receiving waste. The data contained within this database was compiled from the MOE's Certificate of Approval database. Locations of these sites may be cross-referenced to the Anderson database described under ERIS's Private Source Database section, by the CA number. All new Environmental Compliance Approvals handed out after Oct 31, 2011 for Waste Disposal Sites will still be found in this database.

Government Publication Date: Oct 2011-Oct 31, 2020

Waste Disposal Sites - MOE 1991 Historical Approval Inventory:

Provincial **WDSH**

In June 1991, the Ontario Ministry of Environment, Waste Management Branch, published the "June 1991 Waste Disposal Site Inventory", of all known active and closed waste disposal sites as of October 30st, 1990. For each "active" site as of October 31st 1990, information is provided on site location, site/CA number, waste type, site status and site classification. For each "closed" site as of October 31st 1990, information is provided on site location, site/CA number, closure date and site classification. Locations of these sites may be cross-referenced to the Anderson database described under ERIS's Private Source Database section, by the CA number.

Government Publication Date: Up to Oct 1990*

Water Well Information System:

Provincial

WWIS

Order No: 20311700170

This database describes locations and characteristics of water wells found within Ontario in accordance with Regulation 903. It includes such information as coordinates, construction date, well depth, primary and secondary use, pump rate, static water level, well status, etc. Also included are detailed stratigraphy information, approximate depth to bedrock and the approximate depth to the water table.

Government Publication Date: Apr 30, 2020

Definitions

<u>Database Descriptions:</u> This section provides a detailed explanation for each database including: source, information available, time coverage, and acronyms used. They are listed in alphabetic order.

<u>Detail Report</u>: This is the section of the report which provides the most detail for each individual record. Records are summarized by location, starting with the project property followed by records in closest proximity.

<u>Distance:</u> The distance value is the distance between plotted points, not necessarily the distance between the sites' boundaries. All values are an approximation.

<u>Direction</u>: The direction value is the compass direction of the site in respect to the project property and/or center point of the report.

Elevation: The elevation value is taken from the location at which the records for the site address have been plotted. All values are an approximation. Source: Google Elevation API.

Executive Summary: This portion of the report is divided into 3 sections:

'Report Summary'- Displays a chart indicating how many records fall on the project property and, within the report search radii.

'Site Report Summary'-Project Property'- This section lists all the records which fall on the project property. For more details, see the 'Detail Report' section.

'Site Report Summary-Surrounding Properties'- This section summarizes all records on adjacent properties, listing them in order of proximity from the project property. For more details, see the 'Detail Report' section.

<u>Map Key:</u> The map key number is assigned according to closest proximity from the project property. Map Key numbers always start at #1. The project property will always have a map key of '1' if records are available. If there is a number in brackets beside the main number, this will indicate the number of records on that specific property. If there is no number in brackets, there is only one record for that property.

The symbol and colour used indicates 'elevation': the red inverted triangle will dictate 'ERIS Sites with Lower Elevation', the yellow triangle will dictate 'ERIS Sites with Higher Elevation' and the orange square will dictate 'ERIS Sites with Same Elevation.'

<u>Unplottables:</u> These are records that could not be mapped due to various reasons, including limited geographic information. These records may or may not be in your study area, and are included as reference.