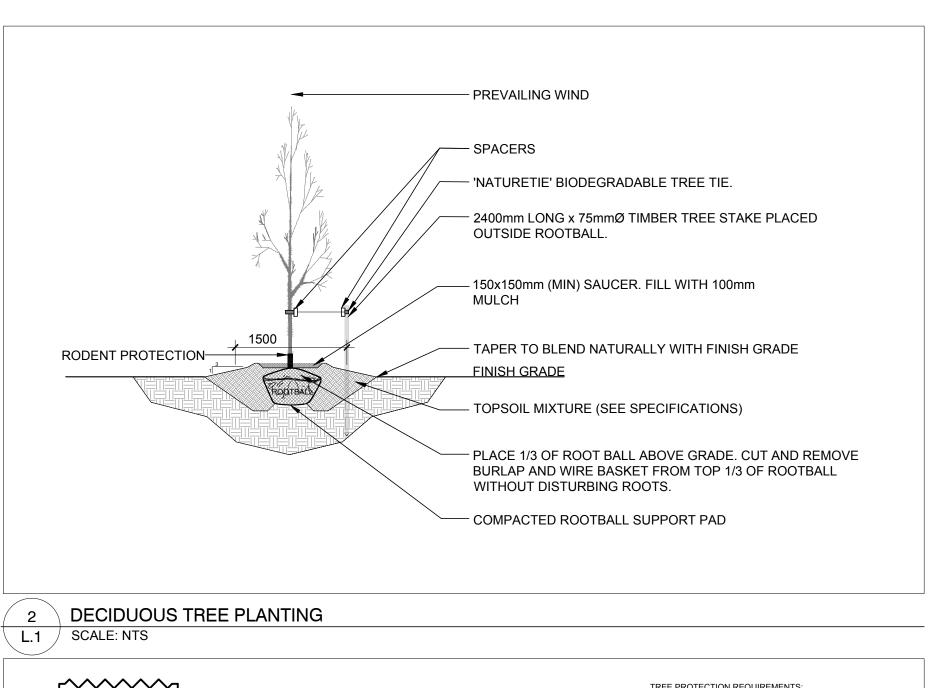
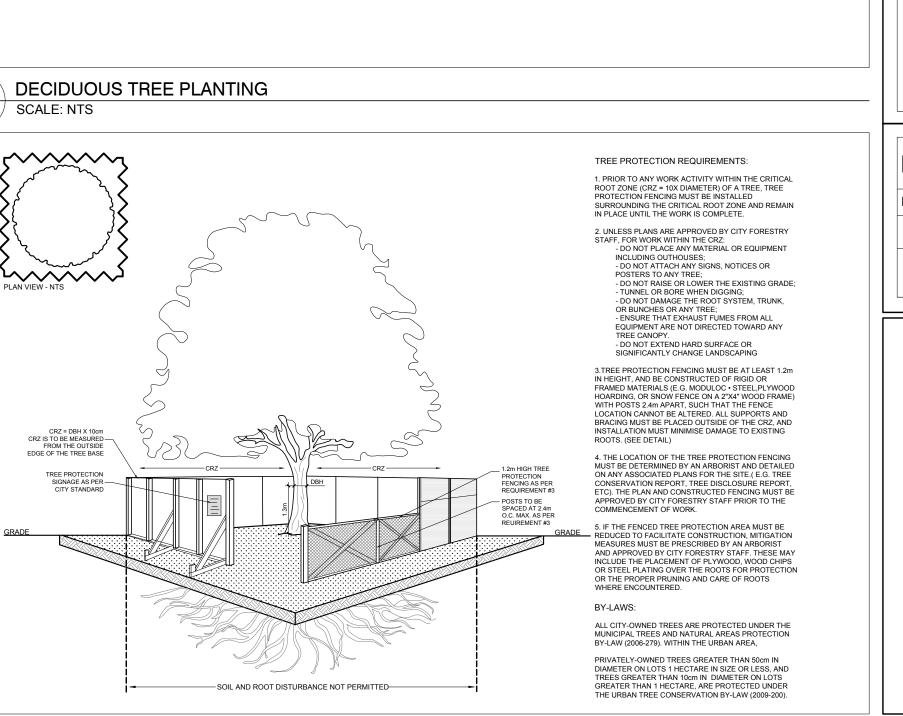


L.1 | SCALE 1:100





L.1 / SCALE: NTS

EXISTING TREE LIST KEY QTY. BOTANICAL NAME CONDITION REMARKS OWNERSHIP COMMON NAME 211 Clarence & 305 Cumberland Acer negundo Manitoba Maple 650mm DBH To remain City of Ottawa 400mm DBH GOOD Acer platanoides Norway Maple To remain Acer platanoides 300mm DBH GOOD To remain City of Ottawa Norway Maple

PROPOSED PLANT LIST									
KEY	QTY.	BOTANICAL NAME	COMMON NAME	SIZE	CONDITION	REMARKS			
TREES									
GB	1	Ginkgo biloba	Maidenhair Tree	60mm cal.	B&B	Male tree			

GENERAL NOTES:

- 1. IT IS THE RESPONSIBILITY OF THE APPROPRIATE CONTRACTOR OR OFFICIAL TO REPORT ANY ERRORS, OMISSIONS OR DISCREPANCIES ON THIS PLAN WITH ACTUAL SITE CONDITIONS TO THE LANDSCAPE ARCHITECT BEFORE PROCEEDING WITH
- 2. THE CONTRACTOR IS TO NOTIFY ALL UTILITY COMPANIES AND AUTHORITIES PRIOR TO ANY EXCAVATION AND ASCERTAIN LOCATIONS OF UNDERGROUND SERVICES.
- 3. THE CONTRACTOR IS TO REINSTATE ALL AREAS AND ITEMS DAMAGED AS A RESULT OF CONSTRUCTION ACTIVITY. 4. THE CONTRACTOR IS TO COMPLY WITH ALL PERTINENT CODES AND BY-LAWS.
- 5. THE CONTRACTOR IS TO MAINTAIN A POSITIVE SURFACE RUN-OFF THROUGHOUT THE ENTIRE CONSTRUCTION PERIOD.
- 6. THE LANDSCAPE ARCHITECT IS NOT RESPONSIBLE FOR SUBSURFACE CONDITIONS. 7. THE CONTRACTOR IS TO IDENTIFY ALL EXISTING TREES TO REMAIN ON SITE WITH THE LANDSCAPE ARCHITECT PRIOR TO
- 8. THE CONTRACTOR IS TO STAKE THE PROPOSED LOCATION OF ALL PLANT MATERIAL IN CONJUNCTION WITH THE LANDSCAPE
- ARCHITECT PRIOR TO EXCAVATION. 9. MINIMUM DISTANCES FOR SELECTED DECIDUOUS TREES ARE AS FOLLOWS:
- 9.1. BUILDING FOUNDATIONS 7.5M
 - 9.2. SIDEWALKS 1.5M
 - 9.3. PUBLIC STREETS 2.5M
 - 9.4. UNDERGROUND INFRASTRUCTURE 2.0M
- 10. ALL TREES WITHIN 1M OF UNDERGROUND UTILITY TRENCHES ARE TO BE EXCAVATED BY HAND. 11. REMOVE ALL PROTECTIVE WRAPPING FROM TREE TRUNKS AFTER INSTALLATION.
- 12. STAKING OF TREES SHALL ONLY BE PERFORMED IF NECESSARY.
- 13. ENSURE THAT MULCH IS PULLED BACK A MINIMUM DISTANCE OF 75MM FROM BASE OF TREE TRUNK.

1	ISSUED FOR SITE PLAN CONTROL	05/30/2022	ML	JL
		- .		

TREE PROTECTION FENCE

CLARENCE GATE HOLDINGS

architect

tel: (613) 267-0817 ghodgins.gha@gmail.com

Unit 275, 30 COLONNADE ROAD, OTTAWA, ONTARIO K2E 7J6 TEL. (613) 727-8226 E-mail: fsdsurveys@bellnet.ca

EXISTING TREE TO REMAIN

PROPOSED DECIDUOUS TREE

PROPOSED RIVERSTONE MULCH

PROPOSED SAWCUT CONCRETE

PROPOSED SOD

SURVEYORS: FARLEY, SMITH & DENIS SURVEYING LTD.

CONSULTANTS

LEGEND

Date DR CK JAMES B. LENNOX & ASSOCIATES INC. **ARCHITECTS** LANDSCAPE 3332 CARLING AVE. OTTAWA, ONTARIO K2H 5A8


Tel. (613) 722-5168

PROPOSED 9 STOREY- 34 UNIT APARTMENT BUILDING

211 CLARENCE STREET, OTTAWA ON

TREE CONSERVATION REPORT &

LANDSCAPE PLAN



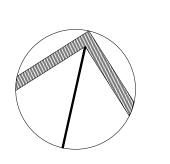
SCALE AS SHOWN TART DATE MARCH 2022

Fax. 1(866) 343-3942

ROJECT NO. XX-XXX

DRAWING NO.

PROJECT NORTH



LOT SIZE ARCH-D