


### HOMESTEA



No.	Issues and Revisions	Date
1.	ISSUED FOR REVIEW	2024-09-10
2.	ISSUED FOR REVIEW	2024-09-19
3.	ISSUED FOR SPC	2025-04-23



This design and drawing are the property of The Scott Wentworth Landscape Group Ltd. and are not to be copied

The contractor shall check and verify all dimensions and report any discrepancies, error, or omissions to the

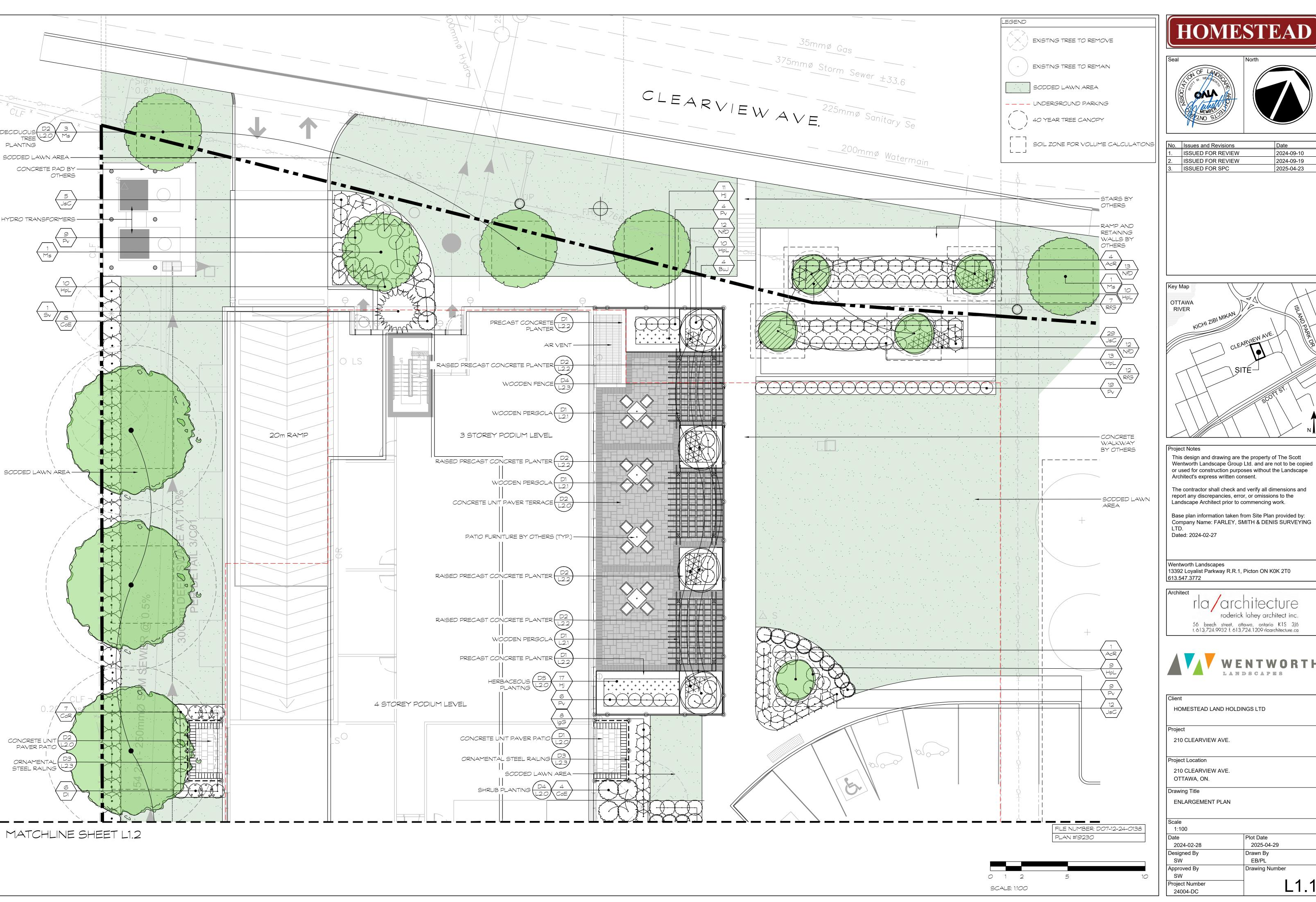
Base plan information taken from Site Plan provided by: Company Name: FARLEY, SMITH & DENIS SURVEYING

13392 Loyalist Parkway R.R.1, Picton ON K0K 2T0

roderick lahey architect inc. 56 beech street, ottawa, ontario K1S 3J6 t. 613.724.9932 f. 613.724.1209 rlaarchitecture.ca



Client	
HOMESTEAD LAND H	HOLDINGS LTD
Project	
210 CLEARVIEW AVE	
Project Location	
210 CLEARVIEW AVE	
OTTAWA, ON.	
Drawing Title	
SITE PLAN	
Scale	
1:250	
Date	Plot Date
2024-02-28	2025-04-29
Designed By	Drawn By
SW	EB/PL
Approved By	Drawing Number
SW	
Project Number	L1.0
24004-DC	∟1.0







No.	Issues and Revisions	Date
1.	ISSUED FOR REVIEW	2024-09-10
2.	ISSUED FOR REVIEW	2024-09-19
3.	ISSUED FOR SPC	2025-04-23
i		

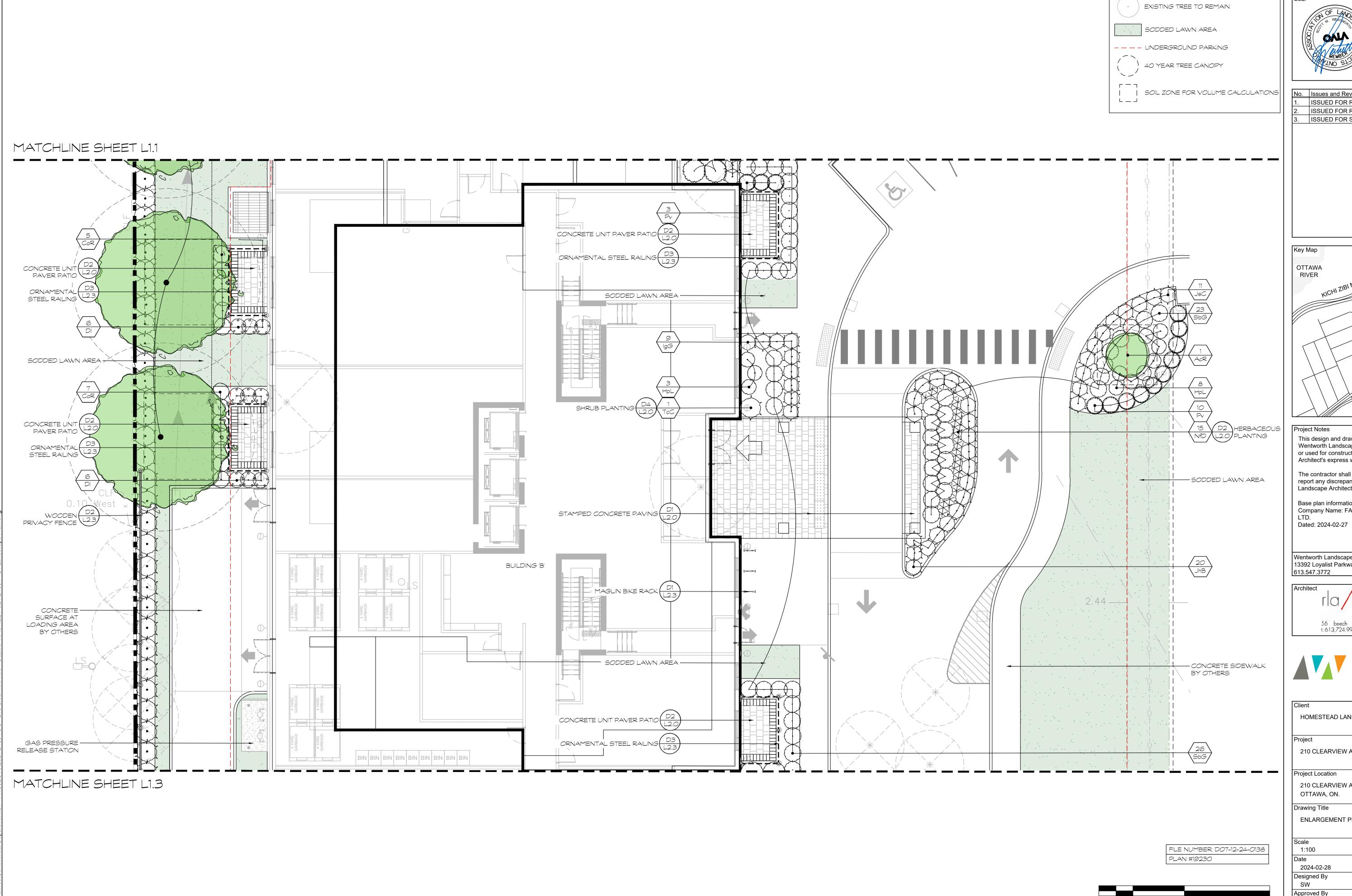


This design and drawing are the property of The Scott Wentworth Landscape Group Ltd. and are not to be copied


13392 Loyalist Parkway R.R.1, Picton ON K0K 2T0



Client	
HOMESTEAD LAND H	HOLDINGS LTD
Project	
210 CLEARVIEW AVE	
Project Location	
210 CLEARVIEW AVE	
OTTAWA, ON.	
Drawing Title	
ENLARGEMENT PLA	N
Scale	
1:100	
Date	Plot Date
2024-02-28	2025-04-29
Designed By	Drawn By
SW	EB/PL
Approved By	Drawing Number
SW	
Project Number	□ I1
24004-DC	_   <b></b>   .



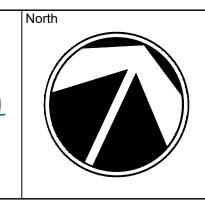




LEGEND

SCALE: 1:100

EXISTING TREE TO REMOVE



No.	Issues and Revisions	Date
1.	ISSUED FOR REVIEW	2024-09-10
2.	ISSUED FOR REVIEW	2024-09-19
3.	ISSUED FOR SPC	2025-04-23



This design and drawing are the property of The Scott Wentworth Landscape Group Ltd. and are not to be copied or used for construction purposes without the Landscape Architect's express written consent.

The contractor shall check and verify all dimensions and report any discrepancies, error, or omissions to the Landscape Architect prior to commencing work.

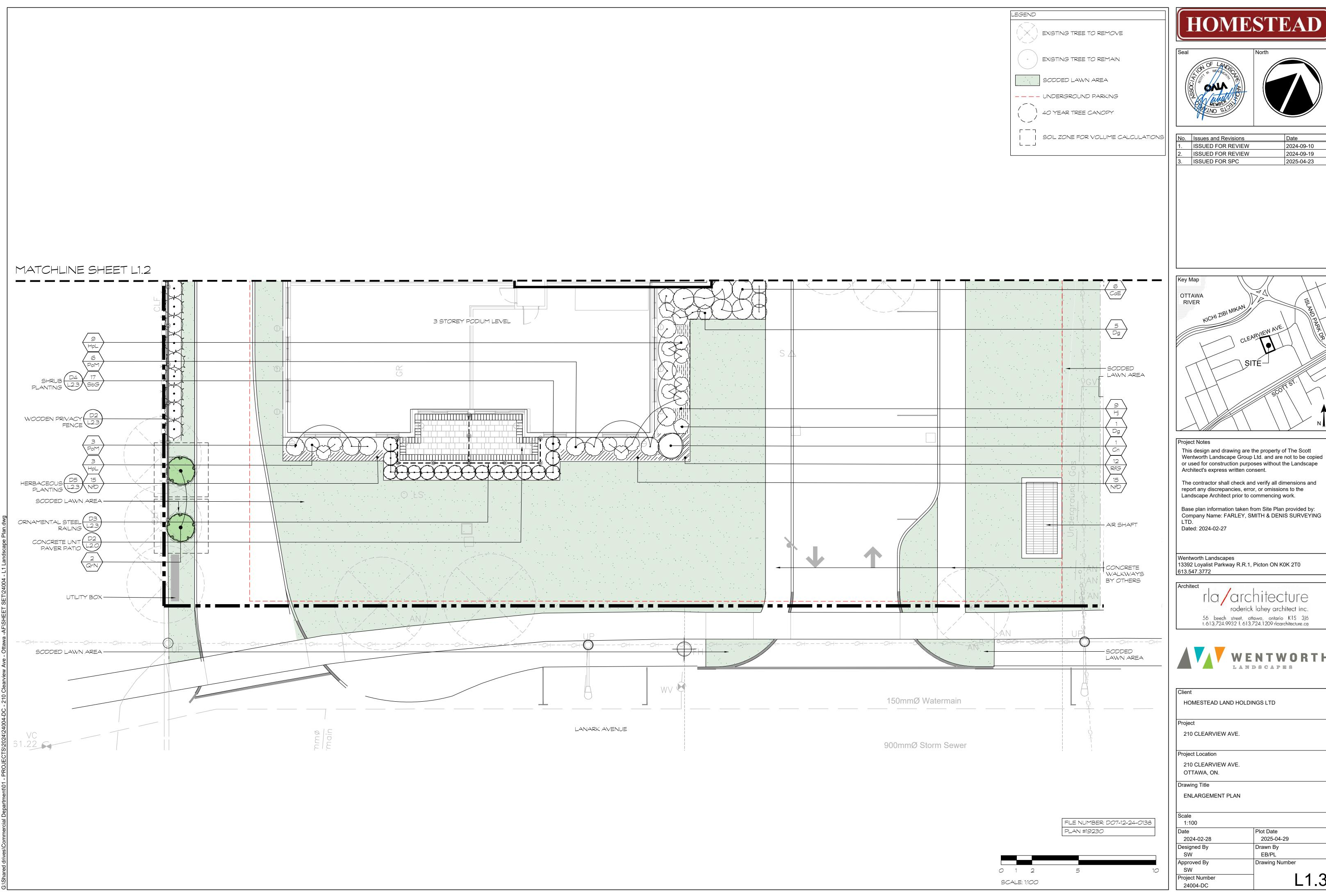
Base plan information taken from Site Plan provided by: Company Name: FARLEY, SMITH & DENIS SURVEYING

Wentworth Landscapes 13392 Loyalist Parkway R.R.1, Picton ON K0K 2T0

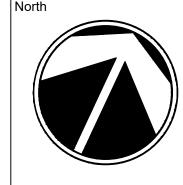
roderick lahey architect inc. 56 beech street, ottawa, ontario K1S 3J6 t. 613.724.9932 f. 613.724.1209 rlaarchitecture.ca



Client	
HOMESTEAD LAND I	HOLDINGS LTD
Project	
210 CLEARVIEW AVE	Ξ.
Project Location	_
210 CLEARVIEW AVE	Ξ.
OTTAWA, ON.	
Drawing Title	
ENLARGEMENT PLA	N
Scale	
1:100	
Date	Plot Date
2024-02-28	2025-04-29
Designed By	Drawn By
SW	EB/PL
Approved By	Drawing Number
SW	
Project Number	1 1
24004-DC	





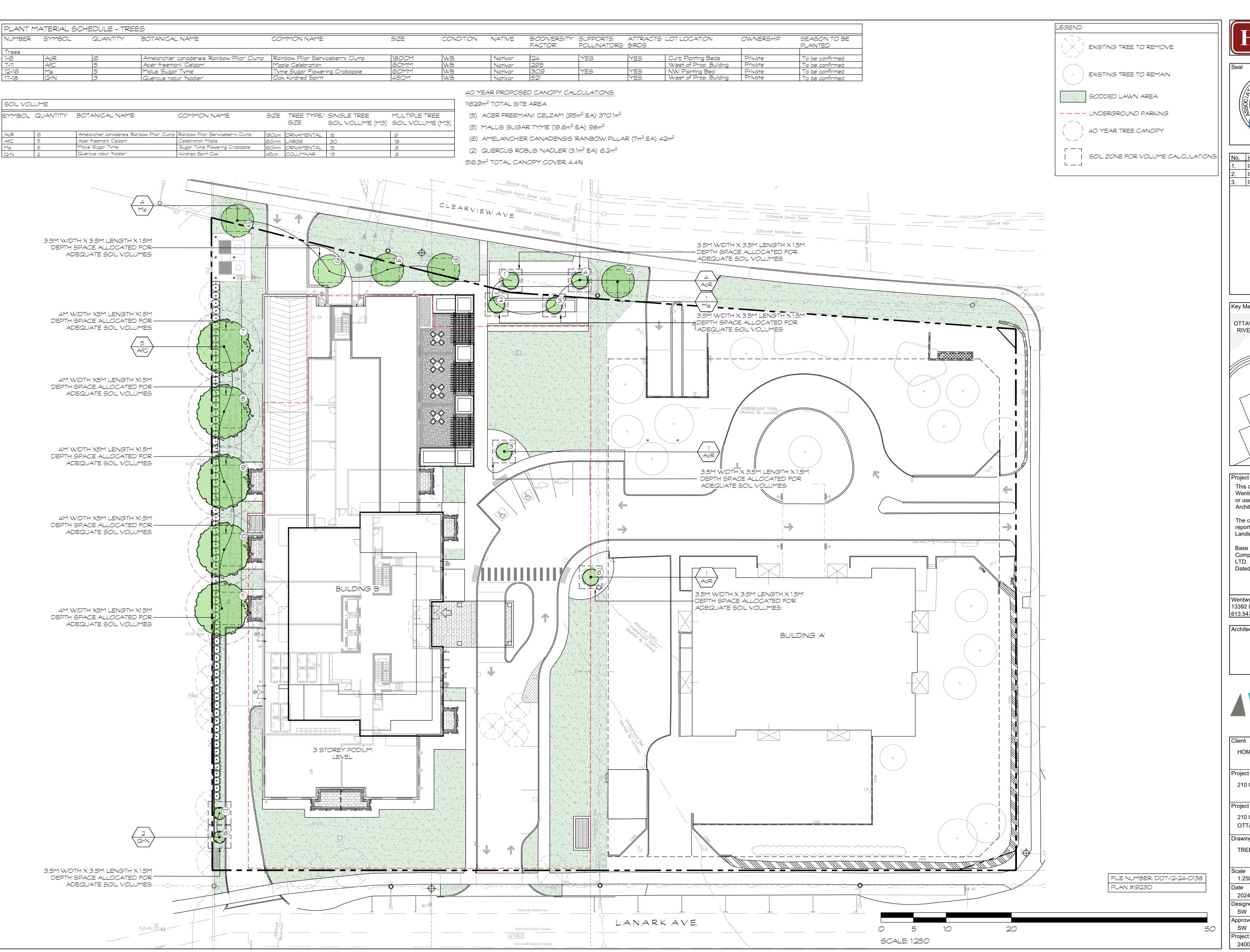


No.	Issues and Revisions	Date
1.	ISSUED FOR REVIEW	2024-09-10
2.	ISSUED FOR REVIEW	2024-09-19
3.	ISSUED FOR SPC	2025-04-23



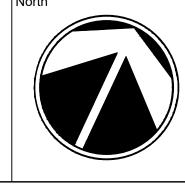


Client	
HOMESTEAD LAND H	HOLDINGS LTD
Project	
-	_
210 CLEARVIEW AVE	<u>.</u>
Project Location	
210 CLEARVIEW AVE	Ξ.
OTTAWA, ON.	
Drawing Title	
ENLARGEMENT PLA	N
Scale	
1:100	
Date	Plot Date
2024-02-28	2025-04-29
Designed By	Drawn By
SW	EB/PL
Approved By	Drawing Number
SW	
Project Number	
24004-DC	<b></b>

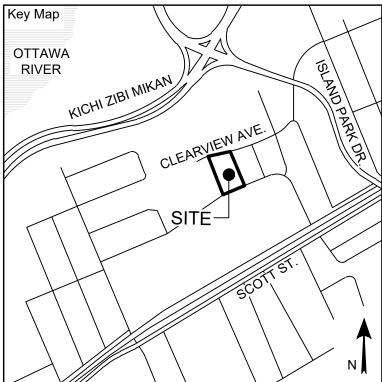








No.	Issues and Revisions	Date
1.	ISSUED FOR REVIEW	2024-09-10
2.	ISSUED FOR REVIEW	2024-09-19
3.	ISSUED FOR SPC	2025-04-23



This design and drawing are the property of The Scott Wentworth Landscape Group Ltd. and are not to be copied Architect's express written consent.

The contractor shall check and verify all dimensions and report any discrepancies, error, or omissions to the Landscape Architect prior to commencing work.

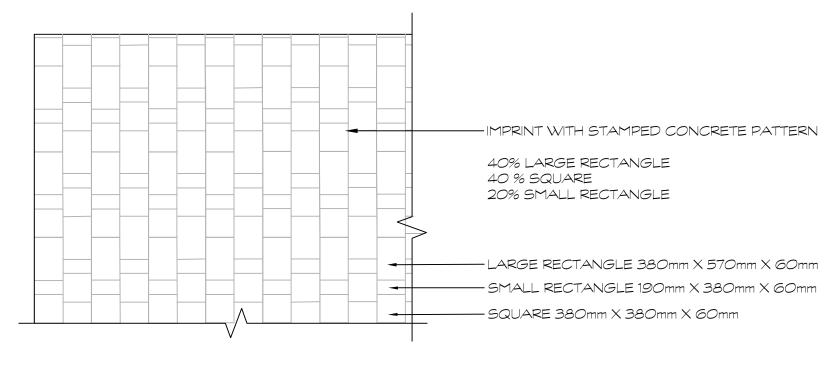
Base plan information taken from Site Plan provided by: Company Name: FARLEY, SMITH & DENIS SURVEYING Dated: 2024-02-27

Wentworth Landscapes 13392 Loyalist Parkway R.R.1, Picton ON K0K 2T0 613.547.3772

> roderick lahey architect inc. 56 beech street, ottawa, ontario K1S 3J6 t. 613.724.9932 f. 613.724.1209 rlaarchitecture.ca



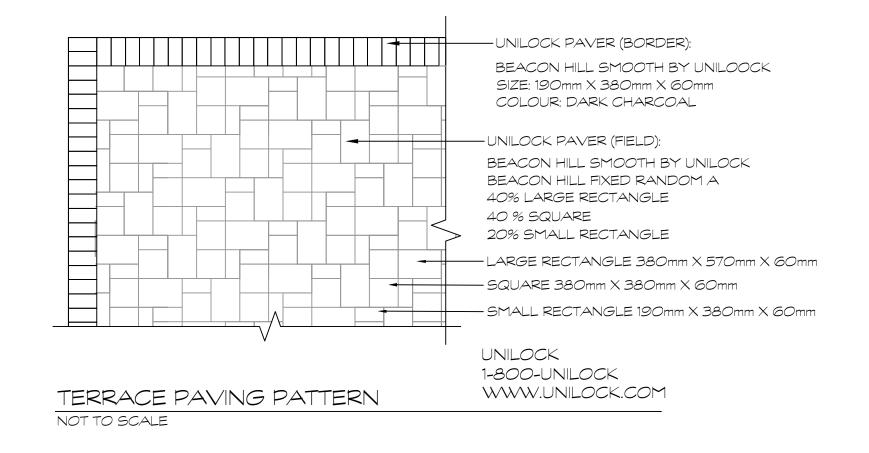
Client	
HOMESTEAD LAND	HOLDINGS LTD
Project	
210 CLEARVIEW AVE	≣.
D : (1 / f)	
Project Location	
210 CLEARVIEW AVE	Ξ.
OTTAWA, ON.	
Drawing Title	
TREE PLANTING PLA	AN
Scale	
1:250	
Date	Plot Date
2024-02-28	2025-04-29
Designed By	Drawn By
SW	EB/PL
Approved By	Drawing Number
SW	
Project Number	
24004-DC	LI.*



ENTRANCE PAVING PATTERN NOT TO SCALE

- ALUMINUM EDGE RESTRAINT FILL JOINTS WITH POLYMERIC JOINTING SAND, COLOUR TO BE DETERMINED CONCRETE UNIT PAVERS LIMESTONE SCREENING SETTING S GRANULAR 'A' BASE, COMPACTED TO 98% S.P.D. -EXISTING SUB-BASE COMPACTED TO 95% S.P.D. OR PARKING GARAGE ROOF DECK

-UNILOCK PAVER (BORDER): BEACON HILL SMOOTH BY UNILOOCK SIZE: 190mm X 380mm X 60mm COLOUR: DARK CHARCOAL - UNILOCK PAVER (FIELD): BEACON HILL SMOOTH BY UNILOCK RANDOM BUNDLE 40% LARGE RECTANGLE 40 % SQUARE 20% SMALL RECTANGLE - LARGE RECTANGLE 380mm X 570mm X 60mm — SMALL RECTANGLE 190mm X 380mm X 60mm SQUARE 380mm X 380mm X 60mm 1-800-UNILOCK PATIO PAVING PATTERN WWW.UNILOCK.COM



# CONCRETE UNIT PAVERS



GUYING - PLAN VIEW

PRUNE AT TIME OF PLANTING TO

INTERFERING BRANCHES. DO NOT

PLANTING DEPTH: IN HEAVY CLAY

OR POOR DRAINED SOIL ALL

SO THAT THE ROOT COLLAR IS

POSITIONED 75-100MM HIGHER

HIGHER THAN SURROUNDING

CUT AND REMOVE ALL WIRE,

AROUND THE TRUNK AND TOP

THIRD OF THE ROOT BALL

CONSTRUCT 75MM TOPSOIL

EDGE OF THE ROOTBALL

SAUCER 150MM BEYOND THE

CAREFULLY REMOVE ALL DEAD,

BROKEN, DAMAGED, AND

PAINT WOUNDS

WATERING ENSURE TREES ARE THOROUGHLY WATERED AT TIME OF PLANTING. CONTINUE WATERING AS REQUIRED TO PROVIDE ADEQUATE MOISTURE FOR THE DURATION OF THE SPECIFIED MAINTENANCE DURING ESTABLISHMENT PERIOD.

WHERE TREES LOCATED OFF ----PARKING GARAGE ON PREVAILING WINDS SIDE ONLY: SUPPORT TREE WITH 2500MM T-BARS, PAINTED GREEN OR BLACK, AND DRIVEN SECURELY 500MM MIN. INTO UNDISTURBED GROUND. SECURE TRUNK ABOVE FIRST SET OF BRANCHES USING BIO-DEGRADABLE FABRIC STRAP WITH GROMMETS AT ENDS FOR SECURING WITH 12 GALV. WIRE. WRAP TRUNK WITH PERFORATED -

PIPE, 600MM LONG OR APPROVED ROOT BALL SET ON FIRMLY -PACKED SOIL TO PREVENT SETTLING

PREMIUM SHREDDED PINE BARK ——— MULCH INSTALLED WITHIN SAUCER TO 75MM COMPACTED DEPTH. KEEP MULCH 100MM AWAY FROM BASE OF TRUNK. FINISHED GRADE ---

SPECIFIED PLANTING MIXTURE. GENTLY PACK WITH WATER TO SETTLE SOIL AROUND ROOT BALL

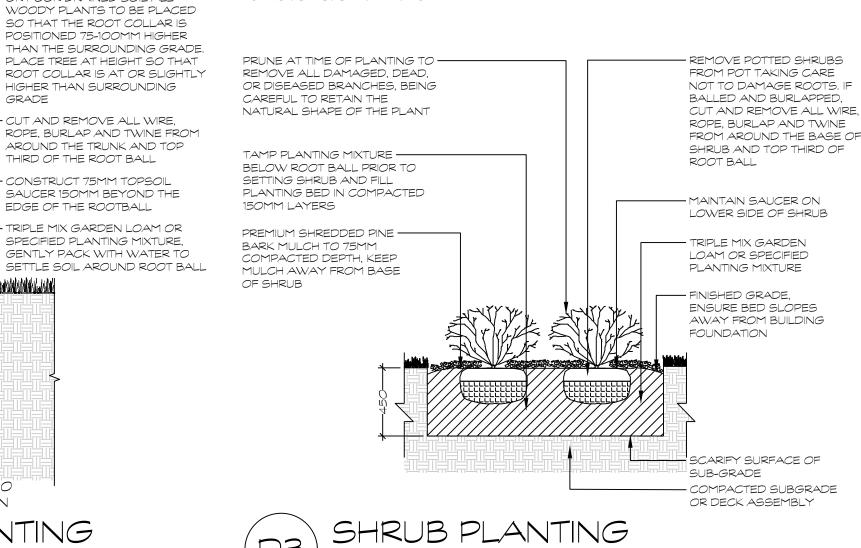


-SHRUBS AS DETAILED REPRESENTS BOTH CONIFEROUS AND DECIDUOUS SPECIES -PLACE MULCH TO EVEN HORIZONTAL GRADE -SHRUBS PLANTED IN GROUPS SHALL BE SET IN CONTINUOUS PLANTING BEDS, REFER TO LANDSCAPE LAYOUT PLANS -SHRUB BEDS TO BE BACKFILLED WITH TRIPLE MIX GARDEN LOAM PLANTING MIXTURE, OR AS SPECIFIED

TO A COMPACTED DEPTH OF 450MM -FIRMLY COMPACTED BACKFILLED PLANTING MIXTURE TO ELIMINATE AIR POCKETS AND PREVENT

PLANT MATERIAL QUALITY STANDARDS
ALL PLANT MATERIAL TO CONFORM TO THE LEVELS OF STANDARDS ESTABLISHED BY THE CANADIAN STANDARDS FOR NURSERY STOCK, NINTH EDITION, PUBLISHED BY THE CANADIAN NURSERY LANDSCAPE ASSOCIATION.

ENSURE SHRUBS ARE THOROUGHLY WATERED AT TIME OF PLANTING. CONTINUE WATERING AS REQUIRED TO PROVIDE ADEQUATE MOISTURE FOR THE DURATION OF THE SPECIFIED MAINTENANCE DURING ESTABLISHMENT PERIOD.

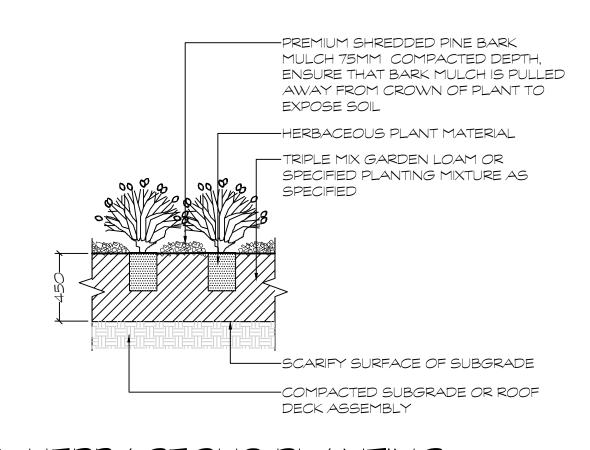


-PLACE MULCH TO EVEN HORIZONTAL GRADE. -FIRMLY COMPACTED BACKFILLED TRIPLE MIX GARDEN LOAN OR SPECIFIED PLANTING MIXTURE TO ELIMINATE AIR POCKETS AND PREVENT SETTLEMENT.


PLANT MATERIAL QUALITY STANDARDS
ALL PLANT MATERIAL TO CONFORM TO THE LEVELS OF STANDARDS ESTABLISHED BY THE CANADIAN STANDARDS FOR NURSERY STOCK, EIGHTH EDITION, PUBLISHED BY THE

CANADIAN NURSERY LANDSCAPE ASSOCIATION.

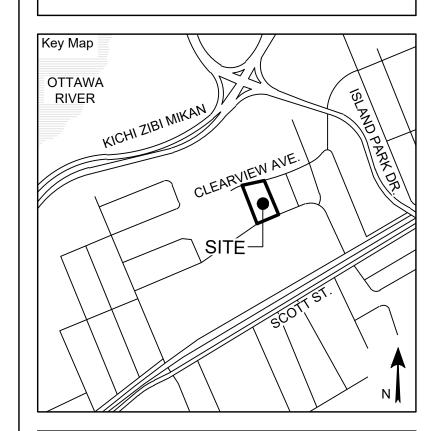
ENSURE HERBACEOUS PLANTS ARE THOROUGHLY WATERED AT TIME OF PLANTING. CONTINUE WATERING AS REQUIRED TO PROVIDE ADEQUATE MOISTURE FOR THE DURATION OF THE SPECIFIED MAINTENANCE DURING ESTABLISHMENT PERIOD.



FILE NUMBER: D07-12-24-0138 PLAN #19230



No.	Issues and Revisions	Date
1.	ISSUED FOR REVIEW	2024-09-10
2.	ISSUED FOR REVIEW	2024-09-19
3.	ISSUED FOR SPC	2025-04-23



This design and drawing are the property of The Scott Wentworth Landscape Group Ltd. and are not to be copied or used for construction purposes without the Landscape Architect's express written consent.

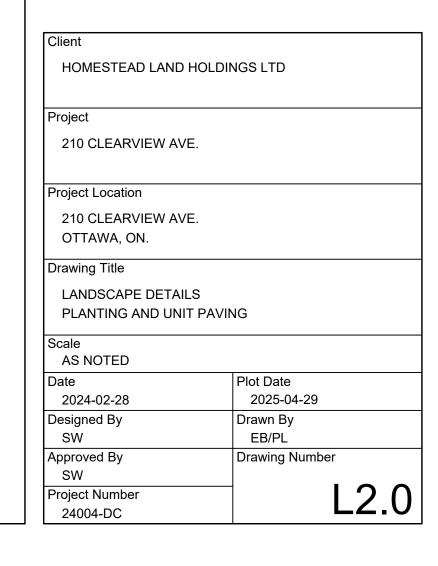
The contractor shall check and verify all dimensions and report any discrepancies, error, or omissions to the Landscape Architect prior to commencing work.

Base plan information taken from Site Plan provided by: Company Name: FARLEY, SMITH & DENIS SURVEYING Dated: 2024-02-27

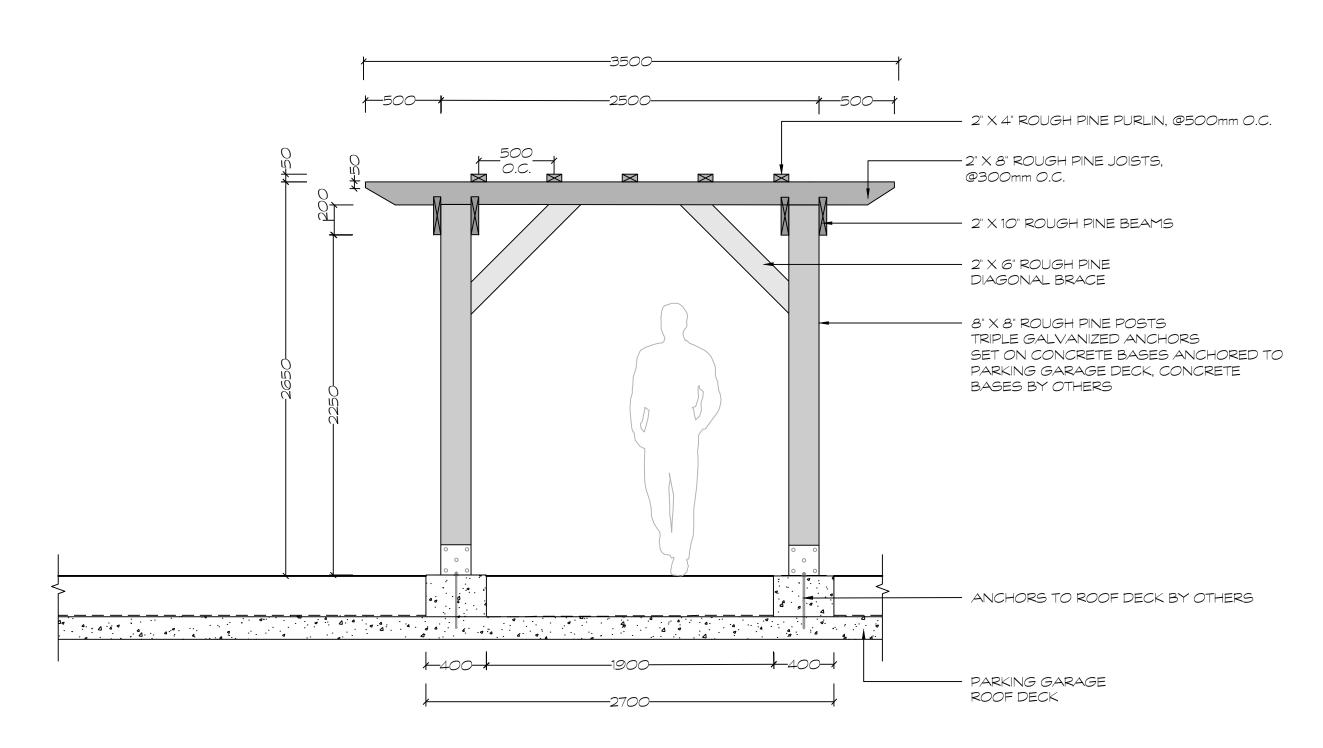
| Wentworth Landscapes 13392 Loyalist Parkway R.R.1, Picton ON K0K 2T0 613.547.3772

Architect roderick lahey architect inc. 56 beech street, attawa, ontario K1S 3J6 1. 613.724.9932 f. 613.724.1209 rlaarchitecture.ca

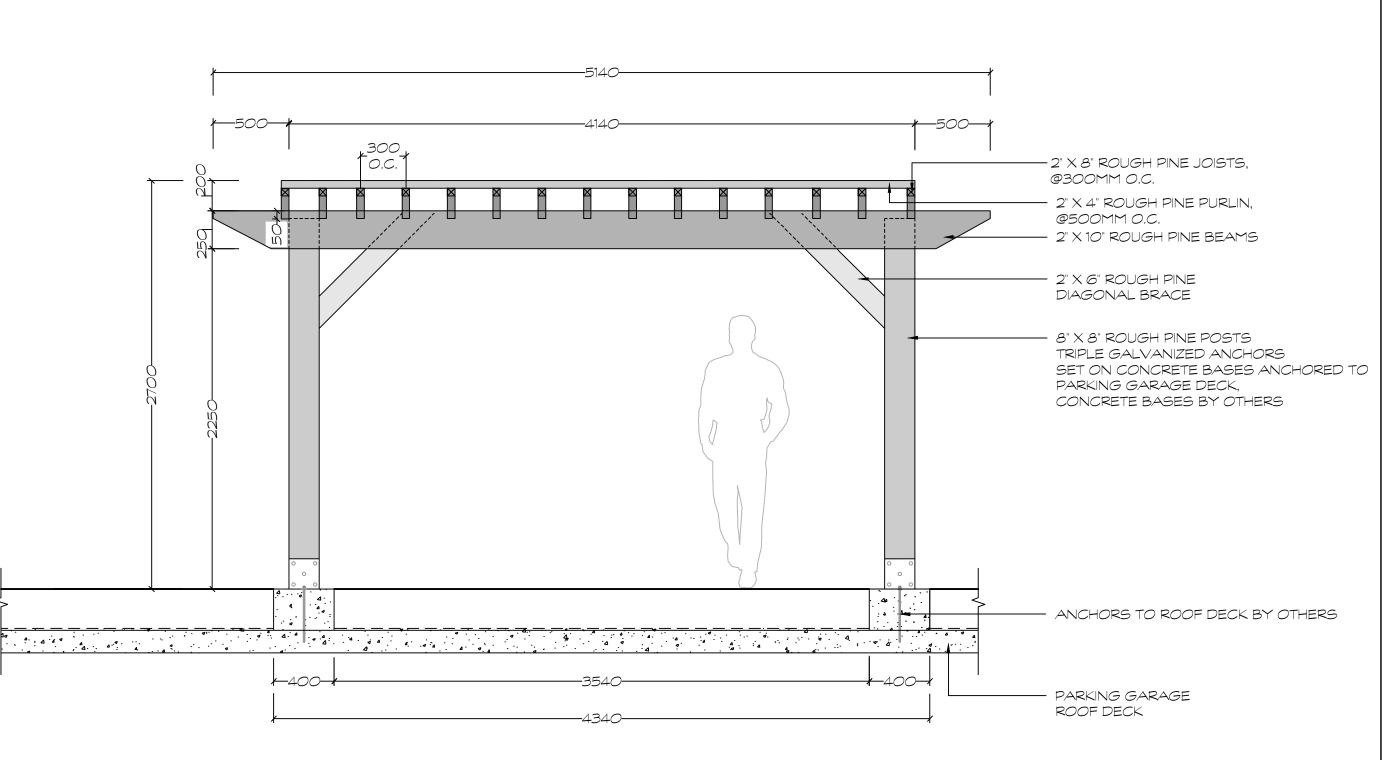




### (D1) WOODEN PERGOLA - PLAN VIEW








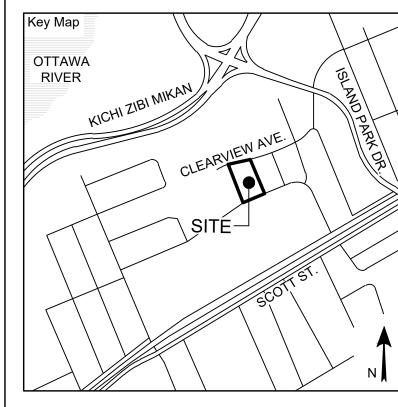
(D3) WOODEN PERGOLA - SIDE ELEVATION

FILE NUMBER: D07-12-24-0138
PLAN #19230





No.	Issues and Revisions	Date
1.	ISSUED FOR REVIEW	2024-09-10
2.	ISSUED FOR REVIEW	2024-09-19
3.	ISSUED FOR SPC	2025-04-23



Project Not

This design and drawing are the property of The Scott Wentworth Landscape Group Ltd. and are not to be copied or used for construction purposes without the Landscape Architect's express written consent.

The contractor shall check and verify all dimensions and report any discrepancies, error, or omissions to the Landscape Architect prior to commencing work.

Base plan information taken from Site Plan provided by: Company Name: FARLEY, SMITH & DENIS SURVEYING LTD. Dated: 2024-02-27

Wentworth Landscapes 13392 Loyalist Parkway R.R.1, Picton ON K0K 2T0 613.547.3772

Architect

rachitecture
roderick lahey architect inc.
56 beech street, attawa, ontario K1S 3J6
1.613.724.9932 f.613.724.1209 rlaarchitecture.ca



Client	
HOMESTEAD LAND HO	LDINGS LTD
Project	
210 CLEARVIEW AVE.	
Project Location	
210 CLEARVIEW AVE.	
OTTAWA, ON.	
Drawing Title	
LANDSCAPE DETAILS	
WOODEN PERGOLA	
Scale	
AS NOTED	
Date	Plot Date
2024-02-28	2025-04-29
Designed By	Drawn By
SW	EB/PL
Approved By	Drawing Number
SW	
Project Number	□ L2.1
24004-DC	<b>LZ.</b>


PRECAST CONCRETE PLANTER

1:10

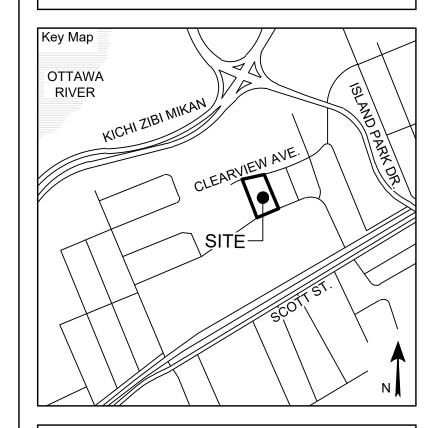
-SHREDDED PINE MULCH, 75mm COMPACTED DEPTH -PLANTING SOIL BLEND AS SPECIFIED -RIGID STYROFOAM SM INSULATION, 50mm THIK. -SIENASTONE SMOOTH 383 COPING/CLOSED END COPING UNITS - SIENASTONE SMOOTH STANDARD 375/CORNER UNIT - GEOTEXTILE FILTER FABRIC. TYPAR 270R - EXPANSION JOINT BEACON HILL 60 SMOOTH PAVERS. REFER TO D1 L2.0 - LIMESTONE SCREENING SETTING GRANULAR 'A' BASE COMPACTED TO 98 SPD -ROOFING ASSEMBLY BY OTHERS -3/8" DIAMETER CLEAR PEASTONE DRAINAGE COURSE

RAISED PRECAST CONCRETE PLANTER





1. ISSUED FOR REVIEW 2024-0 2. ISSUED FOR REVIEW 2024-0	
2. ISSUED FOR REVIEW 2024-0	9-10
	9-19
3. ISSUED FOR SPC 2025-0	4-23



Project Note

Client

This design and drawing are the property of The Scott Wentworth Landscape Group Ltd. and are not to be copied or used for construction purposes without the Landscape Architect's express written consent.

The contractor shall check and verify all dimensions and report any discrepancies, error, or omissions to the Landscape Architect prior to commencing work.

Base plan information taken from Site Plan provided by: Company Name: FARLEY, SMITH & DENIS SURVEYING LTD. Dated: 2024-02-27

Wentworth Landscapes 13392 Loyalist Parkway R.R.1, Picton ON K0K 2T0 613.547.3772

rchitect

rd/architecture

roderick lahey architect inc.

56 beech street, ottawa, ontario K1S 3J6
1.613.724.9932 f.613.724.1209 rlaarchitecture.ca



HOMESTEAD LAND HOLD	INGS LTD
Project	
210 CLEARVIEW AVE.	
Project Location	
210 CLEARVIEW AVE. OTTAWA, ON.	
Drawing Title	
LANDSCAPE DETAILS PRECAST CONCRETE PLA	ANTERS
Scale AS NOTED	
Date	Plot Date
2024-02-28	2025-04-29
Designed By	Drawn By
SW	EB/PL
Approved By	Drawing Number
SW	
Project Number	L2.2
24004-DC	<b></b>

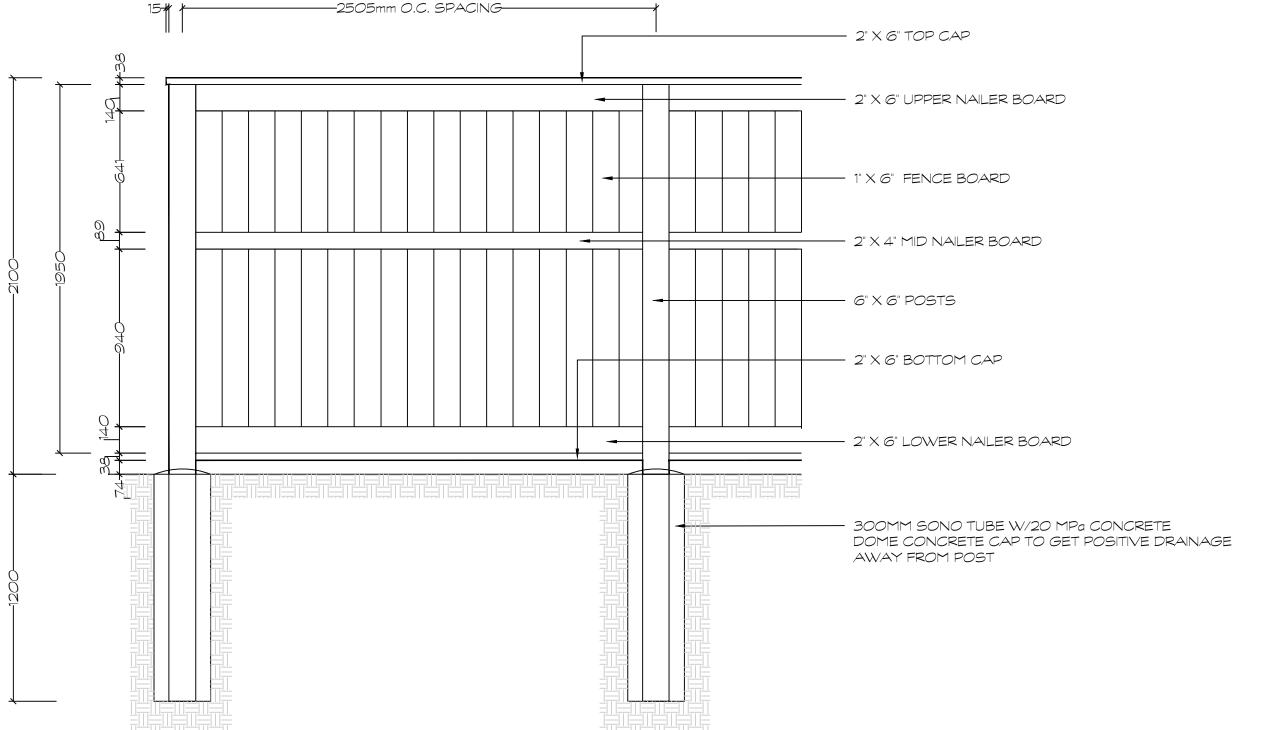
FILE NUMBER: D07-12-24-0138 PLAN #19230

- ALL WOOD TO BE WHITE CEDAR
- ALL FASTENERS TO BE HOT-DIPPED GALVANIZED

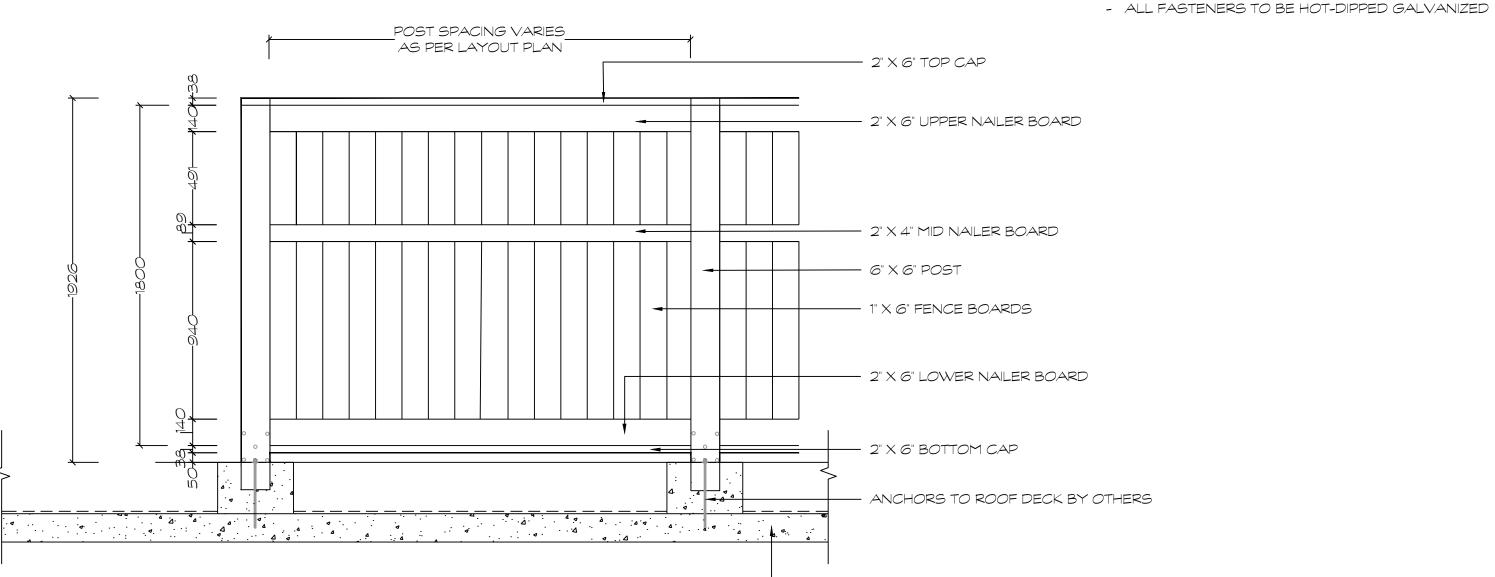
- ALL WOOD TO BE WHITE CEDAR

FILE NUMBER: D07-12-24-0138

PLAN #19230




## WOODEN PRIVACY FENCE

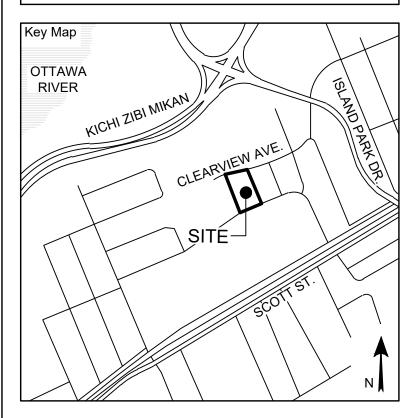


— PARKING GARAGE ROOF DECK





No.	Issues and Revisions	Date
1.	ISSUED FOR REVIEW	2024-09-10
2.	ISSUED FOR REVIEW	2024-09-19
3.	ISSUED FOR SPC	2025-04-23
		1-2-2-2-2



This design and drawing are the property of The Scott Wentworth Landscape Group Ltd. and are not to be copied or used for construction purposes without the Landscape Architect's express written consent.

The contractor shall check and verify all dimensions and report any discrepancies, error, or omissions to the Landscape Architect prior to commencing work.

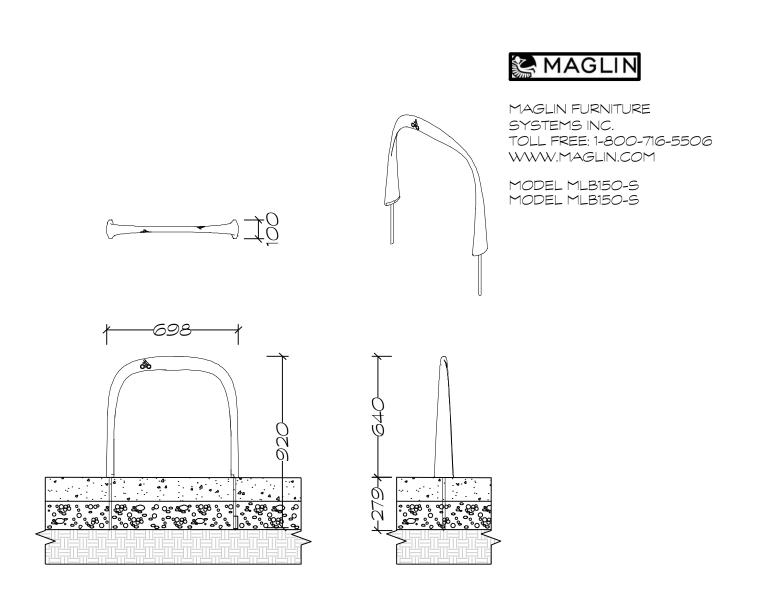
Base plan information taken from Site Plan provided by: Company Name: FARLEY, SMITH & DENIS SURVEYING Dated: 2024-02-27

Wentworth Landscapes 13392 Loyalist Parkway R.R.1, Picton ON K0K 2T0 613.547.3772


Architect 56 beech street, attawa, ontario K1S 3J6 t. 613.724.9932 f. 613.724.1209 rlaarchitecture.ca



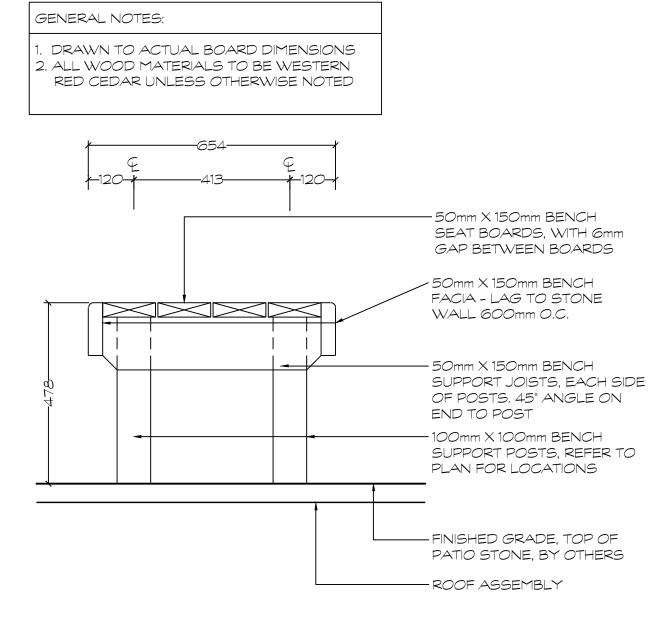
Client	
HOMESTEAD LAND HO	LDINGS LTD
Project	
210 CLEARVIEW AVE.	
210 OLL/WILW /WL.	
Project Location	
210 CLEARVIEW AVE.	
OTTAWA, ON.	
Drawing Title	
LANDSCAPE DETAILS	
SITE FURNISHING	
Scale	
AS NOTED	
Date	Plot Date
2024-02-28	2025-04-29
Designed By	Drawn By
SW	EB/PL
Approved By	Drawing Number
SW	
Project Number	L2.3
24004-DC	



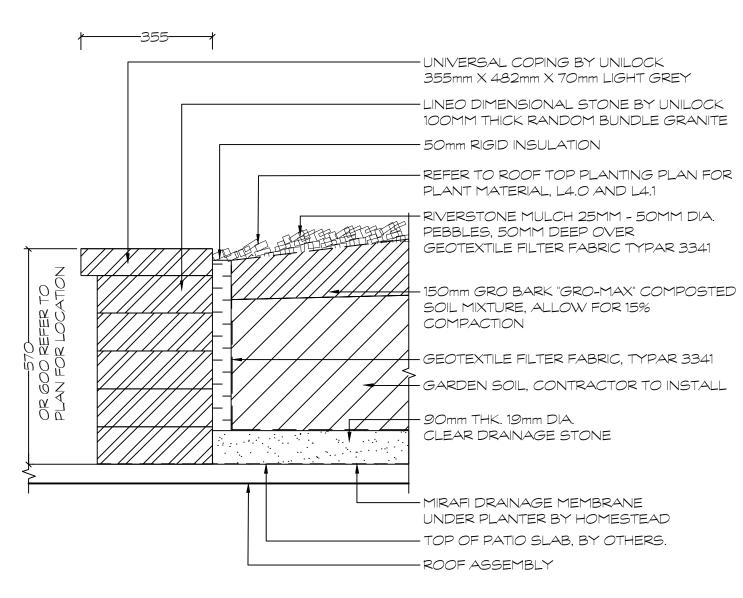
D1 MAGLIN 1600 SERIES BIKE RACK



(D3) ORNAMENTAL STEEL RAILING



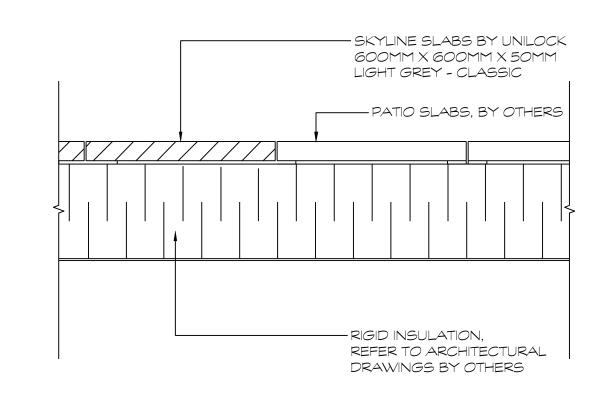




D2 PRECAST PLANTER WALL

NOTE:

CONTRACTOR TO BUILD UP (SLOPE) TYPICAL PATIO STONES AT PERIMETER OF FEATURE TO MATCH HEIGHT OF PATIO SLAB PAVERS.

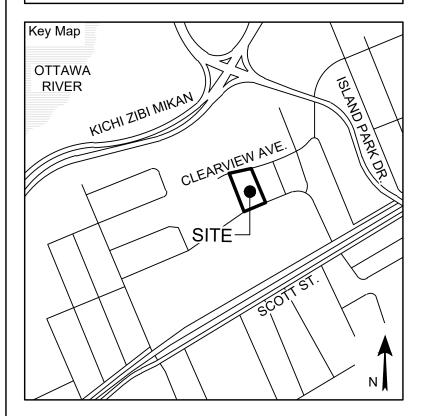


D3 PAVER FEATURE AREAS

HOMESTEAD



No.	Issues and Revisions	Date
1.	ISSUED FOR REVIEW	2024-09-10
2.	ISSUED FOR REVIEW	2024-09-19
3.	ISSUED FOR SPC	2025-04-23



Project Note

This design and drawing are the property of The Scott Wentworth Landscape Group Ltd. and are not to be copied or used for construction purposes without the Landscape Architect's express written consent.

The contractor shall check and verify all dimensions and report any discrepancies, error, or omissions to the Landscape Architect prior to commencing work.

Base plan information taken from Site Plan provided by: Company Name: FARLEY, SMITH & DENIS SURVEYING LTD. Dated: 2024-02-27

Wentworth Landscapes 13392 Loyalist Parkway R.R.1, Picton ON K0K 2T0

613.547.3772

Architect

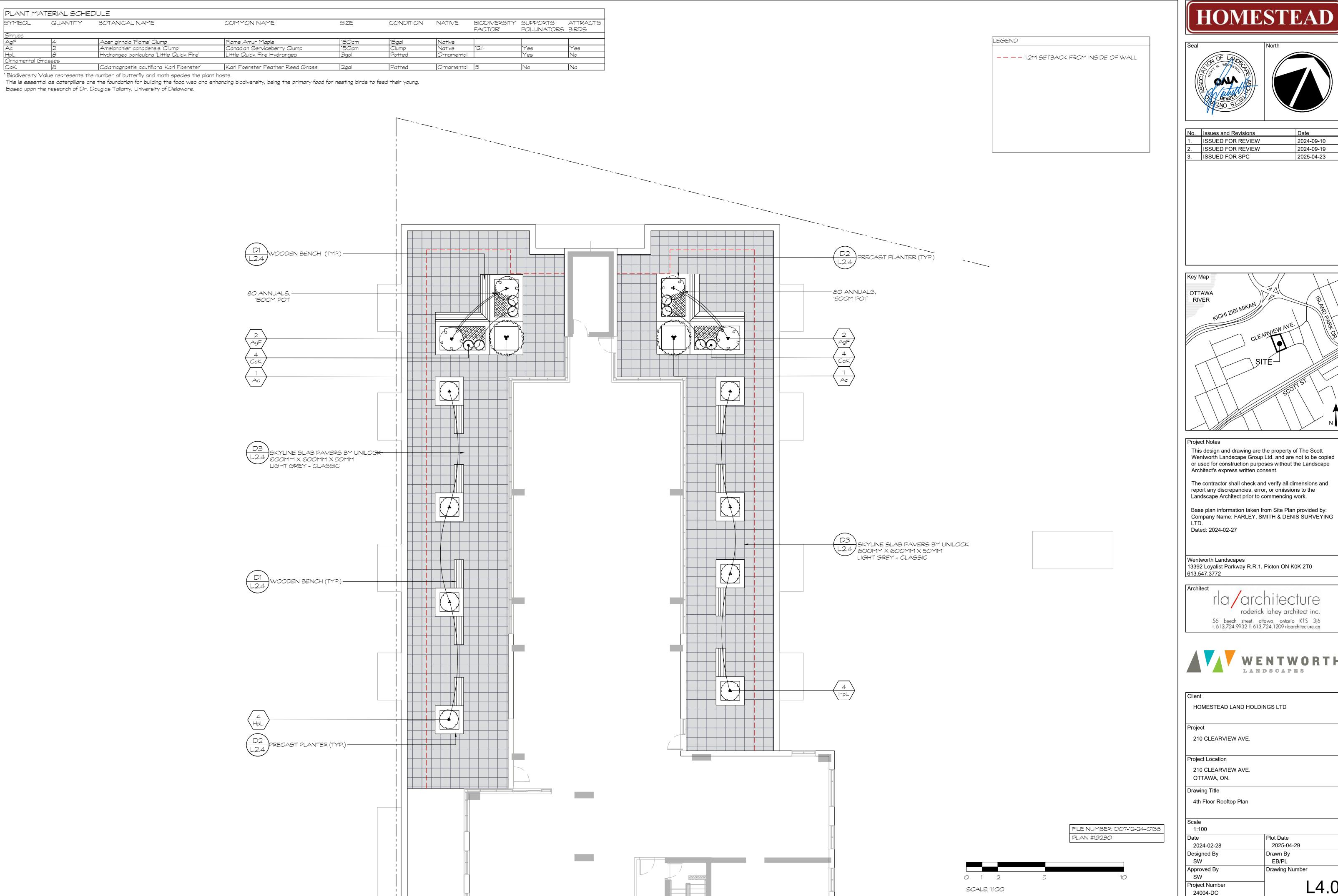
roderick lahey architect inc.

56 beech street, attawa, ontario K1S 3J6
1.613.724.9932 f.613.724.1209 rlaarchitecture.ca

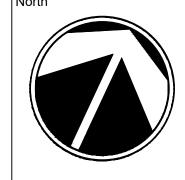


HOMESTEAD LAND HOLDII	NGS LTD
Project	
210 CLEARVIEW AVE.	
Project Location	
210 CLEARVIEW AVE.	
OTTAWA, ON.	
Drawing Title	
ROOFTOP DETAILS	
Scale	
AS NOTED	
Date	Plot Date
2024-02-28	2025-04-29
Designed By	Drawn By
SW	EB/PL
Approved By	Drawing Number
SW	
Project Number	L2.4
24004-DC	LZ.T

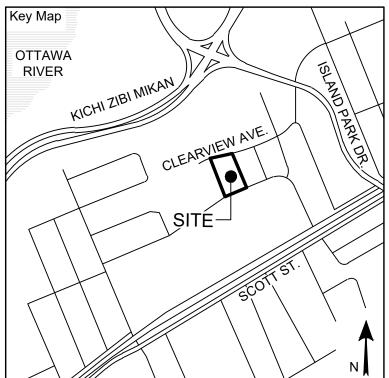
FILE NUMBER: D07-12-24-0138 PLAN #19230







No.	Issues and Revisions	Date
1.	ISSUED FOR REVIEW	2024-09-10
2.	ISSUED FOR REVIEW	2024-09-19
3.	ISSUED FOR SPC	2025-04-23



This design and drawing are the property of The Scott Wentworth Landscape Group Ltd. and are not to be copied

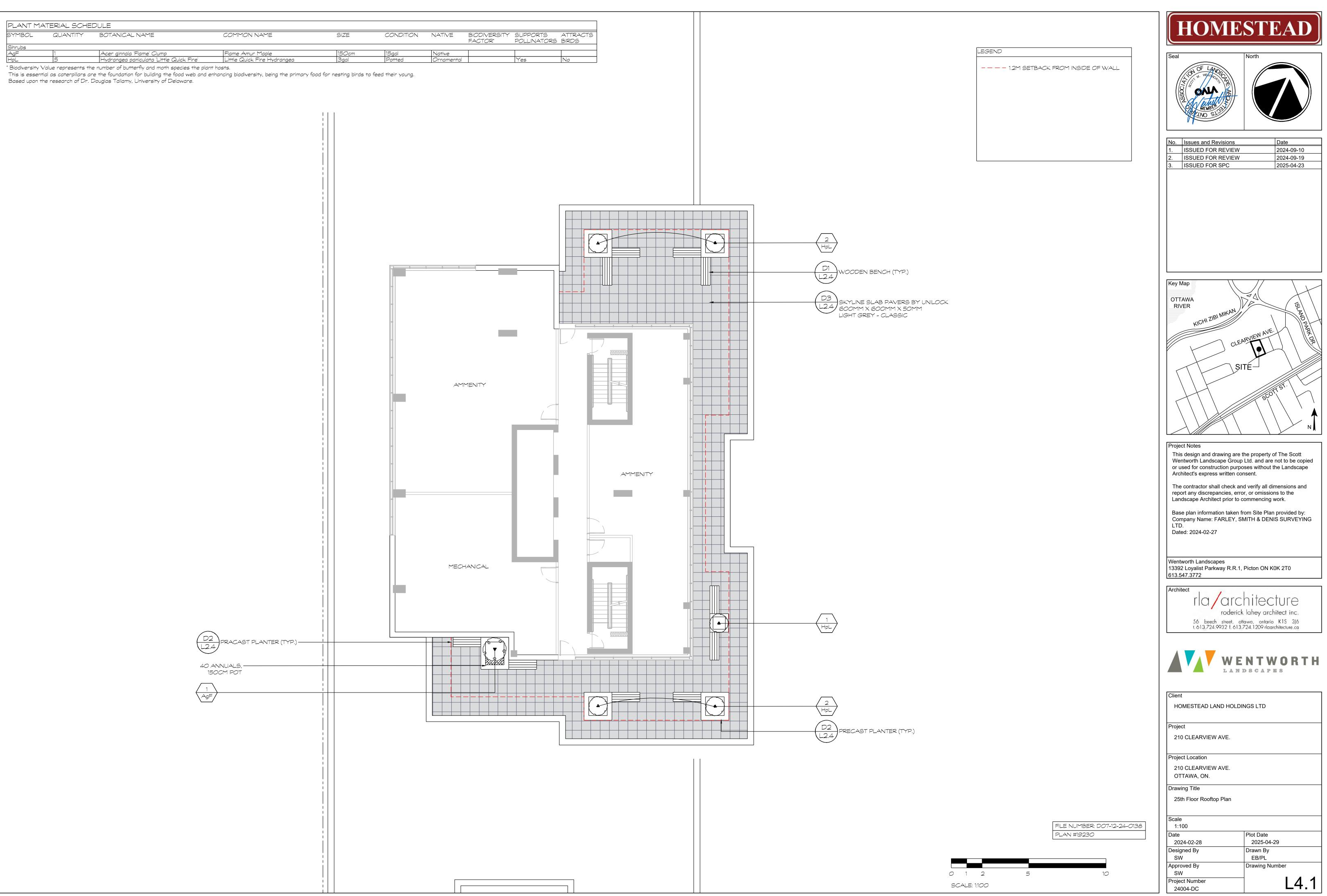
report any discrepancies, error, or omissions to the

13392 Loyalist Parkway R.R.1, Picton ON K0K 2T0






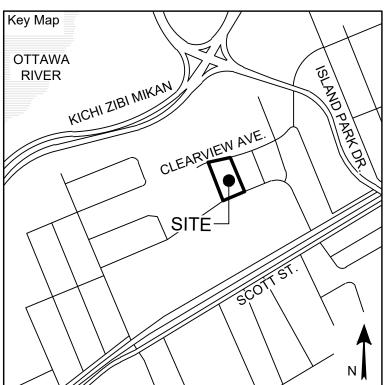
Client	
HOMESTEAD LAND F	HOLDINGS LTD
Project	
210 CLEARVIEW AVE	i.
Project Location	
210 CLEARVIEW AVE OTTAWA, ON.	<u>.</u>
Drawing Title	
4th Floor Rooftop Plan	
Scale	
1:100	
Date	Plot Date
2024-02-28	2025-04-29
Designed By	Drawn By
SW	EB/PL
Approved By	Drawing Number
SW	
Project Number	L4.(
24004-DC	L+.







No.	Issues and Revisions	Date
1.	ISSUED FOR REVIEW	2024-09-10
2.	ISSUED FOR REVIEW	2024-09-19
3.	ISSUED FOR SPC	2025-04-23



Wentworth Landscape Group Ltd. and are not to be copied





Client	
HOMESTEAD LAND H	OLDINGS LTD
Project	
210 CLEARVIEW AVE.	
Project Location	
210 CLEARVIEW AVE. OTTAWA, ON.	
Drawing Title	
25th Floor Rooftop Plar	1
Scale	
1:100	
Date	Plot Date
2024-02-28	2025-04-29
Designed By	Drawn By
SW	EB/PL
Approved By	Drawing Number
SW	
Project Number	L4.
	<b> </b>